

Appendix B includes the following Project

- » Sidewalk Gaps
- » Uncontrolled Crosswalk Locations
- » Bike Intersections
- » Focus Corridors & Intersections
- » 2013 Non-Motorized Transportation Plan Long-Term Opportunities

# **PROJECT LISTS**

# **Project Lists**

## 

### Sidewalk Gaps

The city uses a variety of criteria to identify the highest priority sidewalk gaps the city should work to address first. Ann Arbor has been systematically installing new sidewalks based on the prioritization results from the 2013 Non-Motorized Transportation Plan (an update from the 2007 Non-Motorized Transportation Plan) and should begin prioritizing the remaining gaps along major streets. Where sidewalks cannot be constructed on a reasonable schedule, gaps in sidewalk coverage could be applied to lower priority gaps so that safety is improved in the near term while waiting for permanent upgrades.

#### Near-Term Sidewalk Gaps

Street	Miles	Street	Miles
Huron River Dr (Huron Pkwy to City Limits)	1.07	Devonshire Rd (Arlington Blvd to 450' west	0.45
Plymouth Rd (Maiden Ln to Broadway)	0.07	of Hickory Ln) Miller Rd (N M-14 Ramp to S M-14 Ramp)	0.26
Elmwood St (Packard St to Norwood St)	0.15	Miller Rd (S M-14 Ramp to Kuehnle Ave)	0.05
Platt Rd (Ellsworth Rd to north of Hanselman Dr)	0.27	Brooks St (Sunset St to Robin Rd)	0.05
Ellsworth Rd (approx. 1,000 ft west of Stone School Rd to Stone School Rd)	0.18	Edgewood Dr (Elmwood Ave to Pittsfield Blvd)	0.15
Ellsworth Rd (Mallets Creek to approx. 1,000 ft west of Stone School Rd)	0.11	Dexter Rd (Ironwood Dr to 300' west of Maple Rd)	0.64
Ellsworth Rd (Stone School Rd to Shadowood Dr)	0.32	Fernwood St (Edgwood Dr to Packard St)	0.41
Ellsworth Rd (Ann Arbor Railroad to Mallets	0.21	Page Ave (Jewett Ave to Esch Ave)	0.18
Creek)		Independence Blvd (Victoria Ave to Powell	0.10
Ellsworth Rd (State St to Ann Arbor Railroad)	0.49	Ave) Jones Dr (Broadway St to Plymouth Rd)	0.40
Brede Pl (Hilldale Dr to Barton Dr)	0.04	Sunset Rd (Spring St to Daniel St)	0.11
Hilldale Dr (approx. 150 ft N of Brookside Dr	0.21	Dhu Varren Rd (Pontiac Tr to Nixon Rd)	0.69
to Brede PI) Devonshire Rd (approx 700 ft east of	0.45	Jewett St (S Industrial Hwy to Page Ave)	0.09
Melrose Rd to Arlington Blvd)	0.45	Emerald Ave (Independence Blvd to	0.10
Arlington Blvd (Geddes Ave to Provincial Dr)	0.60	Columbia Ave) Independence Blvd (Victoria Ave to Powell	0.08
Arlington Blvd (Provincial Dr to Washtenaw	0.54	Ave)	0.08
Ave) Traver Rd (John A Woods Dr to Barton Dr)	0.16	Edgewood Dr (Elmwood Ave to Pittsfield Blvd)	0.05
Pontiac Trl (City Limits to Dhu Varren Rd)	0.24	Geddes Rd (Huron Pkwy to Earhart)	0.88
Earhart Rd (US-23 to North end of Boulevard)	0.11		





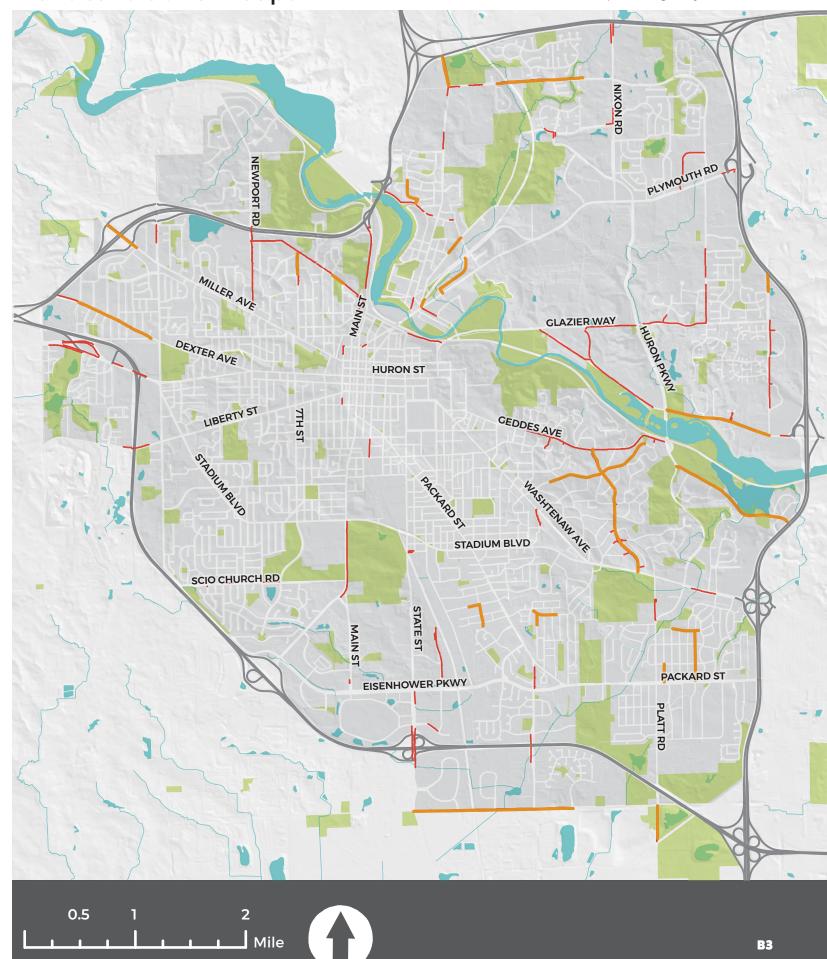


## Sidewalk Gaps Along Major Streets

Street	Miles
lst St	0.17
4th Ave	0.02
5th Ave	0.14
Arlington Blvd	2.11
Barton Dr	0.36
Beakes St	0.02
Bedford Rd	0.05
Boardwalk Dr	0.40
Brockman Blvd	0.14
Brooks St	0.38
Commonwealth Blvd	0.35
Depot St	0.29
Devonshire Rd	0.30
Dexter Ave	1.39
Dhu Varren	1.75
Earhart Rd	0.87
Ellsworth Rd	1.21
Felch St	0.02
Fuller Ct	0.58
Fuller Rd	1.33
Geddes Ave	0.65
Geddes Rd	1.26
Glazier Way	0.53
Green Rd	0.74
Hickory Ln	0.13
High Orchard Rd	0.13
Hill St	0.11
Huron River Dr	0.95
Jackson Ave	1.29

Street	Miles
Kenilworth Dr	0.13
Liberty St	0.17
Maiden Ln	0.13
Maple Rd	0.24
Miller Ave	0.63
N Main St	0.52
Newport Rd	0.64
Nixon Rd	0.24
Overridge Dr	0.11
Pine Brae St	0.06
Platt Rd	0.02
Plymouth Rd	0.08
Pontiac Trail	0.46
S Main St	0.18
Scio Church Rd	0.21
Stadium Blvd	0.49
State St	0.67
Stimson St	0.05
Stone School Rd	0.37
Sunset Rd	1.11
Traver Blvd (and Tuebingen Pkway)	0.19
Victors Way	0.10
Vinewood Blvd	0.16
Washtenaw Ave	0.35
Welverhampton Ln	0.12
Wildt St	0.35

# Critical Sidewalk Gaps



Near-Term Sidewalk Gaps Sidewalk Gaps along Major Streets

## Priority of Locations for New Uncontrolled Crosswalks

#### Uncontrolled Crosswalk Locations

In addition to enhancing existing uncontrolled crosswalks, there are still locations around the city that require new uncontrolled crosswalks to increase convenience and safety for people walking. The Pedestrian Crossing Survey included a map-based activity where respondents could identify places where new crosswalks are needed. Using this input, 26 priority locations for new uncontrolled crosswalks were identified based on the location's distance from an existing crosswalk or signalized intersection and crash history.

#### Intersection

Scio Church Rd & Covington Dr

Scio Church Rd & Winsted Ct

Scio Church Rd & Marra Dr

Washtenaw Ave& Arlington Blvd

Washtenaw Ave between Huron Pkwy & Glenwood Rd

Platt Rd & Norwood St

Packard St between Chesterfield Dr & Nordman Rd

Industrial Hwy at AAATA/ TheRide Office

Delaware Dr & Mershon Dr

Dexter Ave & Center Dr

Maple Rd & Foss St

University Ave & Oakland Ave

Earhart Rd at Concordia University Stadium

Plymouth Rd & Prairie St

Green Rd at United States Postal Service south of Burbank Dr

Main St between Depot St & Huronview Blvd

Jackson Ave & Virginia Ave

Huron St & Arbana Dr

Huron St between 7th St & 3rd St

Nixon Rd at Sandalwood Cir (Enhance)

Granger Ave between White St & Packard St

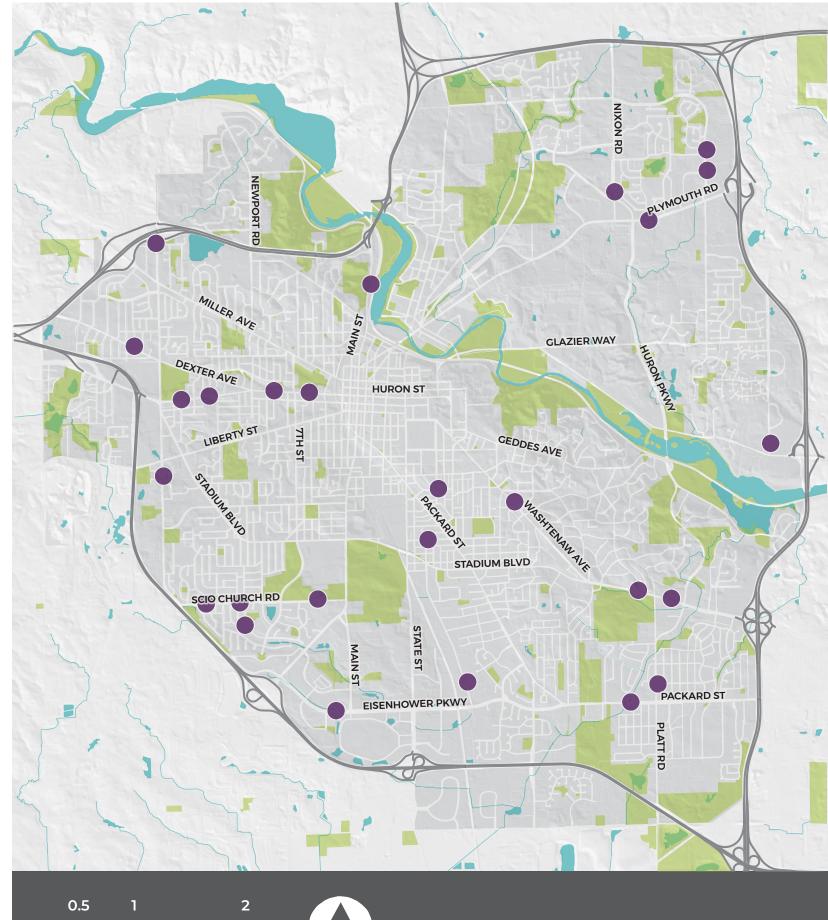
Maple St & Russell St

Jackson Ave & Burwood Ave

Washtenaw Ave & Wayne St

Eisenhower Pkwy at Cranbrook Park Trail

Green Rd & Commonwealth Blvd



New Uncontrolled Crosswalks

#### **Bike Intersections**

The following key bike intersections interventions will have the biggest impact on improving the overall bike network, both in terms of safety and connectivity. Key intersections (11 high priority intersections and 68 secondary priority intersections) along the proposed all ages and abilities bike network were identified.

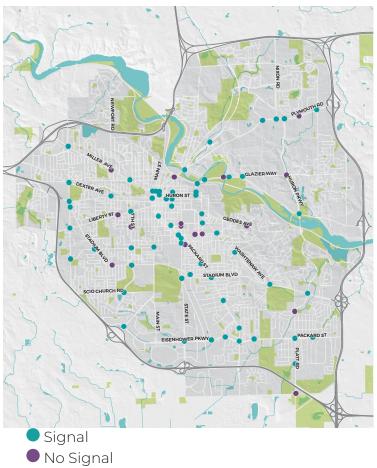
Major, Unsignalized
Major, Signalized
Minor, Signalized
Major, Signalized
Major, Signalized
Major, Signalized
Major, Unsignalized
Major, Signalized

Intersection	Туре
Packard St & Stadium Blvd	Major, Signalized
Stadium Blvd & Industrial Hwy	Major, Signalized
Stadium Blvd & Ardmoor Ave	Major, Unsignalized
Maple Rd & Pauline Blvd	Minor, Signalized
Washtenaw Ave & Devonshire Rd	Major, Signalized
Stadium Blvd & Pauline Blvd	Major, Signalized
Stadium Blvd & 7th St	Major, Signalized
Pauline Blvd & S Main St	Major, Signalized
Packard St & Arch St	Major, Unsignalized
State St & Hoover Ave	Major, Signalized
Packard St & Arbor St	Major, Signalized
Packard St & Hill St	Major, Signalized
E University Ave & Hill St	Major, Unsignalized
Hill St & Forest Ave	Major, Unsignalized
Washtenaw Ave & Hill St	Major, Signalized
Liberty St & Maple Rd	Major, Signalized
Madison St & 7th St	Minor, Unsignalized
Madison St & State St	Major, Unsignalized
Packard St & Division St	Major, Signalized
State St & University Ave	Major, Unsignalized
Packard St & S Main St	Major, Signalized
Liberty St & Crest Ave	Major, Unsignalized
Geddes Ave & Washtenaw Ave	Major, Signalized
Liberty St & 7th St	Major, Signalized
Geddes Rd & Huron Pkwy	Major, Signalized
Stadium Blvd & Maple Rd	Major, Signalized

Intersection	Туре
Maple Rd & Jackson Ave	Major, Signalized
Huron St & Division St	Major, Signalized
Huron St & 5th Ave	Major, Signalized
Huron St & 1st St	Major, Signalized
Huron St & Revena Rd	Major, Signalized
Division St & Ann St	Minor, Unsignalized
Ann St & Main St	Major, Signalized
Ann St & Glen Ave	Major, Signalized
Catherine St & Division St	Minor, Signalized
Catherine St & Glen Ave	Major, Signalized
Catherine St & Miller Ave	Major, Signalized
Miller Ave & Ashley St	Major, Signalized
Maple Ave & Dexter St	Major, Signalized
Fuller St & Fuller Rd	Major, Signalized
Miller Ave & 7th St	Minor, Signalized
Fuller Rd & Medical Center Drive	Major, Signalized
Fuller Rd over Huron River	Major, Unsignalized
Fuller Rd & Cedar Bend Dr	Major, Signalized
Division St & Beakes St/ Broadway St	Minor, Unsignalized
Fuller Rd & Fuller Ct/ Bonisteel Blvd	Major, Signalized
Miller Ave & Newport Rd	Minor, Unsignalized
Broadway St & Pontiac Trail	Major, Signalized
Miller Ave & Maple Rd	Major, Signalized
Plymouth Rd & Barton Dr	Major, Signalized
Plymouth Rd & Traverwood Dr	Major, Signalized
Plymouth Rd & Traverwood Dr	Major, Signalized

Intersection	Туре
Plymouth Rd & Huron Pkwy	Major, Signalized
Plymouth Rd & Georgetown Blvd	Major, Unsignalized
Plymouth Rd & Green Rd	Major, Signalized
Pauline Blvd & 7th St	Minor, Signalized
Packard St & Granger Ave	Major, Signalized
Geddes Ave & Hill St	Minor, Unsignalized
S University Ave & Forest Ave	Minor, Signalized
Liberty St & Division St	Minor, Signalized
Miller Ave & 1st St	Major, Signalized
Glazier Way & Huron Pkwy	Minor, Unsignalized

#### Key Intersections for People Biking



, 👌 🏠 🏌 🔺

**B7** 

## Focus Corridors & Intersections

The focus corridors and intersections referenced in Strategy 1 are listed below:

#### **Tier 1 Focus Corridors**

- 1. Plymouth Road (Murfin Avenue to US-23)
- 2. Miller Avenue (Downtown to M-14)
- Washtenaw Avenue (Huron Street to US-23)
- 4. S Main Street (Huron Street to Eisenhower Parkway)
- 5. S State Street (Huron Street to Ellsworth Road)
- 6. Packard Street (Main Street to Stone School Road)
- 7. Division Street (Liberty Street to Hoover Street)

#### **Tier 2 Focus Corridors**

- 1. Ann St (N Main Street to Observatory Street)
- 2. Catherine Street (N Main Street to UM Medical Center)
- 3. Liberty Street (S Main Street to S State Street)
- 4. Washington Street (S Main Street to Fletcher Street)
- 5. Fuller Street (Bonisteel Boulevard to Depot Street)
- 6. Geddes Avenue (N University Avenue to Huron Parkway)
- 7. Glen Avenue (Huron Street to Fuller Street)
- 8. N University Avenue (S State Street to Geddes Avenue)
- 9. Fifth Avenue (Huron Street to Hill Street)

- 10. S University Avenue (S State Street to Oxford Road)
- Eisenhower Parkway (Main Street to Packard Road)
- 12. Ellsworth Road (S State Street to US-94)
- Huron Street (Main Street to Washtenaw Avenue)
- 14. Stadium Boulevard (S Main Street to Washtenaw Avenue)
- 15. Hill Street (S Main Street to Geddes Avenue)
- 16. Huron Parkway (Tuebingen Parkway to Washtenaw Avenue)
- 17. N Main Street (Huronview Boulevard to Huron Street)
- 18. Maple Road (M-14 to Jackson Avenue)
- Packard Road (Stone School Road to US-23)
- 20. Platt Road (Washtenaw Avenue south to city border)
- 21. Huron Street (Revena Boulevard to Main Street)
- 22. Liberty Street (Wagner Road to S Main Street)
- 23. Stadium Boulevard (Maple Road to S Main Street)

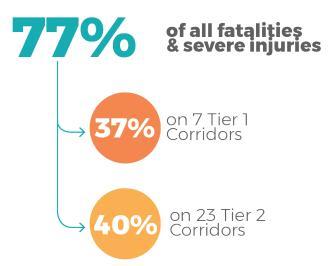
#### Tier 1 Focus Intersections

- 1. Washtenaw Avenue and Platt Street
- 2. Washtenaw Avenue and Devonshire Street
- 3. Washtenaw Avenue and Hill Street
- 4. Washtenaw Avenue and Geddes Avenue
- 5. State Street and Huron Street
- 6. S State Street and N University Avenue
- 7. S State Street and S University Avenue
- 8. Liberty Street and Division Street
- 9. Fuller Road and Glen Avenue
- 10. Ann Street and Glen Avenue
- 11. 1st Street and Huron Street

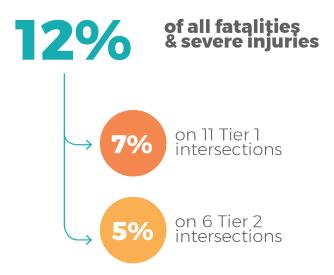
#### **Tier 2 Focus Intersections**

- 1. Packard Street & Platt Road
- 2. Washtenaw Avenue & Stadium Boulevard
- 3. Ellsworth Road & Platt Road
- 4. Division Street & Huron Street
- 5. Forest Avenue & Hill Street
- 6. Main Street & Catherine Street

### **Focus Corridors**



## **Focus Intersections**



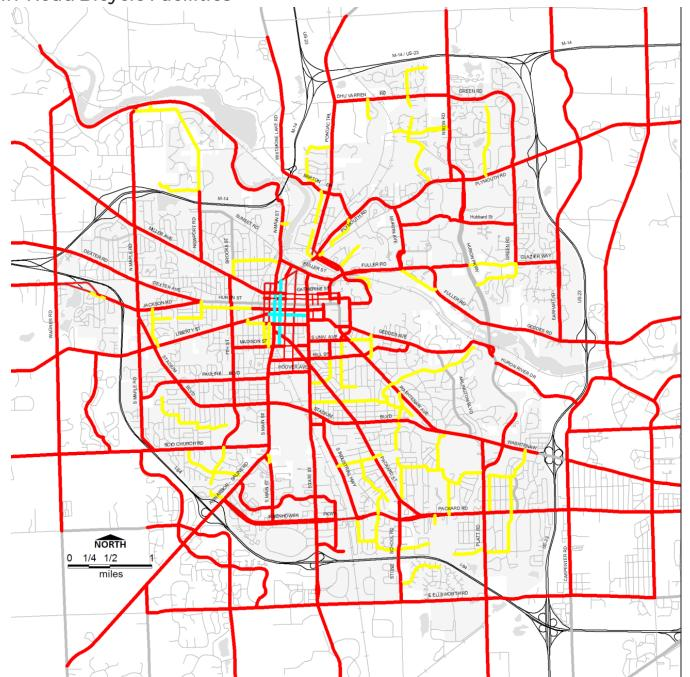




### 2013 Long-Term Opportunities

The following maps present the long-term opportunities identified in the 2013 Non-Motorized Transportation Plan. These are incorporated here for reference and for consideration of future investments.

#### In-Road Bicycle Facilities



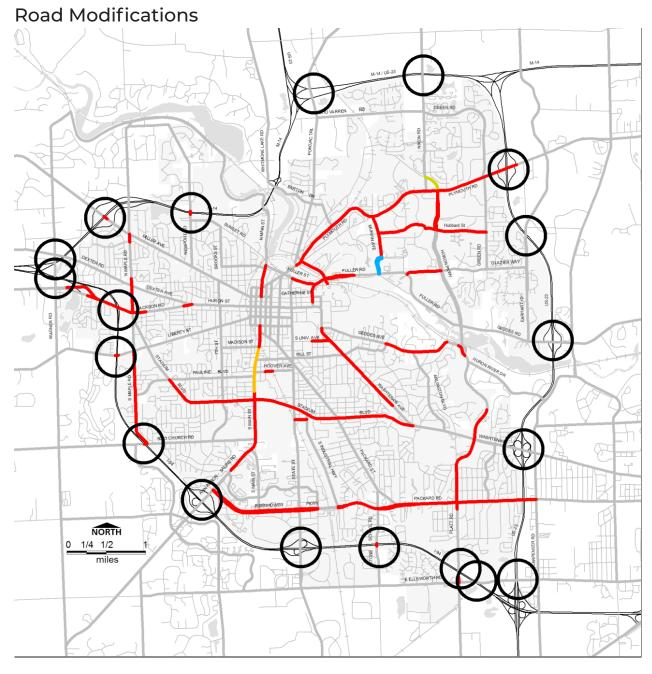
### Legend

Long-term In-Road Bike Facilities

Bike Lane One Side Bike Lanes Bike Route Shared-use Arrow

ANDAN MAAINA LAGELUEN

The Long-term Plan proposes a total of 76 miles of Bike Lanes in the City on the primary road system. This would result in Bike Lanes on 85% of the primary road system.



#### Legend



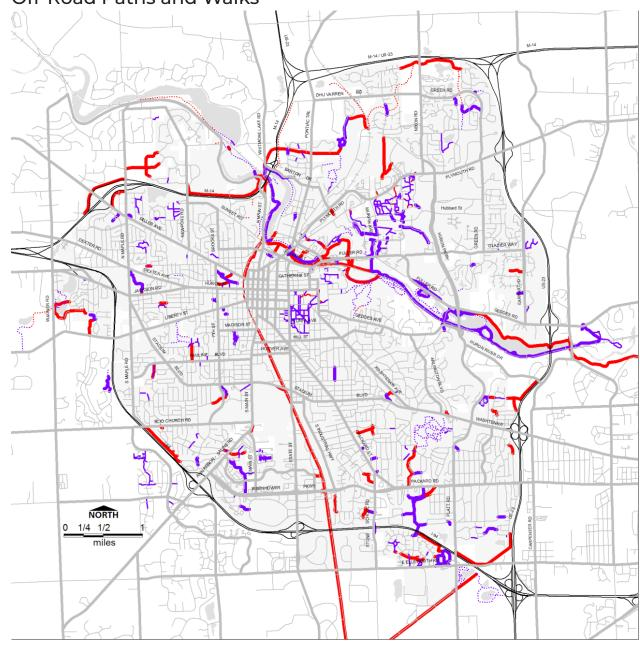
Some of the roads indicated for widening in the Long-term such as Packard Road and parts of Stadium Boulevard are candidates for adding Bicycle Lanes in the Near-term Opportunities through narrowing the lanes if sub-11' motor vehicle lanes are considered acceptable for these roads.







#### Off-Road Paths and Walks



#### Legend

Off-road Paths and Walks:

Existing Foot Trail Existing Shared-use Path Existing Walk

Proposed Foot Trail Proposed Shared-use Path Proposed Walk

#### Legend

Long-term Parking Changes:

Remove Parking on 1 Side

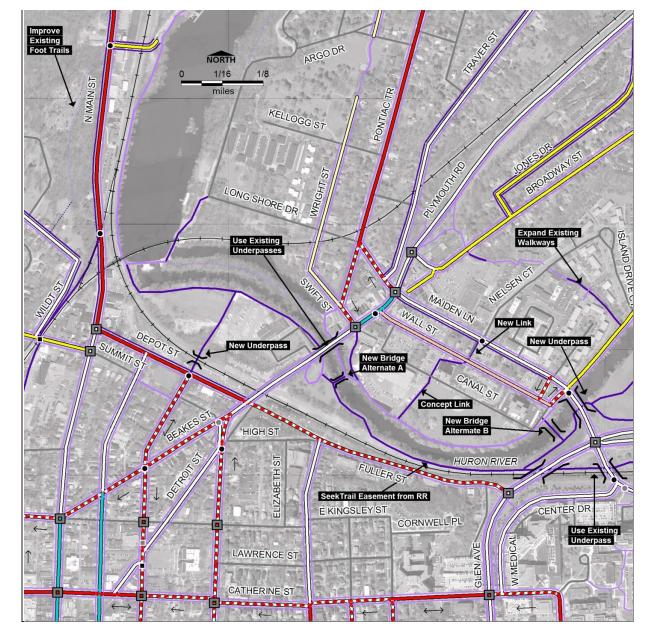
As bicycle use increases downtown it may be desirable to remove some on-street parking to make room for additional bike lanes on key corridors. The routing of some of the paths shown is conceptual and requires further refinement. The surface of the Proposed Shared-use Paths is not defined in this study. Appropriate surfaces include asphalt, concrete, crushed fines and stabilized fines.

The highlighted key Off-Road Pathways are discussed on the following page.






#### West Riverfront Detail



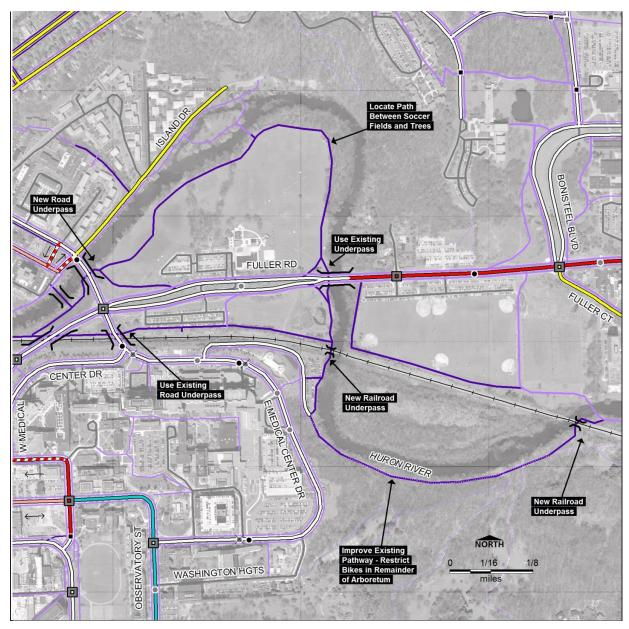
#### Legend:



#### Existing: Proposed:

	Sidewalk / Walkway (< 8' wide)
	Shared-use Path (8 - 10' wide) includes Bridges and Boardwalks
	Foot Trail
Other Features:	
	Local Road
	Freeway
++	Railroad
	No Improvements Near-term

#### **Central Riverfront Detail**



#### Legend: Existing: Proposed: Signalized Crosswalk Major Mid-block Crossing • Minor Mid-block Crossing Remove Crosswalk $\times$ **O** Grade Separated Crossing 0 Bicycle Lanes Bicycle Lane, 1 Side Only Signed Bike Route Shared-use Arrow

#### Existing: Proposed:

	Sidewalk / Walkway (< 8' wide)
	Shared-use Path (8 - 10' wide) includes Bridges and Boardwalks
	Foot Trail
Other Features:	
	Local Road
	Freeway
++	Railroad
	No Improvements Near-term











Endnotes