



Resurfacing Objectives

Return pavement to a good or very good condition

 Enhance functionality and safety for motorized and active transportation users

Stone School Rd. Resurfacing



Non-Structural Resurfacing for Pavement Preservation

Resurfacing Core Elements

- Identified utilizing Pavement Asset Management data
- Programmed in the Capital Improvement Plan (CIP)
- May be structural (restoration/rehabilitation) or non-structural (preservation)
- Contained within the existing road footprint
- Data collection minimal, if any
- Detailed design minimal
- Additional right-of-way or easements None



Typical Treatments

- Preservation (non-structural)
- Restoration (structural)
- Rehabilitation (structural)

Restoration on Geddes Ave.

Opportunities

- Non-motorizedTransportation Plan
- Drainage/stormwater management
- American's with Disabilities Act (ADA)


Background & Overview



ADA Sidewalk Installation on Granger Ave.



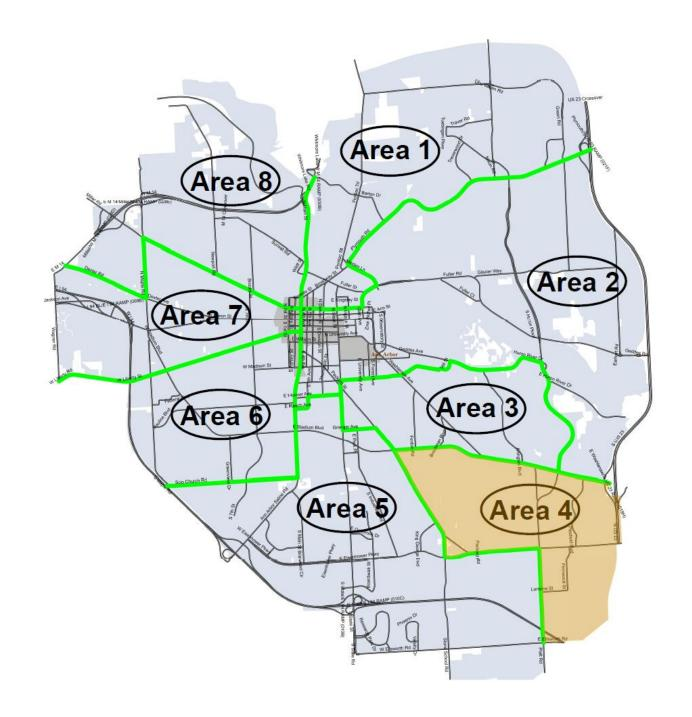
Local Street Paving on E. Dobson

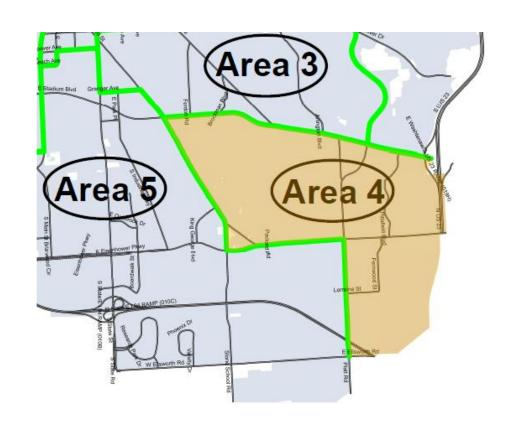


Typical Projects

- Annual Street Resurfacing Project
- Annual Street Preventative Maintenance Project
- Stand-alone Utility or Other Project

2021 Street Resurfacing Project





Project focus is Area 4:

- Rehabilitation work on 12 local/residential streets
- Preservation work on 4 local/residential streets
- Rehabilitation of asphalt path along Packard Street (Independence Blvd to Platt Rd)
- Filling of sidewalk gaps on Manchester Rd and Yost Blvd/Eli Rd
- Restoration work on 2 major streets
 - S Huron Pkwy at Lindsey Ln
 - S Industrial north of E Eisenhower Pkwy & south of E Stadium Blvd

FY2021 Street Preventative Maintenance Project



Citywide Project:

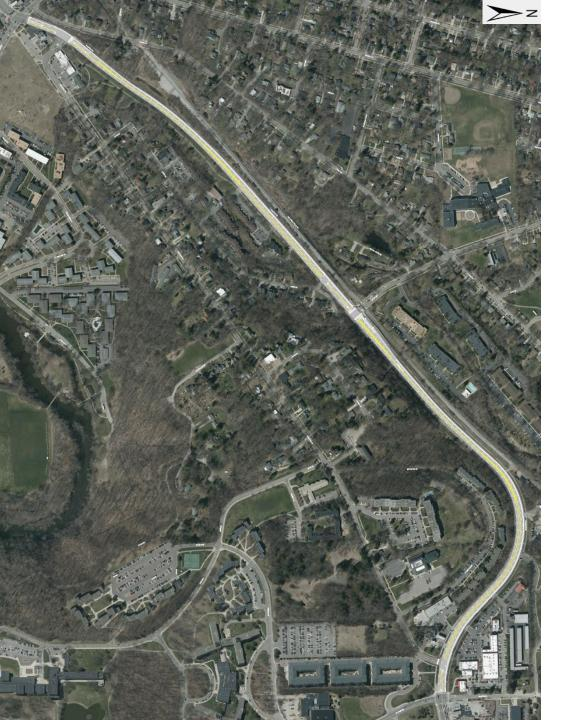
- Preservation work on 8 major and 26 local streets
- Crack filling on 96 lane miles of major and local streets

Construction Projects Webpage

https://www.a2gov.org/roadconstruction

2021 Major Street Project Locations with Proposed Non-Motorized Improvements

- Plymouth Road
- South Industrial Highway



Plymouth Road

Project Limits

Western extent: Maiden Lane

Eastern extent: Upland Drive/Murfin Avenue

Project Scope

Pavement maintenance: asphalt replacement to provide smooth

surface and longer life

New bicycle features: buffered bike lane









South Industrial Highway

Project Limits

Northern extent: East Stadium Boulevard

Southern extent: East Eisenhower Parkway

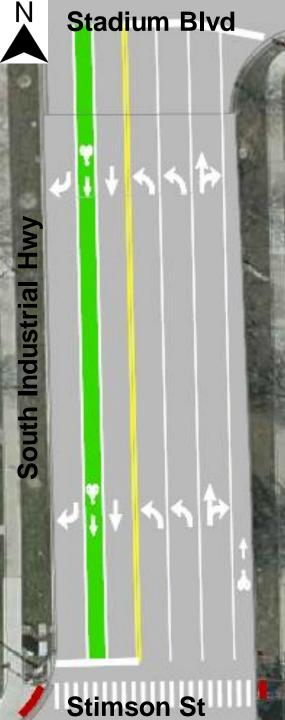
Project Scope

Pavement maintenance: concrete repairs to provide smoother surface and longer life

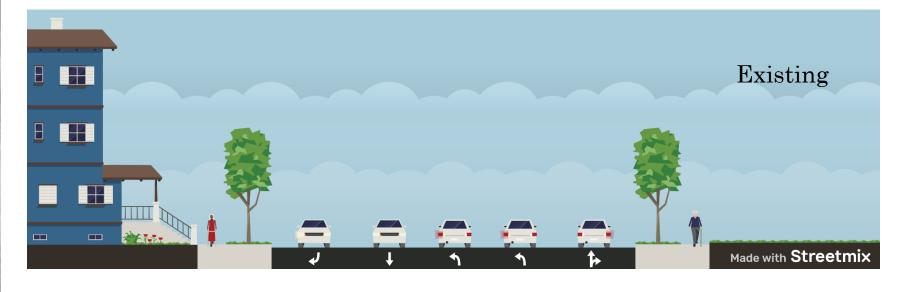
New bicycle features: bike lanes, green pavement, and bicycle box

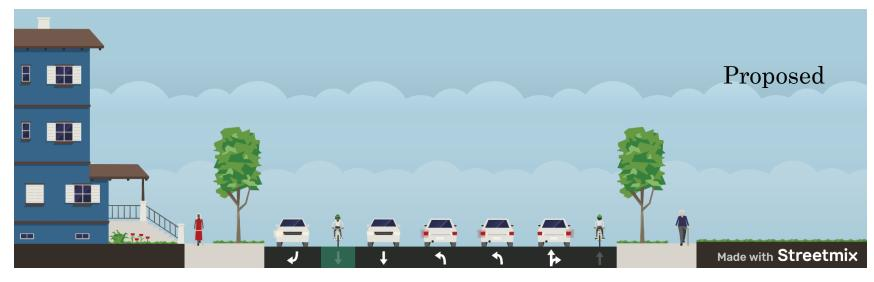
New pedestrian features: pedestrian mid-block crossing near The Ride's facility

Accessibility upgrades: updated ramps to support accessible pushbuttons



E Stadium Blvd to Stimson St

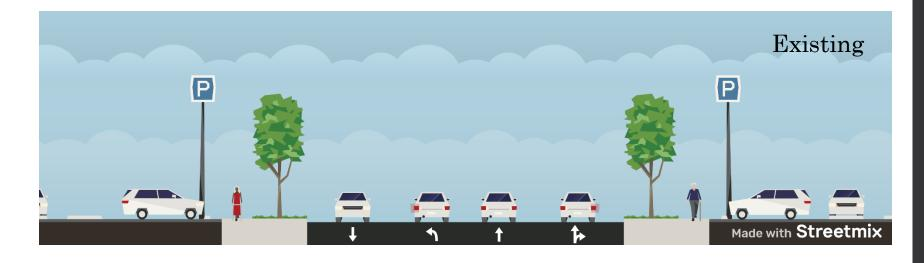


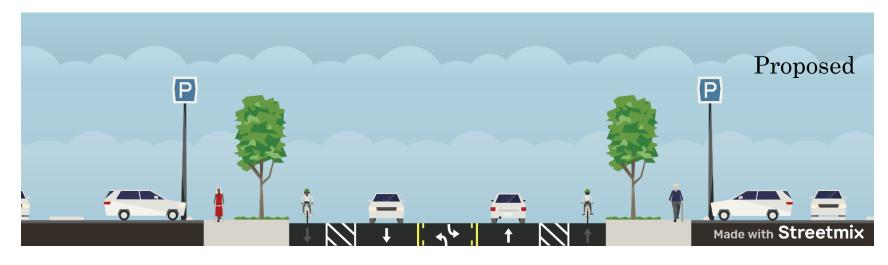


Looking south



South of Stimson St





Looking south



South of Astor Ave

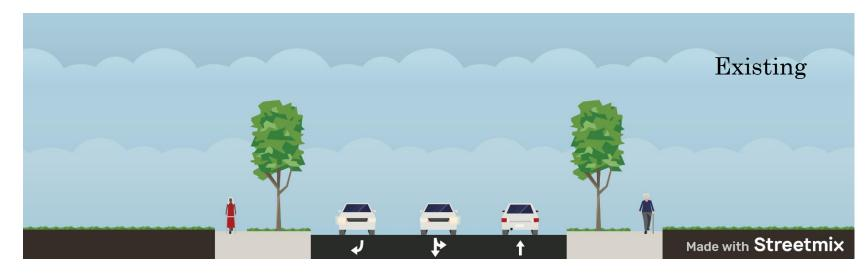




Looking south



At Eisenhower Pkwy






Looking south



New Crosswalk

- Provides access to the Ann Arbor Transportation Authority patrons and employees
- Design will include Rectangular Rapid Flashing Beacons (RRFBs) similar to other crosswalks on the corridor.



Questions?

Contact: David Dykman, P.E., Project Manager ddykman@a2gov.org
734-794-6410 ext. 43685