# Zoning Board of Appeals July 31, 2019 Regular Meeting

#### STAFF REPORT

Subject: ZBA19-014; 2875 Boardwalk Drive

#### Summary:

International Transmission Company dba ITC Transmission, representing the property owners, is seeking a variance from Section 5.20.3 (B) Interior Landscape Islands. The requested variance is to allow the removal of required vegetation in the high voltage electric transmission lines easement area only.

#### **Background:**

The subject property is zoned M1, Limited Industrial and located north of East Eisenhower Parkway and west of the rail road corridor. ITC is an independent transmission company which transmits electric energy by an extensive network of high voltage transmission lines. ITC is in the process of constructing new 120,000 volt double-circuit transmission lines through the City of Ann Arbor and the Charter Township of Pittsfield to connect the State and Pioneer substations. The project is approximately three miles long and located in the rear of commercial buildings adjacent to and along the existing rail corridor. The State-Pioneer Transmission Line Project is designed to improve the reliability of high-voltage electrical service in the Washtenaw County area. The project will enhance reliability of electric service to residents and businesses and create additional capacity throughout the region, which will benefit the community as a whole. If granted, the variance will protect the site from being rendered non-conforming on the work of ITC, an essential service under the Unified Development Code.

#### **Description:**

On December 7, 2018, ITC initiated an eminent domain action in the Washtenaw County Circuit Court, under the procedures set forth in the UCPA (Uniform Condemnation Procedures Act), seeking to acquire the easement on the property. Certain rights in the easement include the removal of incompatible vegetation located in the easement area. These rights are necessary to comply with safety and reliability standards and ensure the reliability of the electrical system by preventing outages caused by vegetation.

### **Standards for Approval- Variance**

The Zoning Board of Appeals has all the power granted by State law and by Section 5.29.12, Application of the Variance Power from the UDC. The following criteria shall apply:

(a). That the practical difficulties are exceptional and peculiar to the property of the person requesting the variance, and result from conditions which do not exist generally throughout the City.

The property owner did not have a choice in the transmission line location being imposed on their property. The owners should not suffer an adverse consequence to their property as a result of a needed project that will enhance the reliability of electric service to the community.

(b). That the practical difficulties will result from a failure to grant the variance, include substantially more than mere inconvenience, inability to attain a higher financial return, or both.

The failure to grant the variance will result in the easement area being in a nonconforming status. The variance is minor and warranted so that the easement area can remain in conformity.

(c). That allowing the variance will result in substantial justice being done, considering the public benefits intended to be secured by this Chapter, the individual hardships that will be suffered by a failure of the Board to grant a variance, and the rights of others whose property would be affected by the allowance of the variance.

The importance of maintaining the reliability of transmission lines benefits all property owners in the community and the requested variance will not otherwise have a negative impact, thus resulting in substantial justice being done.

(d). That the conditions and circumstances on which the variance request is based shall not be a self- imposed hardship or practical difficulty.

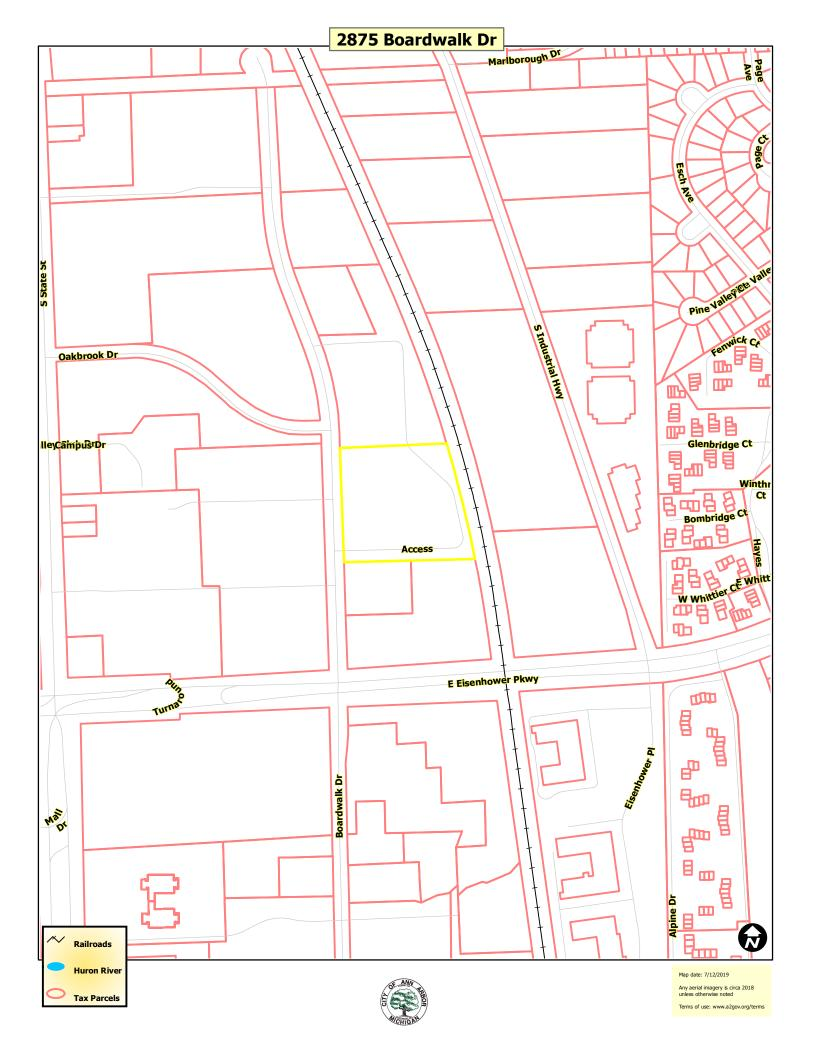
The practical difficulty was not created by the Property owner. This situation resulted from eminent domain proceedings. The practical difficulty arises from condemnation and is subject to the Michigan Uniform Condemnation Procedures Act.

(e). A variance approved shall be the minimum variance that will make possible a reasonable use of the land or structure.

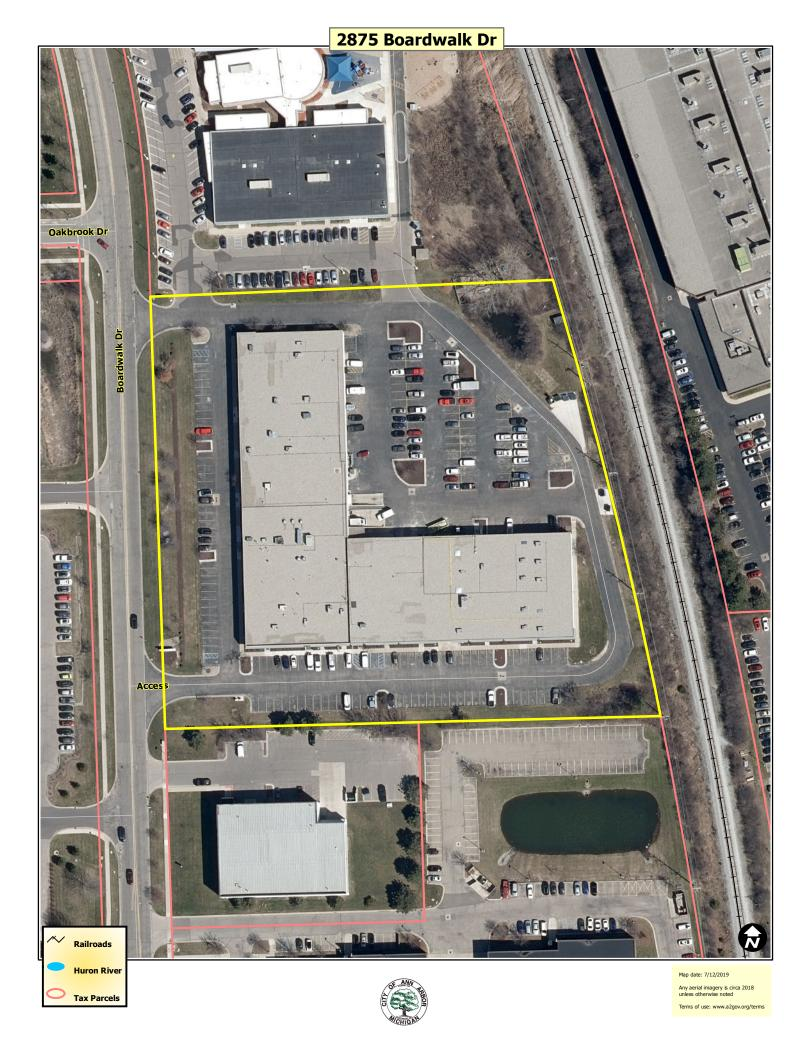
The applicants state that a lesser variance requested would not ensure the goal of the easement remaining in a conforming status, while at the same time allowing use of the easement area for the Transmission Line. The trees have been properly removed and the only variance that will allow this area to remain in conformity with the landscaping requirements of the Ordinance is the variance requested.

Respectfully submitted,

Jon Barrett Zoning Coordinator









## ZONING BOARD OF APPEALS APPLICATION

## **City of Ann Arbor Planning Services**

City Hall: 301 E Huron Street Ann Arbor, MI 48107-8647

Phone: 734-794-6265 Fax: 734-794-8460 Email: planning@a2gov.org

PROPERTY INFORMATION					
ADDRESS OF PROPERTY 2875 Boardwalk Drive, Ann Arbor, MI			ZIP CODE 48104		
ZONING CLASSIFICATION  NAME OF PROPERTY OWNER*If different than applicant, a letter of authorization from the property  MI Limited Industrial District  owner must be provided  Boardwalk Commerce Park Associates LLC					
PARCEL NUMBER OWNER EMAIL A 09-12-04-301-012		MAIL ADDF	RESS		
APPLICANT INFORMATION					
NAME International Transmission Company d/b/a ITCTransn	nission				
ADDRESS 27175 Energy Way		CITY Novi		STATE MI	ZIP CODE 48377
		PHONE 248-203-0	0538		
APPLICANT'S RELATIONSHIP TO PROPERTY  Easement holder					
REQUEST INFORMATION					
✓ VARIANCE REQUEST  Complete Section 1 of this application  Complete Section 2 of this application  REQUEST TO ALTER A NONCONFORMING STRUCTURE Complete Section 2 of this application			MING STRUCTURE		
REQUIRED MATERIALS				FFICE USE ON	LY
One hard copy application complete will all required attachments must be submitted. Digital copies of supportive materials included in the submitted hard copy will only be accepted in PDF format by email or accompanying the hard copy application on a USB flash drive.  Required Attachments:  Boundary Survey of the property including all existing and proposed structures, dimensions of property, and area of property.  Building floor plans showing interior rooms, including dimensions.  Photographs of the property and any existing buildings involved in the request.			CITY OF ANN ARBOR RECEIVED  JUN 25 2019  PLANNING & DEVELOPMENT SERVICES		
ACKNOWLEDGEMENT			A1 47 41 410		
All information and materials submitted with this application are true and correct.					
Permission is granted to City of Ann Arbor Planning Services and members of the Zoning Board of Appeals to access the subject property for the purpose of reviewing the variance request.  N/A  N/A, see attached regarding UCPA Variance Request Property Owner Signature:  Authorization (MCL 213.54(2))  Date:					

# Section 1 City of Ann Arbor Planning Services – Zoning Board of Appeals Application

VARIANCE REQUEST	
ARTICLE(S) AND SECTION(S) FROM WHICH A VARIANCE IS REQU	UESTED: (Example: Article 3, Section 5.26)
Article IV, Section 5.20.3(B)	
REQUIRED DIMENSION: (Example: 40' front setback) Feet: Inches:	PROPOSED DIMENSION: (Example: 32 foot 8 inch front setback ) Feet: Inches:
DESCRIPTION OF PROPOSED WORK AND REASON FOR VARIANCE	CE:
See attached	
	,
The City of Ann Arbor Zoning Board of Appeals has the 55, Section 5:29. A variance may be granted by the Zon difficulties or unnecessary hardships when all of the for provide a complete response to each of the statement	ning Board of Appeals only in cases involving practical ollowing statements are found to be true. Please
The alleged hardships or practical difficulties, or both, are ex requesting the variance, and result from conditions which do See attached	
The alleged hardships are practical difficulties, or both, which substantially more than mere inconvenience, inability to attached	
Allowing the variance will result in substantial justice being d secured by this chapter, the individual hardships that will be the rights of others whose property would be affected by the See attached	suffered by a failure of the board to grant a variance, and
The conditions and circumstances on which the variance requestical difficulty.  See attached	uest is based shall not be a self-imposed hardship or
A variance approved shall be the minimum variance that will See attached	make possible a reasonable use of the land or structure.

# Section 2 City of Ann Arbor Planning Services – Zoning Board of Appeals Application

## REQUEST TO ALTER A NONCONFORMING STRUCTURE

For the purposes of Article VI: Nonconformities Section 5.32.2 Nonconforming Structure, alteration is
defined as any change in a Building that results in additional Floor Area being fit for occupancy, a greater
number of dwelling or rooming units or an increase in the exterior dimensions of the Building.

, .	coming units or an increase in the exterior	
structure will only be appracticable with the reconeighboring property.	cure may be maintained or restored, but peoproved by the Zoning Board of Appeals uppuirements of this Chapter and that it will not be considered the current use of the property, the people street with the property of the property.	oon finding that it complies as nearly as not have a detrimental effect on
would have on neighbo		
N/A		
	Please complete the table below as it relat	es to vour request
Requirement	Existing Condition	Code Requirement
Lot Area		
Lot Width		
Floor Area Ratio		
Setbacks		
Parking		
Landscaping		
Other		

# **EXHIBIT A**



Dykema Gossett PLLC Suite 300 39577 Woodward Avenue Bloomfield Hills, Michigan 48304 WWW.DYKEMA.COM

Tel: (248) 203-0700 Fax: (248) 203-0763

Stephen R. Estey

Direct Dial: (248) 203-0538 Email: SESTEY@DYKEMA.COM

June 25, 2019

City of Ann Arbor Zoning Board of Appeals 301 E. Huron Street Ann Arbor 48107

Re: Request for Non-Use Variance – 2875 Boardwalk Drive, Ann Arbor, MI 48104 – Parcel No. 09-12-04-301-012 (ITC No. SP-3235)

Dear Zoning Board Members:

We represent International Transmission Company d/b/a ITC*Transmission* ("ITC"). This letter and its accompanying materials, including the Application attached hereto as **Exhibit A**, are presented to the City of Ann Arbor ("City") Zoning Board of Appeals ("ZBA") in furtherance of ITC's request for a variance under the Michigan Uniform Condemnation Procedures Act, MCL 213.51 et seq. ("UCPA") for relief from certain vegetation requirements (as set forth herein) within the Permanent Electric Transmission Line Easement ("Easement" attached as **Exhibit B**), which was acquired by ITC in Case No. 2018-001265-CC, *ITC v. Boardwalk Commerce Park Associates LLC et. al.*, Washtenaw County Circuit Court ("Litigation"). As discussed below, under Michigan law, the UCPA allows a condemning agency, such as ITC, to apply for a variance in order to address a nonconformity created by the taking of property, such as the Easement in this case.

#### I. BACKGROUND

### A. The Property

The property at issue is located at 2875 Boardwalk Drive, Ann Arbor, MI 48104 ("Property"). The zoning classification for the Property is M1 Limited Industrial. A Boundary Survey is attached as **Exhibit C** and an aerial/photograph of the Property is attached as **Exhibit D**.



City of Ann Arbor Zoning Board of Appeals Page 2

### B. State-Pioneer Transmission Line Project

ITC is an independent transmission company as defined in the Electric and Gas Corporations Act, MCL 486.251 et seq. ("EGCA") which transmits electric energy by an extensive network of high voltage transmission lines. ITC is currently in the process of constructing a new 120,000 volt (120kV) double-circuit transmission line ("Transmission Line") through the City of Ann Arbor and the Charter Township of Pittsfield to connect the State and Pioneer substations ("State-Pioneer Transmission Line Project" or "Project"). The Project is approximately 3 miles long and located in the rear of commercial buildings adjacent to and along an existing operating rail road corridor (Ann Arbor Railroad). See Map of Project, attached hereto as Exhibit E. The City of Ann Arbor Staff (and City Council) are well aware of this project and have been involved since its inception. The State-Pioneer Transmission Line Project is designed to improve the reliability of high-voltage electrical service in the Washtenaw County area. Specifically, this Project will reduce the demand on the area's existing aging electrical infrastructure, which was constructed decades ago and was not built to support modern-day demands. The Project will enhance reliability of electric service to residents and businesses and create additional capacity throughout the region, which will serve as a significant benefit for the community as a whole.

#### C. The Acquisition of the Easement

As part of the Project, on December 7, 2018, ITC initiated an eminent domain action in the Washtenaw County Circuit Court, under the procedures set forth in the UCPA, seeking to acquire the Easement on the Property, subject to payment of just compensation for the property taken ("Just Compensation"). Among the rights included in the Easement, are certain rights to remove incompatible vegetation located in the Easement Area<sup>2</sup> on the Property. Such rights are necessary for ITC to comply with the safety and reliability standards set forth by the North American Electric Reliability Corporation ("NERC"), among other things, and are also necessary to ensure the safety and reliability of the entire bulk electricity system by preventing possible outages caused by vegetation.

The Court confirmed these Easement rights and granted ITC possession of the rights set forth in the Easement on or before March 20, 2019 and further confirmed that title to the rights described in the Easement had vested with ITC on December 7, 2018. *See* Stipulated Order Waiving Necessity, Confirming Title, Transferring Possession, Ordering Payment of Just

<sup>&</sup>lt;sup>1</sup> The EGCA specifically authorizes ITC to acquire property interests necessary to transmit electric energy for public use through condemnation proceedings. MCL 486.255. ITC is further authorized to condemn property pursuant to the procedures set forth under the UCPA.

<sup>&</sup>lt;sup>2</sup> The Easement Area is depicted in Exhibit B.



City of Ann Arbor Zoning Board of Appeals Page 3

Compensation, and for Other Relief attached as **Exhibit F**. The only issue that remains in the Litigation is the amount of just compensation due to the owner of the Property, which is being addressed by the parties and the Court as per the normal course of these types of actions.

ITC has completed initial vegetation removal in the Easement Area on the Property in preparation for the construction of the Transmission Line.<sup>3</sup>

## D. UCPA Variance Request Authorization

As a condemning agency under the UCPA, ITC has the right to seek a zoning variance in order to reduce the impact of the Easement on the Property.<sup>4</sup> MCL 213.54(2) specifically states:

If the acquisition of a portion of a parcel of property actually needed by an agency would leave the remainder of the parcel in nonconformity with a zoning ordinance, the agency, before or after acquisition, may apply for a zoning variance for the remainder of the parcel. In determining whether to grant the zoning variance, the governmental entity having jurisdiction to grant the variance shall consider the potential benefits of the public use for which the property would be acquired, in addition to those criteria applicable under the relevant zoning statute, ordinance, or regulation. The agency must actually acquire the portion of the parcel of property for the proposed public use for the zoning variance to become effective for the remainder. If a variance is granted under this subsection, the property shall be considered by the governmental entity to be in conformity with the zoning ordinance for all future uses with respect to the nonconformity for which that variance was granted. However, if the property was also nonconforming for other reasons, the grant of that variance has no effect on the status of those other preexisting nonconformities. An owner shall not increase the nonconformity for which a variance is granted under this section without the consent of the governmental entity. An agency has the same right to appeal action on a zoning variance as would a property

<sup>&</sup>lt;sup>3</sup> As an essential service, ITC has the right to remove vegetation within its Easement in accordance with the City's Ordinance, and per the terms of the Easement. This was reviewed and discussed with Staff as part of the overall project discussions. However, as a gesture of good faith, and while not required to do so by Ordinance, ITC paid the City \$47,600.00 for removal of identified landmark trees within all of its Easements on this Project.

<sup>&</sup>lt;sup>4</sup> MCL 213.54(2) attached as **Exhibit G**.

# Dykema

City of Ann Arbor Zoning Board of Appeals Page 4

owner seeking a zoning variance. This section does not deprive a governmental entity of its discretion to grant or deny a variance.<sup>5</sup>

In accordance with the above provision, when determining whether to grant this variance, the ZBA must consider the potential benefits of the State-Pioneer Transmission Line Project.

## II. THE REQUIREMENTS JUSTIFYING A VARIANCE ARE MET

Description of the Proposed Work and Reason for Variance:

With this Application, ITC is seeking a minor variance, for relief from vegetation requirements in the Easement Area only on the Property. Specifically, ITC is seeking a variance from Section 5.20.3(B) of the Ordinance which relates to Vehicular Use Area Landscaping and Screening - Interior Landscape Islands.<sup>6</sup> Due to safety and reliability concerns set forth above, certain vegetation that was maintained/planned for the Property (*see* Plan with Easement Area Overlay attached as **Exhibit H**), is not compatible with the construction and operation of State-Pioneer Transmission Line Project. All trees located in the Easement Area on the Property were either previously removed or recently removed by ITC as part of the Project, and cannot be replanted in the Easement Area.

MCL 125.3604 gives a zoning board of appeals the authority to grant nonuse variances if there are "practical difficulties," relating to the "construction, structural changes, or alteration of buildings or structures related to dimensional requirements of the zoning ordinance or to any other nonuse related standard in the ordinance." Likewise, Section 5.29.12 of the Ordinance provides that the ZBA may grant nonuse variances upon certain criteria being met. This is consistent with Michigan law, which provides that there need only be a reasonable showing of "practical difficulty" to warrant a nonuse variance. Heritage Hill Ass'n, Inc v City of Grand Rapids, 48 Mich App 765; 211 NW2d 77 (1973).

As shown in greater detail below, practical difficulties exist in this case and all of the specific standards of review pursuant to Section 5.29.12 of the Ordinance have been met:

A variance may be allowed by the ZBA only in cases involving practical difficulties after the ZBA makes an affirmative finding that each of these criteria are met:

<sup>&</sup>lt;sup>5</sup> MCL 213.54(2) (emphasis added).

<sup>&</sup>lt;sup>6</sup> If the ZBA finds that another section of the Ordinance additionally or alternatively requires incompatible vegetation in the Easement Area, ITC hereby requests a variance from that Section(s) of the Ordinance as well.

# Dykema

City of Ann Arbor Zoning Board of Appeals Page 5

1. That the alleged practical difficulties are exceptional and peculiar to the property of the Person requesting the variance, and result from conditions that do not exist generally throughout the City.

RESPONSE: The practical difficulties for this Property are exceptional because they relate to an eminent domain action, which was needed to create a critical electrical infrastructure Project that will benefit the residents and businesses throughout the area. This is the first high voltage electric transmission line ever constructed in Ann Arbor. To safely construct and maintain the new Transmission Line, the Easement Area must be free of trees that, consistent with ITC's determinations either pose a risk to the operation and maintenance of the Transmission Line, or are an obstacle to construction of such line. Outages caused by incompatible vegetation can result in substantial economic losses in commerce and have a dramatic impact on the community. The Property owner was not the cause of the trees and/or landscaping removal. The Property owner had no choice as to whether the Transmission Line would be imposed on its Property or not. The Property owner should not suffer an adverse consequence to its Property as a result of a needed Project that will enhance the reliability of electric service for the entire community.

2. That the alleged practical difficulties that will result from a failure to grant the variance, include substantially more than mere inconvenience, inability to attain a higher financial return, or both.

RESPONSE: The practical difficulties that will result if a variance is not granted will be far more than mere inconvenience or inability to attain a higher financial return. The trees required by Section 5.20.3(B) can no longer be located in the Easement Area because they are not compatible with the Transmission Line. Not granting a variance to the Property owner here, would negatively impact the Property owner, who did not create this circumstance and leave the area within the Easement in a nonconforming status. The Property has existed at this location in its current developed status for years. A minor variance to eliminate the need for the parking lot trees in the Easement Area is warranted so that the Property can remain in conformity in this area notwithstanding the imposition of the Easement.

3. That allowing the variance will result in substantial justice being done, considering the public benefits intended to be secured by this chapter, the practical difficulties that will be suffered by a failure of the Board to grant a variance, and the rights of others whose property would be affected by the allowance of the variance.

RESPONSE: The variance requested is very narrowly directed at vegetation in the Easement Area on the Property, which is incompatible with the construction and operation of the Transmission Line. The variance will enable the Property to function in a conforming status in the Easement Area. The Transmission Line will bring significant



City of Ann Arbor Zoning Board of Appeals Page 6

public benefits to the community in terms of electrical reliability and increased capacity. The importance of maintaining the reliability of transmission lines benefits all property owners in the community and the requested variance will not otherwise have a negative impact, thus resulting in substantial justice being done.

4. That the conditions and circumstances on which the variance request is based are not a self-imposed practical difficulty.

RESPONSE: The practical difficulty was not created by the Property owner. This situation resulted from eminent domain proceedings. As such, the practical difficulty arises from condemnation and is subject to relief pursuant to the Michigan Uniform Condemnation Procedures Act as detailed above.

5. The variance to be approved is the minimum variance that will make possible a reasonable use of the land or Structure.

RESPONSE: A lesser variance than requested would not achieve the goal of ensuring the area within the Easement remains in conforming status, while at the same time allowing use of the Easement Area for the Transmission Line. Again, the trees were properly removed by ITC and the only variance that will allow this area to remain in conformity with the landscaping requirements of the Ordinance is the variance requested.

Alternative Criteria for Specific Types of Variances

Variances to the following types of standards shall require that the ZBA make an affirmative finding that the application meets the specific criteria listed below that are applicable to that type of variance application.

Landscaping, Screening and Buffering

In the case of an application for a variance from the landscaping, screening and buffering requirements of Section 5.20, a variance may be granted from the strict application of that section when the evidence supports that the public benefit intended to be secured will exist with less than the required landscaping or screening.

RESPONSE: This variance request is the result of the construction of a needed electrical infrastructure Project which will benefit the City broadly, but only physically burdens a very small portion of land in the City on several commercial properties such as the instant Property. The Easement Area is located in the rear of the Property, adjacent to an operating railroad track (Ann Arbor Railroad). The benefits of vehicular use area landscaping and screening can still be achieved in the City if the small variance requested here to eliminate the trees in the Easement Area is granted. This request only involves

# Dykema

City of Ann Arbor Zoning Board of Appeals Page 7

vegetation in the Easement Area and will not have a significant impact on the landscaping of the Property as a whole.

### III. CONCLUSION

Accordingly, ITC respectfully requests that the ZBA grant its requested variance to allow for the area within the Easement on the Property to remain conforming by granting a variance from the landscape requirements (as set forth herein) in Easement Area.

Thank you for your consideration of this request. Should you have any questions, please do not hesitate to contact me.

Very truly yours,

DYKEMA GOSSETT PLLC

Stephen R. Estey

# EXHIBIT B

## PERMANENT ELECTRIC TRANSMISSION LINE EASEMENT AGREEMENT

made	This Permanent Electric Transmission Line Easement Agreement (the "Agreement") is this day of, 20, by and between, with an address of
("Grar	ntor") and INTERNATIONAL TRANSMISSION COMPANY, a Michigan corporation, a address of 27175 Energy Way, Novi, Michigan 48377, and its successors and assigns
the atta	WHEREAS, Grantor is the owner of certain real property more particularly described on ached Exhibit "A" as the "Property".
	WHEREAS, Grantee requires a perpetual easement upon, under, across and through an ent Area located on the Property as more particularly described and depicted on Exhibit he "Easement Area"), upon the terms and conditions stated below.
acknov	NOW THEREFORE, for good and valuable consideration, the receipt of which is hereby wledged, the Grantor and Grantee hereby agree as follows:
the Ea	<b>Grant of the Easement.</b> Grantor hereby conveys and grants to Grantee, its sors and assigns, a perpetual easement (the " <u>Easement</u> ") over, under, across and through sement Area on the Property with the right, privilege and authority for Grantee, its agents, yees, and contractors, to:
Teleco crossa (includ	(a) construct, reconstruct, modify, upgrade, improve, maintain, operate, inspect, replace, patrol and remove one (1) double circuit electric transmission line and affiliated immunications Line or Lines (as defined in paragraph 5 below) consisting of poles, towers, rms, insulators, wires, guy wires, anchors and other necessary fixtures, structures, cables ling fiber optic cable related to the Telecommunications Line or Lines), and equipment for aitting electricity and communications relating to same ("Grantee's Facilities"); and

place and operate Grantee's construction vehicles and equipment; and

(b) temporarily improve the surface of the Easement Area as reasonably necessary to

- (c) prohibit and/or remove, at Grantee's sole discretion, any buildings or other above-ground structures (collectively referred to as "<u>Structures</u>") that are constructed or erected within the Easement Area after December 11, 2017 ("<u>Prohibited Structures</u>"). Grantee may remove such Prohibited Structures from the Easement Area without prior notice and without responsibility for any damage that occurs as a result of such removal.
  - (i) This paragraph is not intended to apply, nor does it apply, to any Structure that existed within the Easement Area as of December 11, 2017 ("Permitted Structure"), except that for any fence that existed in the Easement Area as of December 11, 2017 Grantee may: (1) install and maintain a gating system, of Grantee's choice, in order to obtain access through the fence to the Easement Area for the purposes provided for herein; and (2) cause such fence to be removed as Grantee deems necessary provided that Grantee restores such fence to substantially the same condition as existed prior to removal.
  - (ii) This Easement is not intended to prohibit, nor does it prohibit Grantor's restoration, replacement or reconstruction of any Permitted Structure (any subsequent restored, replacement or reconstructed structure referred to herein as "Replacement Structure") in the event that such a Permitted Structure is damaged or destroyed, so long as any Replacement Structure meets the following terms and conditions: (1) the Replacement Structure is located in the same footprint as the damaged or destroyed Permitted Structure; (2) the Replacement Structure does not exceed the maximum height of the damaged or destroyed Permitted Structure; and (3) the Replacement Structure is built with the same general materials as utilized in the damaged or destroyed Permitted Structure.
  - (iii) If Grantor proposes to construct or erect a Replacement Structure that fails to meet any of the terms and conditions set forth in 1(c)(ii) or any other Prohibited Structure, a proposed construction plan may be submitted to Grantee for its review and a determination as to whether the proposed Replacement Structure or Prohibited Structure would interfere with the safe and reliable operation or maintenance of Grantee's Facilities within the Easement Area. Grantee's approval of a proposed Replacement Structure or Prohibited Structure under these circumstances will not be unreasonably withheld; and
- (d) locate Grantee's poles and/or towers within the Easement Area; provided, however, that such poles and/or towers shall be located as near as possible to the transmission line depicted on Exhibit A; and
- (e) at any time to cut, trim, remove, destroy or otherwise control any or all trees, bushes, or brush now or hereafter standing or growing upon or within the Easement Area, all at Grantee's sole and absolute discretion; and

- (f) enter upon and cross the Easement Area for the above described purposes on other land(s).
- 2. **Ingress and Egress.** Grantor grants to Grantee ingress and egress to the Easement Area on, over and across the Property. Grantor shall work in good faith with Grantee to determine access points that are acceptable to both parties. Grantee's right to ingress and egress during the initial construction of the transmission line shall be limited insofar as all access to the Easement Area during the initial construction shall be restricted to the area identified on Exhibit B as "Access During Initial Construction," or to an alternative access point that is mutually agreeable to both parties.

#### 3. Repair and Restoration. Grantee shall:

- (a) re-grade, repair and restore, at Grantee's sole expense, as nearly as possible to its former condition, any portions of the Easement Area or Property owned by Grantor damaged by Grantee in the exercise of any of Grantee's rights under this Agreement; and
- (b) repair or replace, at Grantee's sole expense, any actual damage located within the Easement Area or Property, caused by the exercise of any of Grantee's rights under this Agreement. Notwithstanding the foregoing, at no time shall Grantee be responsible for any damage to the extent that such damage results from Grantor's negligence. Upon reasonable notice to Grantee that damage has been sustained, the parties shall work cooperatively to identify the damage and to determine the scope of repair or replacement work.
- 4. **Binding/Run With The Land.** This conveyance shall be permanent, shall run with the land, and shall be binding upon the parties' successors and assigns.
- 5. **Telecommunications Line or Lines.** For purposes of this Agreement, the term "<u>Telecommunications Line or Lines</u>" shall be defined as Grantee's internal telecommunications line or lines (and not the telecommunications line of a third party telecommunications provider).
- 6. **Limited Use/Non-Use.** Limited use or non-use of the rights granted herein shall not prevent later use to the full extent herein conveyed.

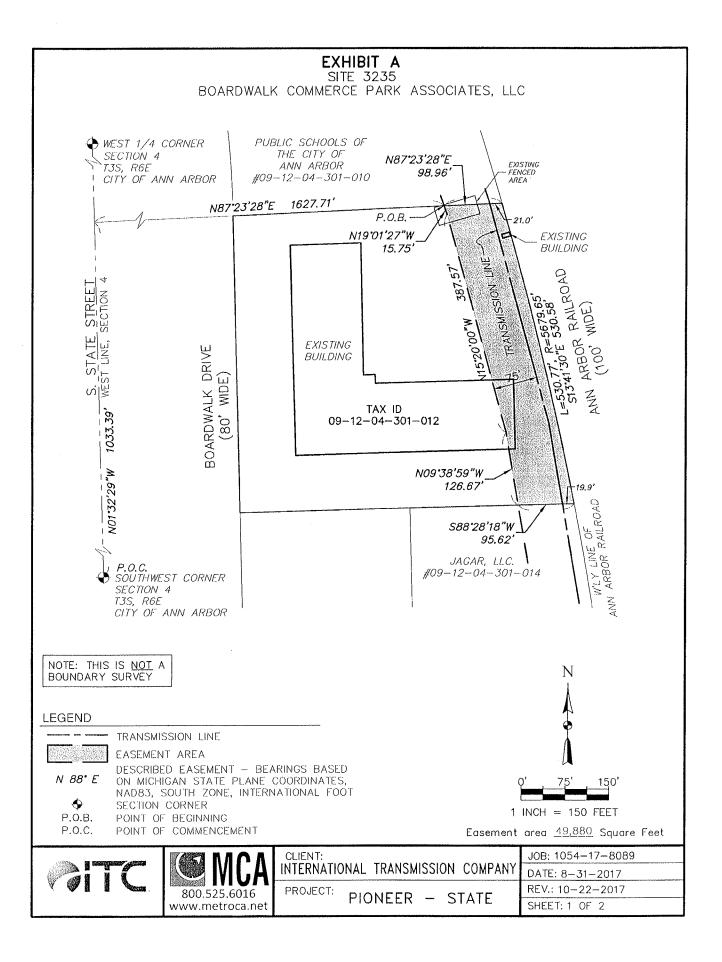
This Easement is exempt from real estate transfer tax pursuant to MCLA 207.505(f) and from State real estate transfer tax pursuant to the provisions of MCLA 207.526(f).

[SIGNATURE(S) ON NEXT PAGE]

## **GRANTOR:**

Acknowledged before me in, 20, by	County, State of Michigan, on this			
	, Notary Public			
	County,			
	Acting in County,			
	My Commission Expires			
Drafted by:	When recorded return to:			

# EXHIBIT "A" SURVEY DRAWING AND LEGAL DESCRIPTIONS



#### **PROPERTY**

(PER WARRANTY DEED, LIBER 5137, PAGE 568, PARCEL I)

GRANTOR'S LAND IS LOCATED WITHIN THE CITY OF ANN ARBOR, SECTION 4, TOWN 3 SOUTH, RANGE 6 EAST, COUNTY OF WASHTENAW, STATE OF MICHIGAN.

COMMENCING AT THE SOUTHWEST CORNER OF SECTION 4, TOWN 3 SOUTH, RANGE 6 EAST. CITY OF ANN ARBOR. WASHTENAW COUNTY, MICHIGAN; THENCE NORTH 87 DEGREES 09 MINUTES 00 SECONDS EAST 1904.44 FEET ALONG THE SOUTH LINE OF SAID SECTION TO A POINT ON THE WESTERLY RIGHT-OF-WAY LINE OF THE ANN ARBOR RAILROAD; THENCE NORTH 08 DEGREES 20 MINUTES 00 SECONDS WEST 220.94 FEET ALONG SAID RIGHT-OF-WAY LINE; THENCE CONTINUING ALONG SAID RIGHT-OF-WAY LINE 298.12 FEET ALONG THE ARC OF A 5679.97 FOOT RADIUS CIRCULAR CURVE TO THE LEFT, THROUGH A CENTRAL ANGLE OF 03 DEGREES 00 MINUTES 26 SECONDS, HAVING A CHORD WHICH BEARS NORTH 09 DEGREES 50 MINUTES 13 SECONDS WEST 298.08 FEET TO THE POINT OF BEGINNING; THENCE SOUTH 88 DEGREES 07 MINUTES 00 SECONDS WEST 571.22 FEET TO A POINT ON THE EASTERLY RIGHT-OF-WAY LINE OF BOARDWALK DRIVE; THENCE NORTH 01 DEGREES 53 MINUTES 00 SECONDS WEST 510.00 FEET ALONG SAID RIGHT-OF-WAY LINE; THENCE NORTH 87 DEGREES 01 MINUTES 00 SECONDS EAST 459.75 FEET TO A POINT ON THE WESTERLY RIGHT OF WAY LINE OF THE ANN ARBOR RAILROAD; THENCE ALONG SAID RIGHT-OF-WAY LINE 530.88 FEET ALONG THE ARC OF A 5679.97 FOOT RADIUS CIRCULAR CURVE TO THE RIGHT THROUGH A CENTRAL ANGLE OF 05 DEGREES 21 MINUTES 20 SECONDS, HAVING A CHORD WHICH BEARS SOUTH 14 DEGREES 01 MINUTES 05 SECONDS EAST 530.68 FEET TO THE POINT OF BEGINNING, BEING A PART OF THE SOUTHWEST 1/4 OF SECTION 4, TOWN 3 SOUTH, RANGE 6 EAST, CITY OF ANN ARBOR, WASHTENAW COUNTY, MICHIGAN.

COMMONLY KNOWN AS: 2875 BOARDWALK DRIVE TAX ID: 09-12-04-301-012

#### EASEMENT AREA

COMMENCING AT THE SOUTHWEST CORNER OF SECTION 4, TOWN 3 SOUTH, RANGE 6 EAST, CITY OF ANN ARBOR, WASHTENAW COUNTY, MICHIGAN; THENCE NO1'32'29"W 1033.39 FEET ALONG THE WEST LINE OF SAID SECTION 4; THENCE N87'23'28"E 1627.71 FEET TO THE POINT OF BEGINNING; THENCE CONTINUING N87'23'28"E 98.96 FEET; THENCE 530.77 FEET ALONG THE ARC OF A 5679.65 FOOT RADIUS NON-TANGENTIAL CIRCULAR CURVE TO THE RIGHT, HAVING A CHORD WHICH BEARS \$13'41'30"E 530.58 FEET ALONG THE WESTERLY LINE OF THE ANN ARBOR RAILROAD (100 FEET WIDE); THENCE SOUTH 88'28'18"W 95.62 FEET; THENCE NO9'38'59"W 126.67 FEET; THENCE N15'20'00"W 387,57 FEET; THENCE N19'01'27"W 15.75 FEET TO THE POINT OF BEGINNING.





INTERNATIONAL TRANSMISSION COMPANY

PROJECT:

PIONEER - STATE

JOB: 1054-17-8089

DATE: 8-31-2017

REV.: 10-22-2017

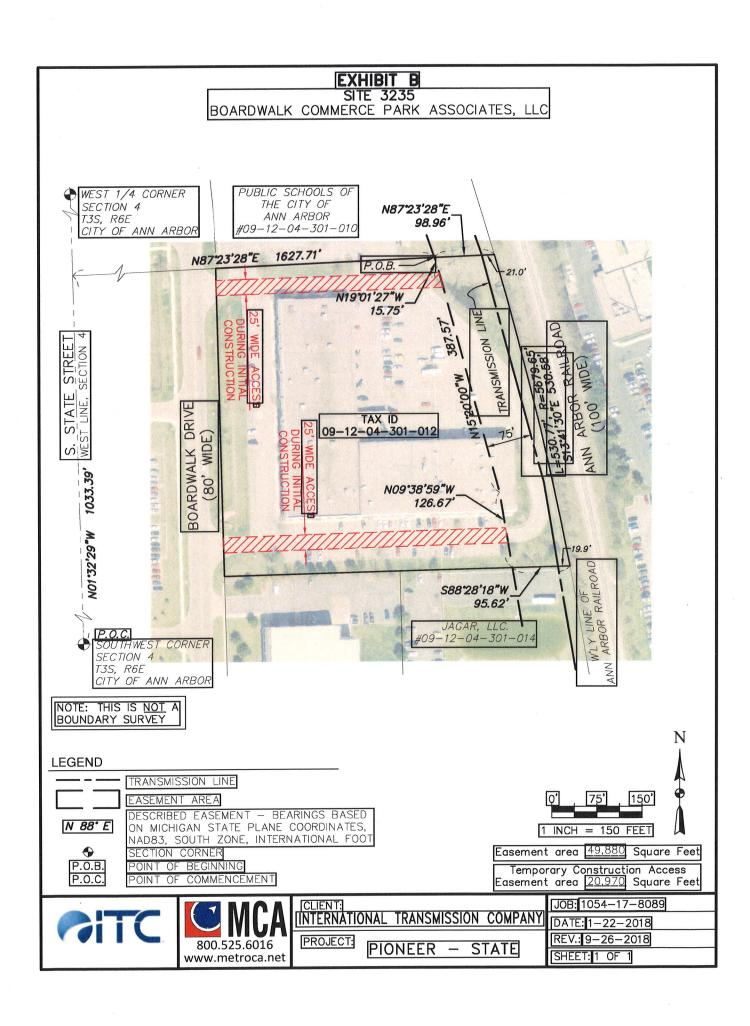
SHEET: 2 OF 2

#### **EXHIBIT A** SITE 3235 BOARDWALK COMMERCE PARK ASSOCIATES, LLC PUBLIC SCHOOLS OF ♦ WEST 1/4 CORNER SECTION 4 THE CITY OF N87°23'28"E ANN ARBOR EXISTING T3S, R6E CITY OF ANN ARBOR 98.96 #09-12-04-301-010 AREA N87°23'28"E 1627.71' P.O.B. 21.0' N19°01'27"W EXISTING 15.75 BUILDING SECTION 4 EXISTING BOARDWALK DRIVE BUILDING S. WEST (80, WIDE) TAX ID 1033.39 09-12-04-301-012 N09'38'59"W NO1.32'29"W 126.67 S88°28'18"W 95.62 JAGAR, LLC. P.O.C. #09-12-04-301-014 SOUTHWEST CORNER SECTION 4 T3S, R6E CITY OF ANN ARBOR NOTE: THIS IS NOT A BOUNDARY SURVEY LEGEND TRANSMISSION LINE EASEMENT AREA DESCRIBED EASEMENT - BEARINGS BASED N 88° E ON MICHIGAN STATE PLANE COORDINATES, 150' NAD83, SOUTH ZONE, INTERNATIONAL FOOT 1 SECTION CORNER 1 INCH = 150 FEET P.O.B. POINT OF BEGINNING POINT OF COMMENCEMENT Easement area <u>49,880</u> Square Feet P.O.C. JOB: 1054-17-8089 CLIENT: INTERNATIONAL TRANSMISSION COMPANY DATE: 8-31-2017 REV.: 10-22-2017 PROJECT: 800.525.6016 PIONEER - STATE

www.metroca.net

SHEET: 1 OF 1

# EXHIBIT "B" ACCESS DURING INITIAL CONSTRUCTION



# EXHIBIT C

#### **BOUNDARY SURVEY** SECTION 4, TOWNSHIP 3 SOUTH, RANGE 6 EAST CITY OF ANN ARBOR, WASHTENAW COUNTY, MICHIGAN EXISTING FENCED AREA-PUBLIC SCHOOLS OF THE CITY OF ANN ARBOR FENCE ENCROACHMENT 09-12-04-301-010 FCIP JKP N87°01'00"E 459.75'(R) 46681 FIP 3/4" N87°02'09"E - 459.43'(M) \* FXISTING BUILDING R=5679.65'(M)+L=530.88', P=5.216"(M) S14.01'05' 48"E 530.52'(M) INGRESS/EGRESS 80' EASEMENT FIRST AMENDED (18) (18) (18) (18) . TRANSMISSION AND RESTATED RECIPROCAL CITY OF ANN ARBOR EASEMENT IISTORM AND SANITARY AGREEMENT SEWER EASEMENT -DRI L.2393 PG.187 EASEMENT AGREEMENT (80° WIDE) 510.00'(R) 510.00'(M) L.1600 PG.878 BOARDWALK **EXISTING** ONE-STORY BLOCK BUILDING =5679.97'(R)H+++ WESTE 1718"(R) ANN E 530.68'(R) 53, THE DETROIT EDISON COMPANY UNDERGROUND NO1 ELECTRIC EASEMENT RIGHT-OF-WAY NO. 3 L.1578 PG.818 (APPROX. LOCATION) BOARDWALK COMMERCE PARK ASSOCIATES, LLC ZAILROAD 2875 BOARDWALK DRIVE, ANN ARBOR, MI 48104 09-12-04-301-012 WARRANTY DEED L.5137 PG.568 FIP 1/2' 6.140 ACRES S88°07'00"W 571.12'(M) JAGAR, LLC. P.O.B. S88°07'00"W 571.22'(R) 09-12-04-301-014 王100° FIP 1/2" W W GRAINGER INC. L=298.11', R=5679.97'(R) 09-12-04-301-013 $\Delta = 3^{\circ}00'26''(R)$ N9°50'13"W 298.08'(R) L=298.03', R=5679.65'(M) $\Delta = 3^{\circ}00'23''(M)$ P.O.C. N9°51'58"W 298.00'(M) SOUTHWEST CORNER SECTION 4 T3S, R6E SOUTH LINE, SECTION 4 CITY OF ANN ARBOR N87°09'00"E 1904.44'(R) N08°20'00"W(R) SOUTH 1/4 CORNER N87°08'21"E 1904.53'(M) 220.94'(R) SECTION 4 T3S. R6E N08°21'47"W(M) CITY OF ANN ARBOR 221.11'(M)

(PER WARRANTY DEED, LIBER 5137, PAGE 568, PARCEL I, WASHTENAW COUNTY RECORDS)

GRANTOR'S LAND IS LOCATED WITHIN THE CITY OF ANN ARBOR, SECTION 4, TOWN 3 SOUTH, RANGE 6 EAST, COUNTY OF WASHTENAW, STATE OF MICHIGAN.

COMMENCING AT THE SOUTHWEST CORNER OF SECTION 4, TOWN 3 SOUTH, RANGE 6 EAST, CITY OF ANN ARBOR, WASHTENAW COUNTY, MICHIGAN; THENCE NORTH 87 DEGREES 09 MINUTES 00 SECONDS EAST 1904.44 FEET ALONG THE SOUTH LINE OF SAID SECTION TO A POINT ON THE WESTERLY RIGHT-OF-WAY LINE OF THE ANN ARBOR RAILROAD; THENCE NORTH 08 DEGREES 20 MINUTES 00 SECONDS WEST 220.94 FEET ALONG SAID RIGHT-OF-WAY LINE; THENCE CONTINUING ALONG SAID RIGHT-OF-WAY LINE 298.12 FEET ALONG THE ARC OF A 5679.97 FOOT RADIUS CIRCULAR CURVE TO THE LEFT, THROUGH A CENTRAL ANGLE OF 03 DEGREES 00 MINUTES 26 SECONDS, HAVING A CHORD WHICH BEARS NORTH 09 DEGREES 50 MINUTES 13 SECONDS WEST 298.08 FEET TO THE POINT OF BEGINNING; THENCE SOUTH 88 DEGREES 07 MINUTES 00 SECONDS WEST 571.22 FEET TO A POINT ON THE EASTERLY RIGHT-OF-WAY LINE OF BOARDWALK DRIVE: THENCE NORTH 01 DEGREES 53 MINUTES 00 SECONDS WEST 510.00 FEET ALONG SAID RIGHT-OF-WAY LINE; THENCE NORTH 87 DEGREES 01 MINUTES 00 SECONDS EAST 459.75 FEET TO A POINT ON THE WESTERLY RIGHT OF WAY LINE OF THE ANN ARBOR RAILROAD; THENCE ALONG SAID RIGHT-OF-WAY LINE 530.88 FEET ALONG THE ARC OF A 5679.97 FOOT RADIUS CIRCULAR CURVE TO THE RIGHT THROUGH A CENTRAL ANGLE OF 05 DEGREES 21 MINUTES 20 SECONDS, HAVING A CHORD WHICH BEARS SOUTH 14 DEGREES 01 MINUTES 05 SECONDS EAST 530.68 FEET TO THE POINT OF BEGINNING. BEING A PART OF THE SOUTHWEST 1/4 OF SECTION 4, TOWN 3 SOUTH, RANGE 6 EAST, CITY OF ANN ARBOR, WASHTENAW COUNTY, MICHIGAN.

#### SURVEYORS NOTES:

- BEARING BASIS: BOARDWALK COMMERCE PARK ASSOCIATES LLC PARCEL I DEED DESCRIPTION AS RECORDED IN WARRANTY DEED, LIBER 5137, PAGE 568, WASHTENAW COUNTY RECORDS.
- 2. DATE OF SURVEY: JUNE, 13, 2019
- SOME FEATURES SHOWN ON SURVEY MAY BE OUT OF SCALE FOR CLARITY.
- DIMENSIONS ON THIS SURVEY ARE EXPRESSED IN FEET AND DECIMAL PARTS THEREOF UNLESS OTHERWISE NOTED.

### LEGEND

N 88° E - PER WARRANTY DEED

TRANSMISSION LINE

EASEMENT AREA DESCRIBED BOUNDARY

P.O.B. P.O.C.

W. 05 M.

TE OF MICHIG

TREVOR A.

MCMANN

PROFESSIONAL SURVEYOR

50442

POFESSIONE

SECTION CORNER POINT OF BEGINNING POINT OF COMMENCEMENT

APPROXIMATE LOCATION OF TRANSMISSION LINE POLES -SUBJECT TO FINAL ENGINEERING FOUND MONUMENTATION (AS DESCRIBED)

- MEASURE BEARING
- (R) RECORDED BEARING



06-13-2019

Trevor A. McMann, PS Professional Surveyor No. 50442 TMcMann@MetroCA.net

**VICINITY MAP** NOT TO SCALE



DATE DESCTIPTION

Project Number 1054-17-8089 6/13/2019

|Checked by |Drawn by |Crew/Book AM BC

Client

ITC TRANSMISSION



**STATE TO PIONEER** TRANSMISSION LINE **SITE NO. 3235** 

State **MICHIGAN** 

WASHTENAW

Community ANN ARBOR

Section 6E 3S

**BOUNDARY SURVEY** 2875 BOARDWALK DR., ANN ARBOR, MICHIGAN

Drawing Scale Sheet Number 1" = 100'

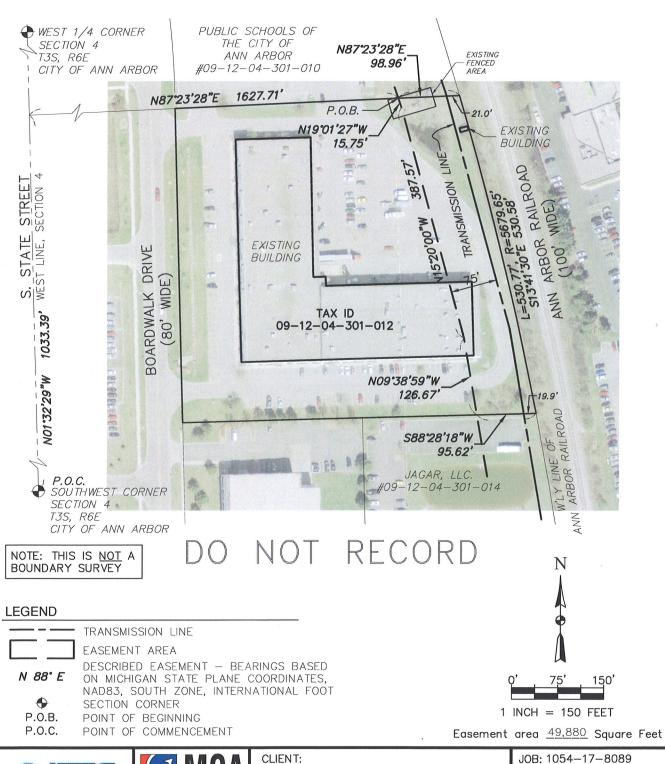
1 OF 1

COPYRIGHT (C) 2019 METRO CONSULTING ASSOCIATES; ALL RIGHTS RESERVED.

# **EXHIBIT D**



## **EXHIBIT A** SITE 3235 BOARDWALK COMMERCE PARK ASSOCIATES, LLC







INTERNATIONAL TRANSMISSION COMPANY

PROJECT:

PIONEER - STATE

JOB: 1054-17-8089

DATE: 8-31-2017 REV.: 10-22-2017

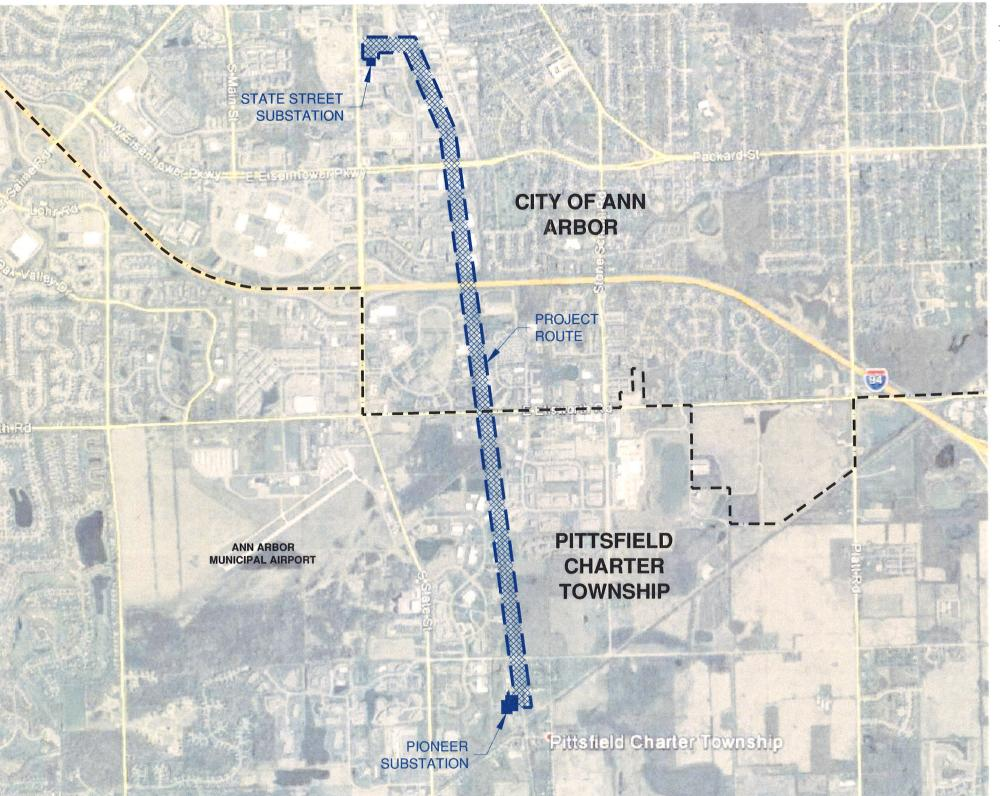
SHEET: 1 OF 1

# EXHIBIT E

## STATE TO PIONEER TRANSMISSION LINE ROUTE SURVEY

PITC

CITY OF ANN ARBOR & PITTSFIELD CHARTER TOWNSHIP, WASHTENAW COUNTY, MICHIGAN



FINAL ENGINEERING DESIGN

PRELIMINARY. SUBJECT TO



METRO CONSULTING ASSOCIATES
Relationships | Reputation | Results
800.525.6016 www.metroca.net

STATE TO PIONEER TRANSMISSION LINE

COUNTY: WASHTENAW

# EXHIBIT F

#### STATE OF MICHIGAN

## IN THE CIRCUIT COURT FOR THE COUNTY OF WASHTENAW

INTERNATIONAL TRANSMISSION COMPANY, d/b/a ITC*Transmission*, a Michigan corporation,

Plaintiff,

V\$.

BOARDWALK COMMERCE PARK ASSOCIATES LLC; BANK OF ANN ARBOR; DTE ELECTRIC COMPANY; CITY OF ANN ARBOR; PUBLIC SCHOOLS OF THE CITY OF ANN ARBOR; JAGAR, L.L.C.; W. W. GRAINGER, INC.; DEWITT CLINTON HOLBROOK, OR HIS UNKNOWN HEIRS, LEGATEES, DEVISEES, AND ASSIGNS; MARY SMITH, OR HER UNKNOWN HEIRS, LEGATEES, DEVISEES, AND ASSIGNS; THOMAS S. SANGFORD, OR HIS UNKNOWN HEIRS, LEGATEES, DEVISEES, AND ASSIGNS; KENNETH J. BETLEY; DEBRA ZAPINSKI-BETLEY; UNKNOWN TENANT(S); BALANCEPOINT FITNESS; PKSA ANN ARBOR, LLC; MILLCRAFT PAPER CO.; ARC DOCUMENT SOLUTIONS, LLC; GRACE ANN ARBOR CHURCH: TAVOLINA, LLC D/B/A TAVOLINA CATERING & EVENTS; MICRO-TECH ENDOSCOPY USA, INC.; A2 AVIARY, LLC; KIN MOVEMENT, INC.; STONE ROBOT ENTERPRISES, LLC; INTELLIGENT EXERCISE, L.L.C.; CAYMAN SPORTS PRO LLC; URBAN ENERGY WORKS, LLC; BOARDWALK COMMUNITY CENTER, LLC; FRONTLINE CHURCH, ANN ARBOR; 242 COMMUNITY CHURCH; SAVCO HOSPITALITY INC; HONGXIA HE; THE COMMUNITY SCHOOL OF BALLET LLC; and OXFORD PROPERTY MANAGEMENT, LLC,

Defendants.

Civil Action 2018-001265-CC

Honorable Timothy P. Connors

Parcel No. SP-3235

STIPULATED ORDER WAIVING
NECESSITY, CONFIRMING TITLE,
TRANSFERRING POSSESSION,
ORDERING PAYMENT OF JUST
COMPENSATION, AND FOR OTHER
RELIEF

Washtenaw County
Trial Court

MAR 07 2019

FILED

Time Submitted for Beocrafing: 20am Onte 3-H 20 ATime 10: 20am Lawrance Kostenbaum Wordstenew County Clerk/Register



Douglas J. Fryer (P51765)
Stephen R. Estey (P53262)
DYKEMA GOSSETT PLLC
Attorneys for International Transmission
Company, d/b/a ITCTransmission
39577 Woodward Avenue, Suite 300
Bloomfield Hills, MI 48304
(248) 203-0700

Stephon B. Bagne (P54042) Clark Hill PLC Attorney for Defendant Boardwalk Commerce Park Associates LLC 151 S. Old Woodward Ave., Ste. 200 Birmingham, MI 48009 (313) 965-8300

## STIPULATED ORDER WAIVING NECESSITY, CONFIRMING TITLE, TRANSFERRING POSSESSION, ORDERING PAYMENT OF JUST COMPENSATION, AND FOR OTHER RELIEF

	ne Court, held in the
County of Washten	aw, State of Michigan
on	1-19
PRESENT: THE HONORABLE	Hon. Timothy P. Connors
	Circuit Court Judge

This matter is before the Court pursuant to the filing of a Complaint for Condemnation ("Complaint") by Plaintiff International Transmission Company, d/b/a ITCTransmission ("ITC"), for the acquisition of certain easement rights related to property identified as Tax Parcel No. 09-12-04-301-012 (the "Property"); and the Court being fully advised in the premises:

WHEREAS, on December 7, 2018, ITC filed a Complaint against Defendant Boardwalk Commerce Park Associates LLC ("Owner") and other defendants, seeking a Permanent Electric Transmission Line Easement;

WHEREAS, pursuant to MCL 213.55(5), ITC deposited certain funds in the amount of \$129,600 in escrow with eTitle Agency, Inc. ("Escrow Agent"), representing what ITC has alleged in the Complaint as the Estimated Just Compensation ("Escrow Funds" and/or "Estimated Just Compensation" or "EJC") payable herein;

WHEREAS, none of the remaining Defendants in this matter filed a motion challenging necessity as required by MCL 213.56(1) and therefore, pursuant to MCL 213.57(1) and

2

SP-3235

applicable case law, the right for the Defendants in this action to file such a challenge was waived;

WHEREAS, ITC and the Owner have agreed to the following clarifications of the Permanent Electric Transmission Line Easement attached hereto as Exhibit 1 (the "Easement"). In the event of any conflict in language between this Order and Exhibit 1, the language of this Order shall control. Capitalized terms not defined in this Order shall have the meaning attributed to them in the Easement.

- A. Exhibit 2 hereto identifies the proposed location of Grantee's Facilities. The parties acknowledge that the location of Grantee's Facilities may change, for example, as a result of unknown conditions encountered in the field. The parties intend that the final location of Grantee's Facilities be known before the final determination of just compensation. Therefore, ITC shall provide notice of any deviations from Exhibit 2 as soon as reasonably possible. If appraisals have not been exchanged, the parties shall agree to extend the appraisal exchange date as reasonably necessary. If appraisals have already been exchanged, the parties shall agree to identify a date on which supplemental appraisals considering the revision to Exhibit 2 are exchanged.
- B. ITC and Owner agree that the Easement does not allow installation of an additional electric transmission line. For example, to "modify, upgrade, [or] improve" Grantee's Facilities does not allow replacement Grantee Facilities to be constructed while existing Grantee Facilities are operating, except that in the event of an emergency ITC may construct additional temporary poles as needed. The Easement does not authorize poles, towers, guy wires, anchors or other Grantee Facilities which would impede parking or access to buildings to be constructed in any area of

3

SP-3235

- Grantor's Land improved with paved parking areas as of December 11, 2017, except temporary poles in case of emergency as described above.
- C. ITC and Owner agree that the Easement does not authorize ITC to enter any Structures.
- D. ITC and Owner agree that Structures as defined in the Easement include but are not limited to enclosures for dumpsters and unattached dumpsters within those enclosures.
- E. ITC and Owner acknowledge that the terms "restoration" and "replacement" in paragraph 1(c)(ii) of the Easement shall be construed to include "renovation" and that the processes described in paragraph 1(c)(ii) of the Easement need not be followed by Owner for any interior renovation.
- F. ITC shall provide at least 24 hours advance notice prior to construction on Owner's Land, subject to weather and conditions identified in the field.
- G. ITC shall not block any access entrances to the Property or access entrances to the buildings located on the Property at any time. In addition, ITC shall not block any fire lanes in a manner that violates municipal ordinances unless it first obtains permission from the City of Ann Arbor or the City of Ann Arbor Fire Department. The foregoing restrictions shall not apply in the event of an emergency.
- H. The 25 foot wide Access During Initial Construction temporary easements shall not be used for staging or parking of vehicles or equipment, but only for vehicular access to and from the Easement Area.
- I. ITC shall repair any damage done to parking lots actually caused by ITC's exercise of its rights under the Easement.

4

SP-3235

#### IT IS ORDERED AND ADJUDGED:

- 1. Title to those rights in the real property described in the Easement attached as Exhibit 1, is hereby confirmed to have vested with ITC on December 7, 2018, the date the Complaint was filed.
- 2. The above-mentioned clarifications of the Easement are hereby confirmed and incorporated herein.
- 3. Prior to March 20, 2019, and upon the receipt by ITC and the Escrow Agent of properly executed Form W-9(s) from the Owner, the Escrow Agent shall release the Escrow Funds and issue a check made payable to "Clark Hill Client IOLTA" in the amount of \$129,600, representing what ITC has alleged in the Complaint as the Estimated Just Compensation.
- 4. Physical possession of the property rights as set forth in the Easement is surrendered to ITC on March 20, 2019, unless possession is granted to ITC earlier in writing by the Owner.
- 5. The terms of this Order do not waive or limit the rights of the Owner to seek additional just compensation as provided in the Uniform Condemnation Procedures Act, MCL 213.51 et seq. ("UCPA").
- 6. Upon entry of this Order, ITC may record this Order with the Washtenaw County Register of Deeds.

THIS ORDER DOES NOT RESOLVE THE LAST PENDING CLAIM OR CLOSE THE CASE.

Junothy P. Courson-Circuit Court Judge

### APPROVED AS TO FORM AND SUBSTANCE:

CLARK HILL PLC

Stephon B. Bagne (P54042)

Attorneys for Defendant Boardwalk Commerce

Park Associates LLC

DYKEMA GOSSETT PLLC

Douglas J. Fryer (P51765) Stephen R. Estey (P53262)

Attorneys for International Transmission

Company, d/b/a ITCTransmission

# EXHIBIT 1 TO STIPULATED ORDER WAIVING NECESSITY, CONFIRMING TITLE, TRANSFERRING POSSESSION, ORDERING PAYMENT OF JUST COMPENSATION, AND FOR OTHER RELIEF

### PERMANENT ELECTRIC TRANSMISSION LINE EASEMENT AGREEMENT

This Permanent Electric Transmission Line Easement Agreement (the "Agreement") is made this day of, 20, by and between
made thisday of, 20, by and between, with an address of("Grantor") and INTERNATIONAL TRANSMISSION COMPANY, a Michigan corporation, with an address of 27175 Energy Way, Novi, Michigan 48377, and its successors and assigns ("Grantee").
WHEREAS, Grantor is the owner of certain real property more particularly described on the attached Exhibit "A" as the "Property".
WHEREAS, Grantee requires a perpetual easement upon, under, across and through an Easement Area located on the Property as more particularly described and depicted on <u>Exhibit</u> "A" (the "Easement Area"), upon the terms and conditions stated below.
NOW THEREFORE, for good and valuable consideration, the receipt of which is hereby acknowledged, the Grantor and Grantee hereby agree as follows:
1. <b>Grant of the Easement.</b> Grantor hereby conveys and grants to Grantee, its successors and assigns, a perpetual easement (the " <u>Easement</u> ") over, under, across and through the Easement Area on the Property with the right, privilege and authority for Grantee, its agents, employees, and contractors, to:
(a) construct, reconstruct, modify, upgrade, improve, maintain, operate, inspect, replace, repair, patrol and remove one (1) double circuit electric transmission line and affiliated Telecommunications Line or Lines (as defined in paragraph 5 below) consisting of poles, towers, crossarms, insulators, wires, guy wires, anchors and other necessary fixtures, structures, cables (including fiber optic cable related to the Telecommunications Line or Lines), and equipment for transmitting electricity and communications relating to same ("Grantee's Facilities"); and

place and operate Grantee's construction vehicles and equipment; and

(b) temporarily improve the surface of the Easement Area as reasonably necessary to

- (c) prohibit and/or remove, at Grantee's sole discretion, any buildings or other above-ground structures (collectively referred to as "<u>Structures</u>") that are constructed or erected within the Easement Area after December 11, 2017 ("<u>Prohibited Structures</u>"). Grantee may remove such Prohibited Structures from the Easement Area without prior notice and without responsibility for any damage that occurs as a result of such removal.
  - (i) This paragraph is not intended to apply, nor does it apply, to any Structure that existed within the Easement Area as of December 11, 2017 ("Permitted Structure"), except that for any fence that existed in the Easement Area as of December 11, 2017 Grantee may: (1) install and maintain a gating system, of Grantee's choice, in order to obtain access through the fence to the Easement Area for the purposes provided for herein; and (2) cause such fence to be removed as Grantee deems necessary provided that Grantee restores such fence to substantially the same condition as existed prior to removal.
  - (ii) This Easement is not intended to prohibit, nor does it prohibit Grantor's restoration, replacement or reconstruction of any Permitted Structure (any subsequent restored, replacement or reconstructed structure referred to herein as "Replacement Structure") in the event that such a Permitted Structure is damaged or destroyed, so long as any Replacement Structure meets the following terms and conditions: (1) the Replacement Structure is located in the same footprint as the damaged or destroyed Permitted Structure; (2) the Replacement Structure does not exceed the maximum height of the damaged or destroyed Permitted Structure; and (3) the Replacement Structure is built with the same general materials as utilized in the damaged or destroyed Permitted Structure.
  - (iii) If Grantor proposes to construct or erect a Replacement Structure that fails to meet any of the terms and conditions set forth in 1(c)(ii) or any other Prohibited Structure, a proposed construction plan may be submitted to Grantee for its review and a determination as to whether the proposed Replacement Structure or Prohibited Structure would interfere with the safe and reliable operation or maintenance of Grantee's Facilities within the Easement Area. Grantee's approval of a proposed Replacement Structure or Prohibited Structure under these circumstances will not be unreasonably withheld; and
- (d) locate Grantee's poles and/or towers within the Easement Area; provided, however, that such poles and/or towers shall be located as near as possible to the transmission line depicted on Exhibit A; and
- (e) at any time to cut, trim, remove, destroy or otherwise control any or all trees, bushes, or brush now or hereafter standing or growing upon or within the Easement Area, all at Grantee's sole and absolute discretion; and

- (f) enter upon and cross the Easement Area for the above described purposes on other land(s).
- 2. Ingress and Egress. Grantor grants to Grantee ingress and egress to the Easement Area on, over and across the Property. Grantor shall work in good faith with Grantee to determine access points that are acceptable to both parties. Grantee's right to ingress and egress during the initial construction of the transmission line shall be limited insofar as all access to the Easement Area during the initial construction shall be restricted to the area identified on Exhibit B as "Access During Initial Construction," or to an alternative access point that is mutually agreeable to both parties.

### 3. Repair and Restoration. Grantee shall:

- (a) re-grade, repair and restore, at Grantee's sole expense, as nearly as possible to its former condition, any portions of the Easement Area or Property owned by Grantor damaged by Grantee in the exercise of any of Grantee's rights under this Agreement; and
- (b) repair or replace, at Grantee's sole expense, any actual damage located within the Easement Area or Property, caused by the exercise of any of Grantee's rights under this Agreement. Notwithstanding the foregoing, at no time shall Grantee be responsible for any damage to the extent that such damage results from Grantor's negligence. Upon reasonable notice to Grantee that damage has been sustained, the parties shall work cooperatively to identify the damage and to determine the scope of repair or replacement work.
- 4. Binding/Run With The Land. This conveyance shall be permanent, shall run with the land, and shall be binding upon the parties' successors and assigns.
- 5. Telecommunications Line or Lines. For purposes of this Agreement, the term "Telecommunications Line or Lines" shall be defined as Grantee's internal telecommunications line or lines (and not the telecommunications line of a third party telecommunications provider).
- 6. **Limited Use/Non-Use.** Limited use or non-use of the rights granted herein shall not prevent later use to the full extent herein conveyed.

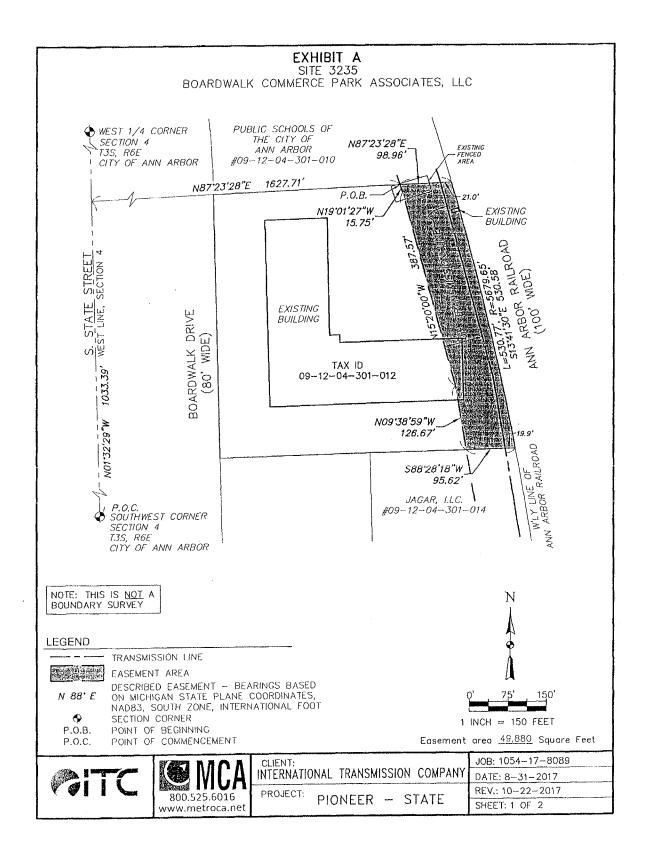
This Easement is exempt from real estate transfer tax pursuant to MCLA 207.505(f) and from State real estate transfer tax pursuant to the provisions of MCLA 207.526(f).

[SIGNATURE(S) ON NEXT PAGE]

### GRANTOR:

		C	- Chaling on this		
day of	Acknowledged before me in, 20, by		ate of Michigan, on this		
day Oi					
			, Notary	Public	
			County,		
		Acting in	County,		
	My Commissio	n Expires			
Drafte	d by:	· Wi	When recorded return to:		

## EXHIBIT "A" SURVEY DRAWING AND LEGAL DESCRIPTIONS



#### **PROPERTY**

(PER WARRANTY DEED, LIBER 5137, PAGE 568, PARCEL I)

GRANTOR'S LAND IS LOCATED WITHIN THE CITY OF ANN ARBOR, SECTION 4, TOWN 3 SOUTH, RANGE 6 EAST, COUNTY OF WASHTENAW, STATE OF MICHIGAN.

COMMENCING AT THE SOUTHWEST CORNER OF SECTION 4, TOWN 3 SOUTH, RANGE 6 EAST, CITY OF ANN ARBOR, WASHTENAW COUNTY, MICHIGAN; THENCE NORTH 87 DEGREES 09 MINUTES 00 SECONDS EAST 1904.44 FEET ALONG THE SOUTH LINE OF SAID SECTION TO A POINT ON THE WESTERLY RIGHT-OF-WAY LINE OF THE ANN ARBOR RAILROAD; THENCE NORTH 08 DEGREES 20 MINUTES 00 SECONDS WEST 220.94 FEET ALONG SAID RIGHT-OF-WAY LINE; THENCE CONTINUING ALONG SAID RIGHT-OF-WAY LINE 298.12 FEET ALONG THE ARC OF A 5679.97 FOOT RADIUS CIRCULAR CURVE TO THE LEFT, THROUGH A CENTRAL ANGLE OF 03 DEGREES 00 MINUTES 26 SECONDS, HAVING A CHORD WHICH BEARS NORTH 09 DEGREES 50 MINUTES 13 SECONDS WEST 298.08 FEET TO THE POINT OF BEGINNING; THENCE SOUTH 88 DEGREES 07 MINUTES 00 SECONDS WEST 571.22 FEET TO A POINT ON THE EASTERLY RIGHT-OF-WAY LINE OF BOARDWALK DRIVE; THENCE NORTH 01 DEGREES 53 MINUTES OO SECONDS WEST 510.00 FEET ALONG SAID RIGHT-OF-WAY LINE; THENCE NORTH 87 DEGREES 01 MINUTES OO SECONDS EAST 459.75 FEET TO A POINT ON THE WESTERLY RIGHT OF WAY LINE OF THE ANN ARBOR RAILROAD; THENCE ALONG SAID RIGHT-OF-WAY LINE 530.88 FEET ALONG THE ARC OF A 5679.97 FOOT RADIUS CIRCULAR CURVE TO THE RIGHT THROUGH A CENTRAL ANGLE OF 05 DEGREES 21 MINUTES 20 SECONDS, HAVING A CHORD WHICH BEARS SOUTH 14 DEGREES 01 MINUTES 05 SECONDS EAST 530.68 FEET TO THE POINT OF BEGINNING. BEING A PART OF THE SOUTHWEST 1/4 OF SECTION 4, TOWN 3 SOUTH, RANGE 6 EAST, CITY OF ANN ARBOR, WASHTENAW COUNTY, MICHIGAN.

COMMONLY KNOWN AS: 2875 BOARDWALK DRIVE TAX ID: 09-12-04-301-012

#### EASEMENT AREA

COMMENCING AT THE SOUTHWEST CORNER OF SECTION 4, TOWN 3 SOUTH, RANGE 6 EAST, CITY OF ANN ARBOR, WASHTENAW COUNTY, MICHIGAN; THENCE NO1'32'29"W 1033.39 FEET ALONG THE WEST LINE OF SAID SECTION 4; THENCE N87'23'28"E 1627.71 FEET TO THE POINT OF BEGINNING; THENCE CONTINUING N87'23'28"E 98.96 FEET; THENCE 530.77 FEET ALONG THE ARC OF A 5679.65 FOOT RADIUS NON-TANGENTIAL CIRCULAR CURVE TO THE RIGHT, HAVING A CHORD WHICH BEARS \$13'41'30"E 530.58 FEET ALONG THE WESTERLY LINE OF THE ANN ARBOR RAILROAD (100 FEET WIDE); THENCE SOUTH 88'28'18"W 95.62 FEET; THENCE N09'38'59"W 126.67 FEET; THENCE N15'20'00"W 387.57 FEET; THENCE N19'01'27"W 15.75 FEET TO THE POINT OF BEGINNING.





CLIENT: INTERNATIONAL TRANSMISSION COMPANY

PROJECT: PIONE


PIONEER - STATE

JOB: 1054-17-8089

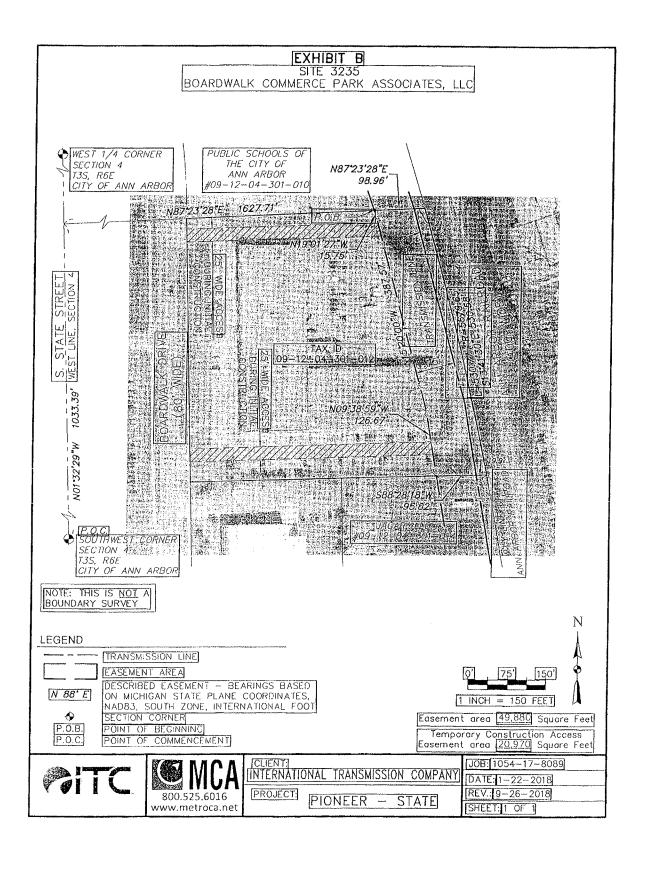
DATE: 8-31-2017

REV.: 10-22-2017

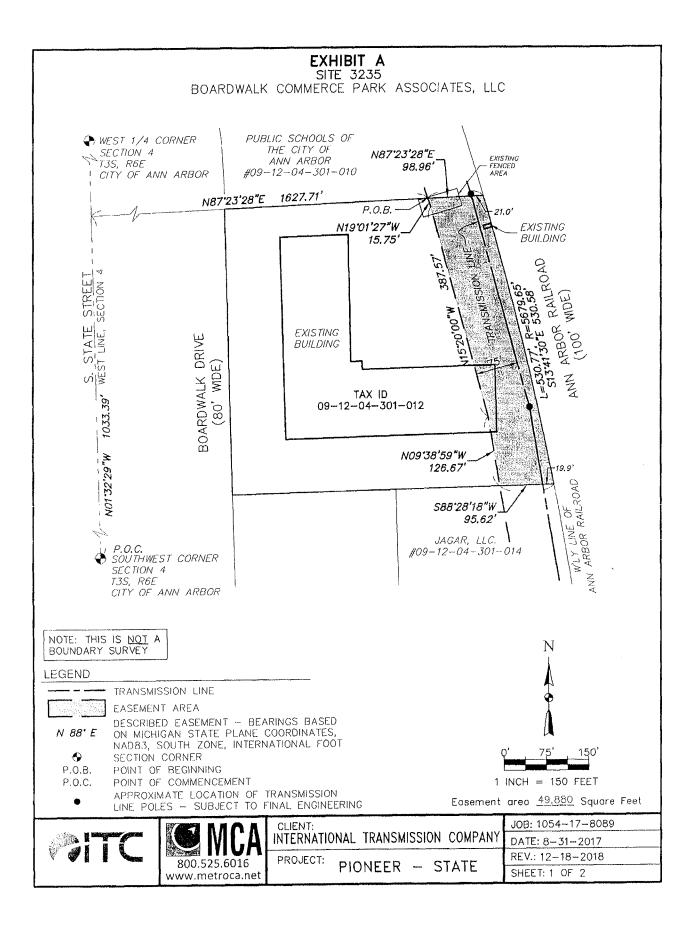
SHEET: 2 OF 2



## EXHIBIT "B" ACCESS DURING INITIAL CONSTRUCTION



## EXHIBIT 2 TO STIPULATED ORDER WAIVING NECESSITY, CONFIRMING TITLE, TRANSFERRING POSSESSION, ORDERING PAYMENT OF JUST COMPENSATION, AND FOR OTHER RELIEF



#### **PROPERTY**

(PER WARRANTY DEED, LIBER 5137, PAGE 568, PARCEL I)

GRANTOR'S LAND IS LOCATED WITHIN THE CITY OF ANN ARBOR, SECTION 4, TOWN 3 SOUTH, RANGE 6 EAST, COUNTY OF WASHTENAW, STATE OF MICHIGAN.

COMMENCING AT THE SOUTHWEST CORNER OF SECTION 4, TOWN 3 SOUTH, RANGE 6 EAST, CITY OF ANN ARBOR, WASHTENAW COUNTY, MICHIGAN; THENCE NORTH 87 DEGREES 09 MINUTES 00 SECONDS EAST 1904.44 FEET ALONG THE SOUTH LINE OF SAID SECTION TO A POINT ON THE WESTERLY RIGHT-OF-WAY LINE OF THE ANN ARBOR RAILROAD; THENCE NORTH 08 DEGREES 20 MINUTES 00 SECONDS WEST 220.94 FEET ALONG SAID RIGHT-OF-WAY LINE; THENCE CONTINUING ALONG SAID RIGHT-OF-WAY LINE 298.12 FEET ALONG THE ARC OF A 5679.97 FOOT RADIUS CIRCULAR CURVE TO THE LEFT, THROUGH A CENTRAL ANGLE OF 03 DEGREES 00 MINUTES 26 SECONDS, HAVING A CHORD WHICH BEARS NORTH 09 DEGREES 50 MINUTES 13 SECONDS WEST 298.08 FEET TO THE POINT OF BEGINNING; THENCE SOUTH 88 DEGREES 07 MINUTES 00 SECONDS WEST 571.22 FEET TO A POINT ON THE EASTERLY RIGHT-OF-WAY LINE OF BOARDWALK DRIVE; THENCE NORTH 01 DEGREES 53 MINUTES 00 SECONDS WEST 510.00 FEET ALONG SAID RIGHT-OF-WAY LINE; THENCE NORTH 87 DECREES 01 MINUTES 00 SECONDS EAST 459.75 FEET TO A POINT ON THE WESTERLY RIGHT OF WAY LINE OF THE ANN ARBOR RAILROAD; THENCE ALONG SAID RIGHT-OF-WAY LINE 530.88 FEET ALONG THE ARC OF A 5679.97 FOOT RADIUS CIRCULAR CURVE TO THE RIGHT THROUGH A CENTRAL ANGLE OF 05 DEGREES 21 MINUTES 20 SECONDS, HAVING A CHORD WHICH BEARS SOUTH 14 DEGREES 01 MINUTES 05 SECONDS EAST 530.68 FEET TO THE POINT OF BEGINNING BEING A PART OF THE SOUTHWEST 1/4 OF SECTION 4, TOWN 3 SOUTH, RANGE 6 EAST, CITY OF ANN ARBOR, WASHTENAW COUNTY, MICHIGAN.

COMMONLY KNOWN AS: 2875 BOARDWALK DRIVE TAX ID: 09-12-04-301-012

#### FASEMENT AREA

COMMENCING AT THE SOUTHWEST CORNER OF SECTION 4, TOWN 3 SOUTH, RANGE 6 EAST, CITY OF ANN ARBOR, WASHTENAW COUNTY, MICHIGAN; THENCE NO1'32'29"W 1033.39 FEET ALONG THE WEST LINE OF SAID SECTION 4; THENCE N87'23'28"E 1627.71 FEET TO THE POINT OF BEGINNING; THENCE CONTINUING N87'23'28"E 98.96 FEET; THENCE 530.77 FEET ALONG THE ARC OF A 5679.65 FOOT RADIUS NON-TANGENTIAL CIRCULAR CURVE TO THE RIGHT, HAVING A CHORD WHICH BEARS S13'41'30"E 530.58 FEET ALONG THE WESTERLY LINE OF THE ANN ARBOR RAILROAD (100 FEET WIDE); THENCE SOUTH 88'28'18"W 95.62 FEET; THENCE N09'38'59"W 126.67 FEET; THENCE N15'20'00"W 387.57 FEET; THENCE N19'01'27"W 15.75 FEET TO THE POINT OF BEGINNING.





CLIENT: INTERNATIONAL TRANSMISSION COMPANY

PROJECT:

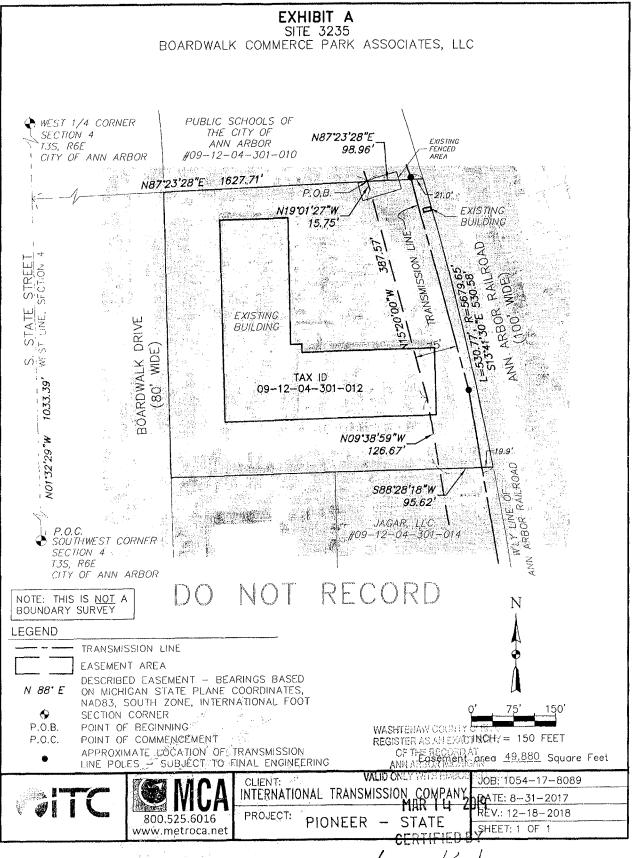
PIONEER - STATE

JOB: 1054-17-8089

DATE: 8-31-2017

REV.: 12-18-2018

SHEET: 2 OF 2



Laure Kaferdan

## EXHIBIT G

### THE UNIFORM CONDEMNATION PROCEDURES ACT (EXCERPT) Act 87 of 1980

- 213.54 Payment of just compensation for property if practical value or utility of remainder destroyed; zoning variance; entry upon property; purpose; notice; restitution for actual damages; "actual damage" defined; civil action for order permitting entry; contents of complaint; granting limited license for entry; terms; manner of entry under subsection (3); "environmental inspection" defined.
- Sec. 4. (1) If the acquisition of a portion of a parcel of property actually needed by an agency would destroy the practical value or utility of the remainder of that parcel, the agency shall pay just compensation for the whole parcel. The agency may elect whether to receive title and possession of the remainder of the parcel. The question as to whether the practical value or utility of the remainder of the parcel of property is in fact destroyed shall be determined by the court or jury and incorporated in its verdict.
- (2) If the acquisition of a portion of a parcel of property actually needed by an agency would leave the remainder of the parcel in nonconformity with a zoning ordinance, the agency, before or after acquisition, may apply for a zoning variance for the remainder of the parcel. In determining whether to grant the zoning variance, the governmental entity having jurisdiction to grant the variance shall consider the potential benefits of the public use for which the property would be acquired, in addition to those criteria applicable under the relevant zoning statute, ordinance, or regulation. The agency must actually acquire the portion of the parcel of property for the proposed public use for the zoning variance to become effective for the remainder. If a variance is granted under this subsection, the property shall be considered by the governmental entity to be in conformity with the zoning ordinance for all future uses with respect to the nonconformity for which that variance was granted. However, if the property was also nonconforming for other reasons, the grant of that variance has no effect on the status of those other preexisting nonconformities. An owner shall not increase the nonconformity for which a variance is granted under this section without the consent of the governmental entity. An agency has the same right to appeal action on a zoning variance as would a property owner seeking a zoning variance. This section does not deprive a governmental entity of its discretion to grant or deny a variance.
- (3) An agency or an agent or employee of an agency may enter upon property before filing an action for the purpose of making surveys, measurements, examinations, tests, soundings, and borings; taking photographs or samplings; appraising the property; conducting an environmental inspection; conducting archaeological studies pursuant to section 106 of title I of the national historic preservation act, Public Law 89-665, 16 U.S.C. 470f; or determining whether the property is suitable to take for public purposes. The entry may be made upon reasonable notice to the owner and at reasonable hours. An entry made pursuant to this subsection shall not be construed as a taking. The owner or his or her representative shall be given a reasonable opportunity to accompany the agency's agent or employee during the entry upon the property. The agency shall make restitution for actual damage resulting from the entry, which may be recovered by special motion before the court or by separate action if an action for condemnation has not been filed. The term "actual damage" as used in this subsection does not include, and an agency shall not make restitution for, response activity, as defined in section 20101 of part 201 (environmental remediation) of the natural resources and environmental protection act, Act No. 451 of the Public Acts of 1994, being section 324.20101 of the Michigan Compiled Laws, or diminution in the value or utility of a parcel that is caused by the discovery of information as the result of a survey, an appraisal, a measurement, photography, or an environmental inspection made pursuant to this section.
- (4) If reasonable efforts to enter under subsection (3) have been obstructed or denied, the agency may commence a civil action in the circuit court in the county in which the property or any part of the property is located for an order permitting entry. The complaint shall state the facts making the entry necessary, the date on which entry is sought, and the duration and the method proposed for protecting the defendant against damage. The court may grant a limited license for entry upon such terms as justice and equity require, including the following:
  - (a) A description of the purpose of the entry.
  - (b) The scope of activities that are permitted.
  - (c) The terms and conditions of the entry with respect to the time, place, and manner of the entry.
- (5) An entry made under subsection (3) or (4) shall be made in a manner that minimizes any damage to the property and any hardship, burden, or damage to a person in lawful possession of the property.
- (6) As used in this section, "environmental inspection" means the testing or inspection including the taking of samples of the soil, groundwater, structures, or other materials or substances in, on, or under the property for the purpose of determining whether chemical, bacteriological, radioactive, or other environmental Rendered Thursday, June 20, 2019

  Page 1

  Michigan Compiled Laws Complete Through PA 25 of 2019

contamination exists and, if it exists, the nature and extent of the contamination.

**History:** 1980, Act 87, Imd. Eff. Apr. 8, 1980;—Am. 1988, Act 189, Eff. July 1, 1988;—Am. 1996, Act 58, Imd. Eff. Feb. 26, 1996; —Am. 1996, Act 474, Imd. Eff. Dec. 26, 1996.

# EXHIBIT H

