# **PEOPLE FRIENDLY STREETS**

First & Ashley Project / William Street Bikeway / Huron Street Design













#### On a Mission to Strengthen Downtown Ann Arbor

The mission of the Ann Arbor Downtown Development Authority (DDA) is to undertake public improvements that have the greatest impact in strengthening the downtown area and attracting new private investments.

Streets are *the primary* public-space in the downtown and the means by which we connect with local destinations for exchange; including: shops, cultural centers, people, events, retail spaces, jobs, and ideas.



#### Streets are PLACES and CORRIDORS



# Acknowledge the land use context. *Streets are places.*

## Not all streets can support all modes of travel equally.

## Emphasize safety for all modes of travel to create safe and comfortable networks for movement.







#### IMPROVE SAFETY AND COMFORT

A safe and comfortable street for everyone for all modes of travel.

#### PROMOTE GREEN DESIGN

Improves the city's sustainability by encouraging active transportation, using resources efficiently, and using practices that protect air and water quality.



#### STRENGTHEN BUSINESSES

Streets designed to increase access to local businesses while supporting commercial operations.



#### INCREASE ACCESS & CONNECTIVITY

Connects people to where they want to go and makes it easy to get there by foot, bike, car and bus. Designed to encourage people to connect to each other and the community around them.



#### DESIGN RESPONSIBLY

Keeps people in mind throughout the process. Design streets that make the best use of public dollars for the benefit of all.



#### CELEBRATE CIVIC LIFE & ACTIVITY

Streets that are fun and interesting and celebrate the character of downtown. They invite you to linger, to talk to your neighbors and to shop.



# EOPLE-FRIENDLY STREETS Will ...



#### **IMPROVE SAFETY AND COMFORT**


A safe and comfortable street for everyone for all modes of travel.

## VISION ZERO INITIATIVE

No loss of life is acceptable.

## **City council resolution of support for the Vision Zero** initiative in 2017

- Whereas, City Council has adopted a Vision Zero policy, which prioritizes human lives above all other considerations, including motor vehicle travel time; and
- Whereas, Vision Zero seeks to minimize consequences of inevitable human errors in the transportation system;



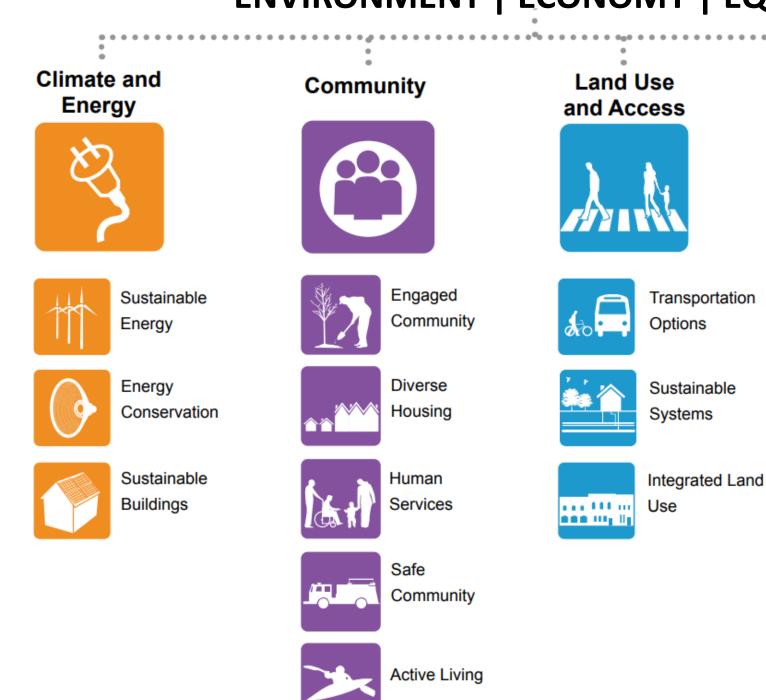
### Key Concepts: Ann Arbor Sustainability Framework

## **Ann Arbor Sustainability** Framework

- Combined goals from over 20 citywide planning documents.
- Central part of the city's master plan
- Reflection of *community values*

## **Streets directly relate to** many goals:

- Economic vitality
- Energy conservation
- Safe community
- Active living
- Transportation options
- Integrated land use
- Clean air & water
- Responsible resource use





Economic Vitality

## ENVIRONMENT | ECONOMY | EQUITY



Resource

Management

Healthy Ecosystems

Clean Air and

Water



Responsible Resource Use



Local Food

#### **People-Friendly Street Projects**

ALLEN VILLEN

minimi

......

.......

HUIRE

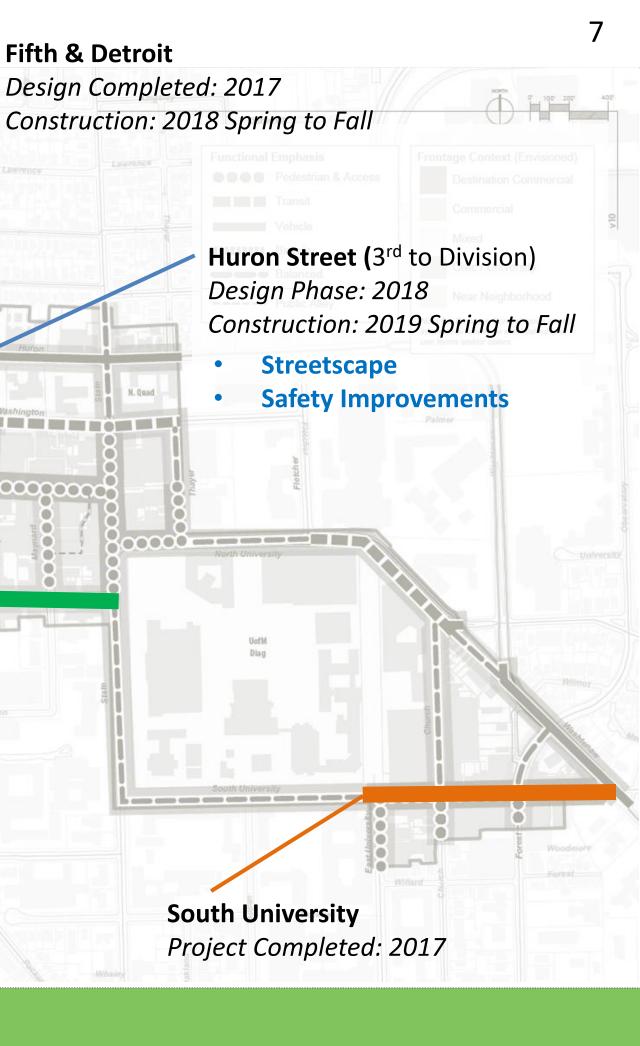
**First & Ashley Project** Design & Feasibility Phase: 2018 Engineering: 2019 Construction: 2020

- **Two-Way Restoration**
- **Protected bikeway**
- **Safety Improvements**

William Street Bikeway

Design & Feasibility Phase: 2018 Engineering: 2019 Construction: 2020

- **Protected bikeway**
- **Safety Improvements**



**Fifth & Detroit** 

High Schoo



ANN ARBOR DDA | People-Friendly Streets

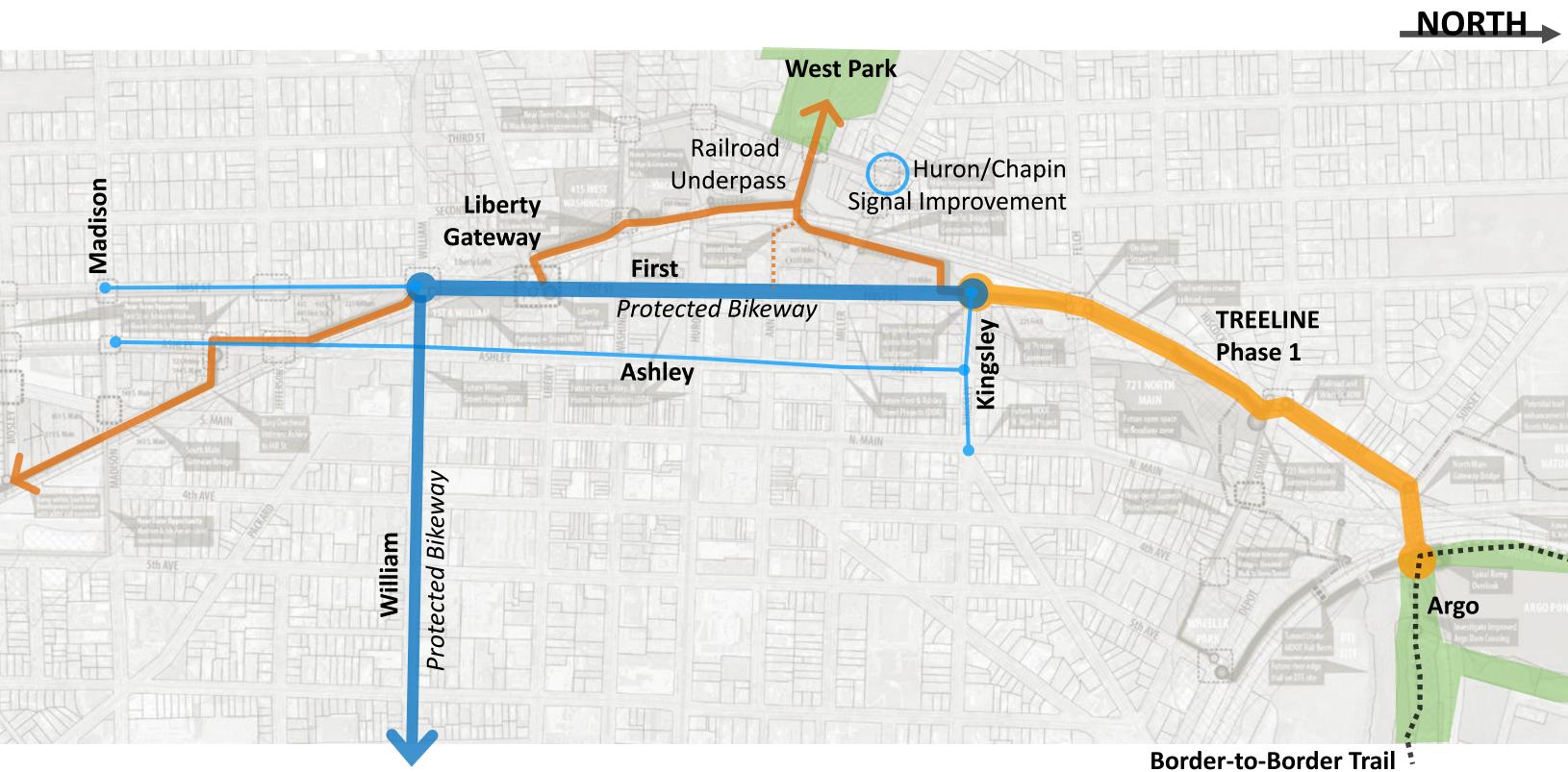
#### Key Concepts: Recreation Opportunities

**Treeline Trail Master Plan:** First & Ashley projects identified as coordinating projects with opportunity to implement near-term and long-term elements of the Treeline.



#### Key Concepts: Recreation Opportunities

Protected bikeways on First & Ashley advance implementation of the Treeline and build **low stress** connections to the Treeline Trail.



### Key Concepts: Sustainable / Green Street Design

#### 1. Street Trees that will thrive!

- Micro-climate
- **Stormwater**
- Aesthetics + pedestrian comfort
- Shade and energy conservation
- 2. LED & Dark Skies compliant light fixtures.

#### 3. Stormwater Management

- Allen Creek Stormwater Fund alignment for infiltration improvements on First, Ashley, & William Streets.
- Partnering with City on ulletstormwater improvements.



Large Trees with geo-engineered growing zone (example from Huron Street Project)





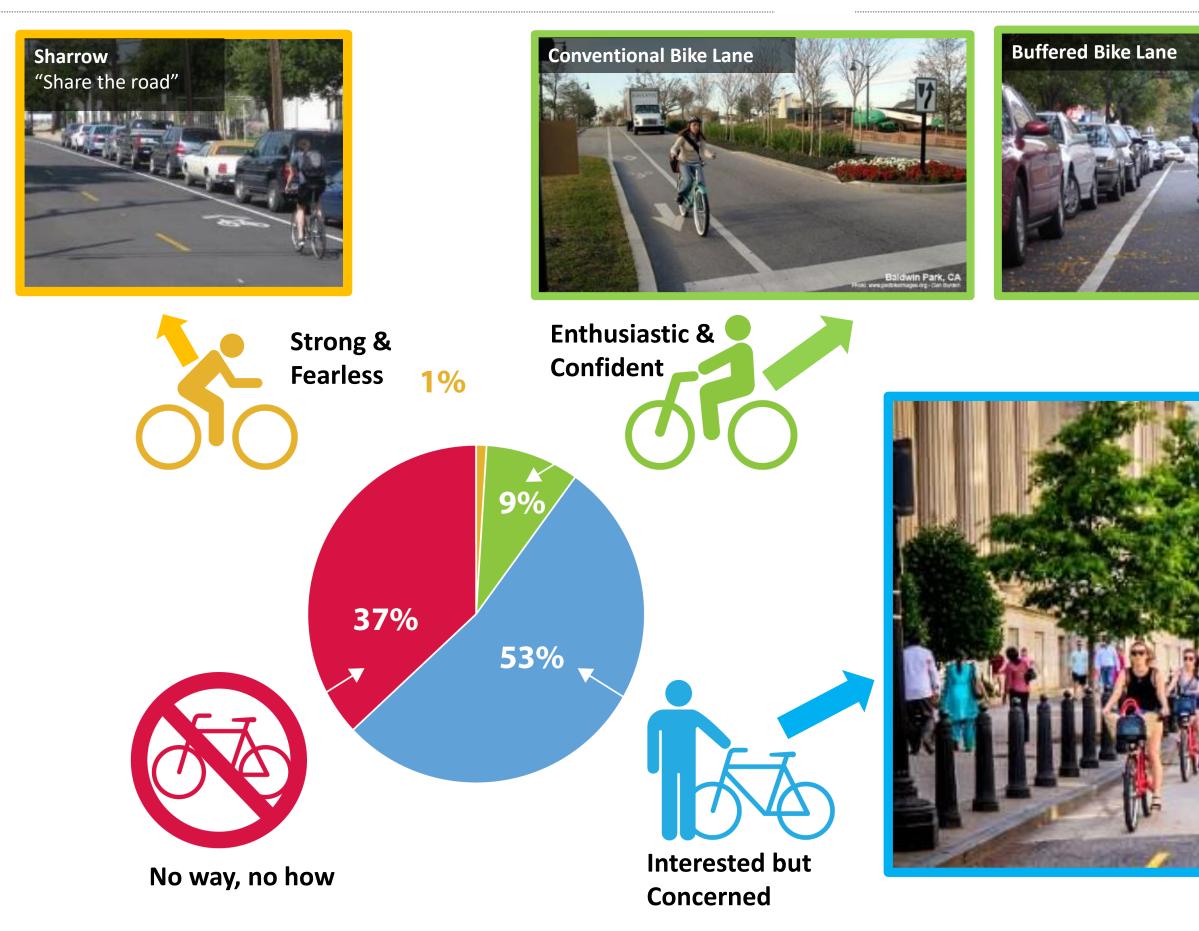
Urban infiltration planters







### Key Concepts: Bicycle Level of Stress & Active Transportation







- Protected bike lanes = Safer for more users:
  - Provides physical separation between bike and vehicle lanes (e.g. flex-posts, medians, parked cars).
  - -Can be one-directional or bi-directional
  - Provides legitimacy to cyclists using streets
  - Provides fewer conflicts with motorists and pedestrians.
  - Increases retail/food sales (New York City and Toronto)
  - –Increase in cycling!



### Key Concepts: Two-Way Street Restoration on First and Ashley

## • Benefits:

- -**Direct routing** for motorists, cyclists, and transit riders
- **–Revitalization** and place-making
- -Better image do-not-enter signs, place vs thoroughfare
- -Increased access to businesses
- -Respects **historic intent**: better social & economic exchange
- -**Redundancy** for events, parades, maintenance, emergencies...
- -Easier way-finding and tourism
- -Easier Enforcement less speeding, reckless driving, weaving, wrong-way travel





### Key Concepts: Safety

- **Critical goal** within community
- Every trip is a **pedestrian trip** at some point
- **Reduced speeding** on two-way streets
- Slower speeds

## *–reduce*:

Number of crashes

Number of injuries & fatalities

Noise, accelerating, deceleration

Stopping distances

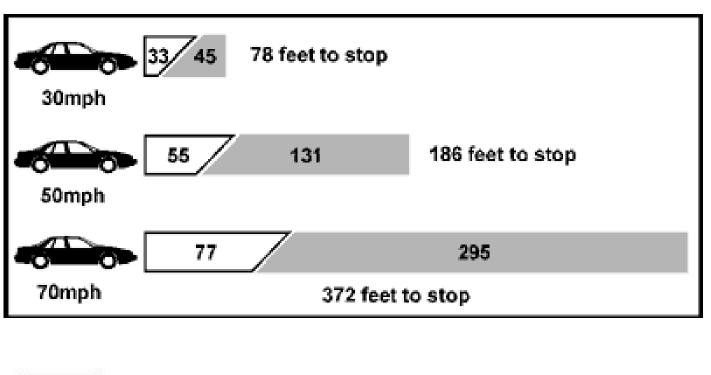
## -increase:

comfort for customers, residents, & employees

comfort cyclists & pedestrians

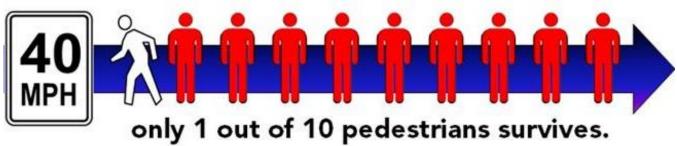
## *–eliminate*:

"double threat" of two lanes in one direction weaving











#### Huron Street: Third Street to Division

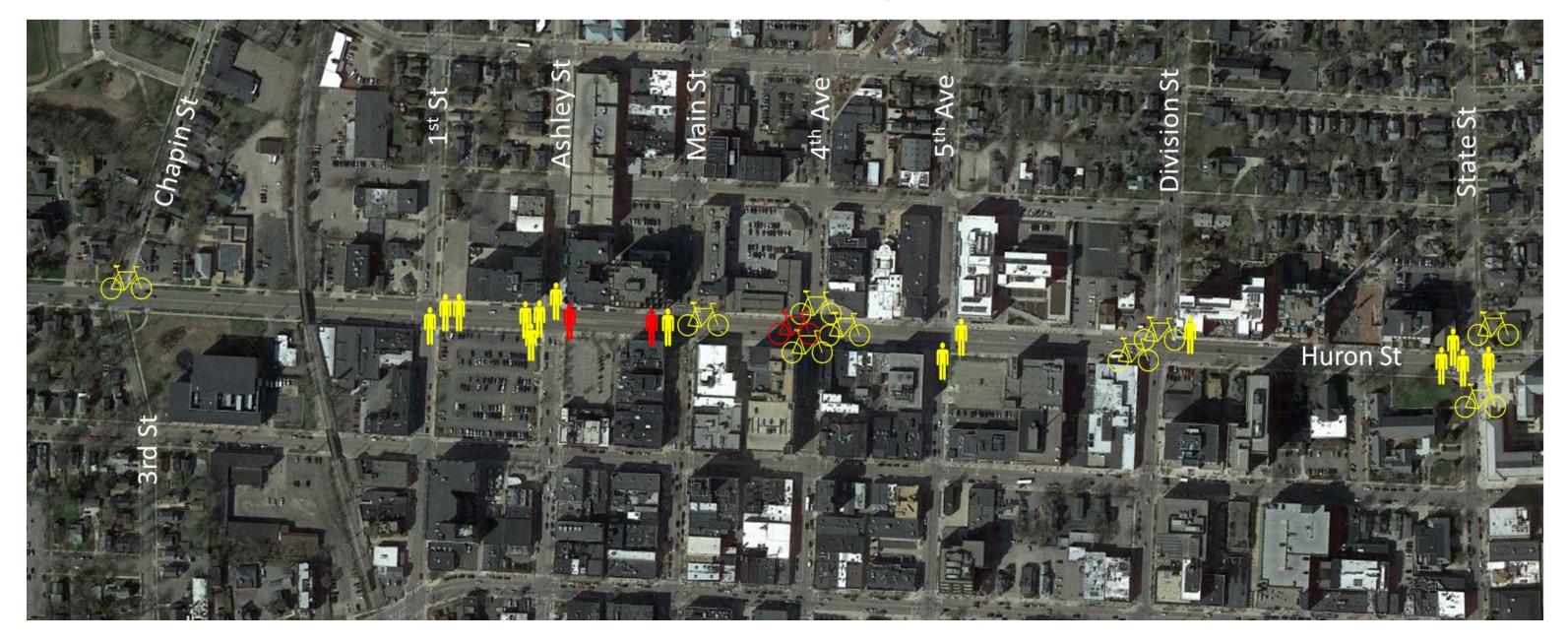


#### **Huron Street**

• A vehicle emphasis corridor **but...** 

... Still needs to be comfortable and <u>safe</u> for all users!

#### Pedestrian/Bike related crashes by location 2013-2016



ANN ARBOR DDA | People-Friendly Streets

### Huron Street: **Design Objectives**

- 1. Seek **transformational change** for the corridor
- 2. Provide **protection and greater comfort** for pedestrians
- 3. Increase safety for all users
- 4. Develop an **adaptable design** for future street use patterns
- 5. Reduce **vehicular speeds** (and improve safety!)
- 6. Improve street for **transit user comfort** and function
- 7. Add more green and be sustainable!



### Huron Street: Safety Improvements & Operational Changes to the Street


- On-street parking (except during rush hour) to 1. buffer sidewalk (reduces vehicle crashes by 29%)
- "No turn on red" along corridor to reduce 2. crosswalk encroachment (reduces all crashes by 3%)
- 3. Permitted/protected left signal at Fifth Ave (reduces crashes by 14%)
- Optimize signal timings for pedestrians (longer 4. crossing times, leading pedestrian interval) (reduces vehicle/ped crashes by 59%)
- 5. Full traffic signal at Chapin/Third



### Vehicle Traffic Outcomes:

Travel time decreases slightly along the corridor during the AM/PM rush hour. Slight increase in travel time (~15 seconds per block) during non-rush hour parking.

#### Huron Street: Chapin and Third Street Signalization



VIDEO 9: Vehicles stop in crosswalk and ignore solid red signal

#### Huron Street: Chapin and Third Street Signalization



VIDEO 7: YMCA groups uses HAWK signal, truck runs solid red signal, and kids must run to cross Huron

Promoting a subtle, but important, shift:

Huron as a parking street, which is managed to accommodate peak traffic demand.



## **Richmond VA- Main Street**

- 4 lane street, 2 mile segment
- Parking available 9:00 am to 4:00 pm

## Washington DC- 14<sup>th</sup> Street

- 6 lane street, 1.5 mile segment
- Parking available between 9:00 am and 4:00 pm

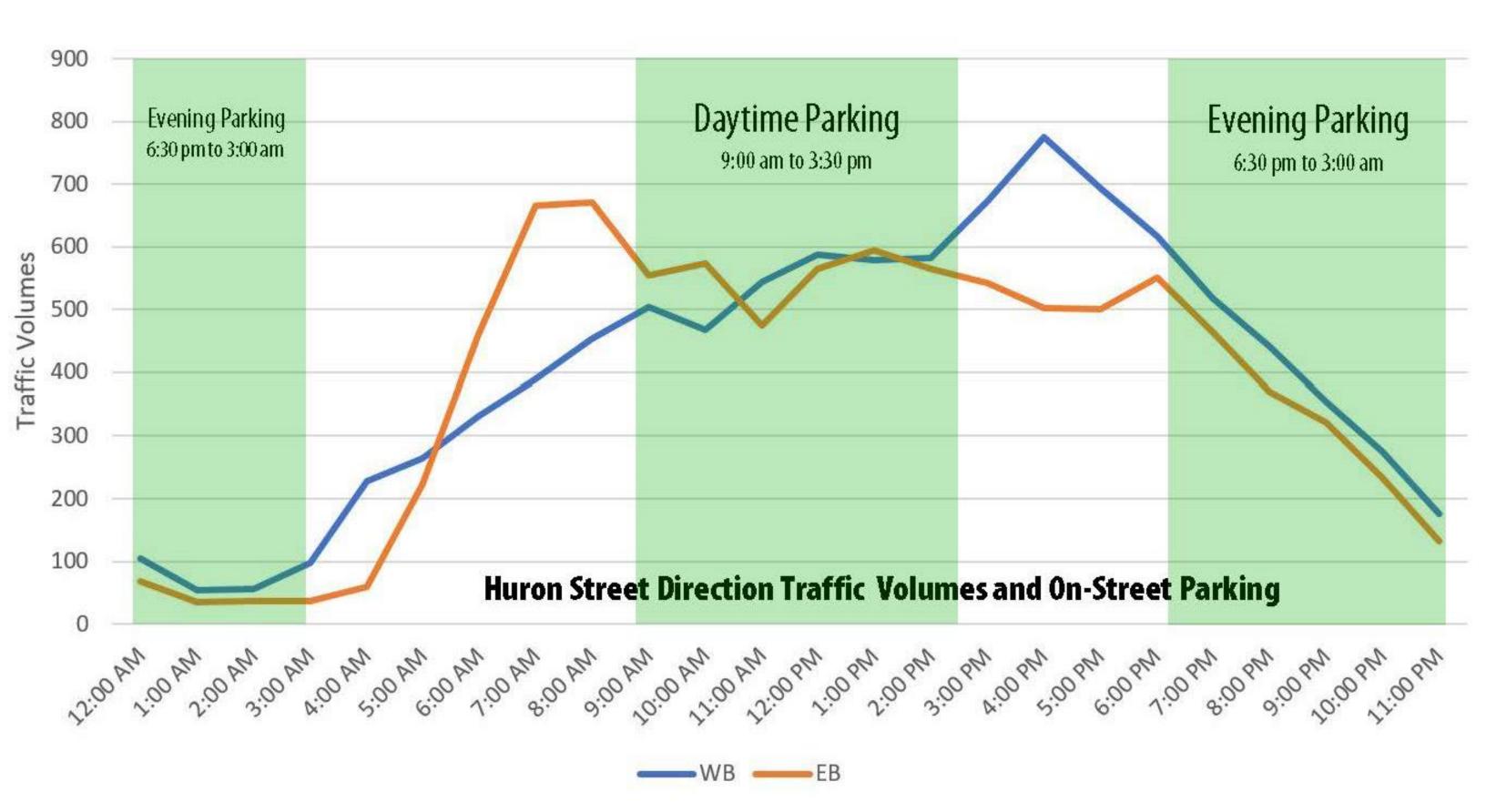
## Miami FL- Miami Avenue

- 4 lane street, 2 mile segment
- Parking available 9:00 am to 4:00 pm

## **OUTCOMES from case studies**

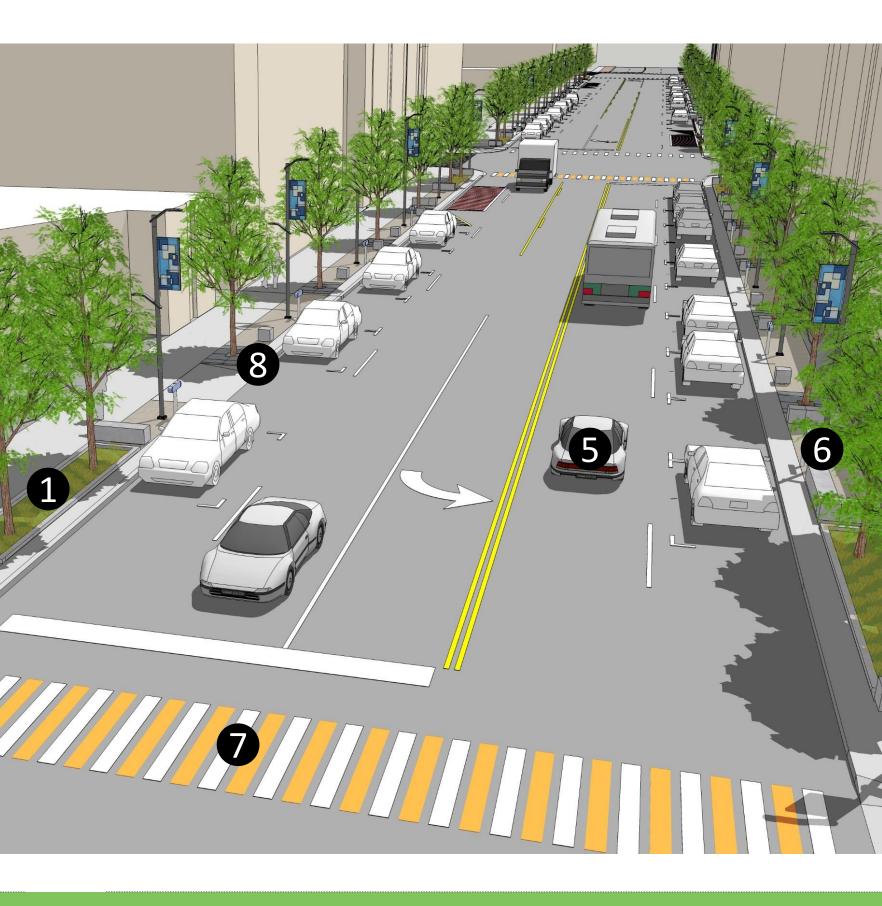
- Enforcement & monitoring
- *Long-term acceptance*
- Increases pedestrian activity
- Parking is utilized
- Minimal traffic impacts
- *Increases development investment*

#### Huron Street: Non-Rush Hour Parking – Traffic Counts




#### Huron Street: Design Concept

- Curbed planters with trees at block ends
- Seat walls (at corners) and seat "cubes" midblock (to provide physical barriers)
- Gateway elements / markers at key corners`
- 4. Bump-outs on cross-streets
- 5. Parking / loading / transit in outside lanes (non-rush hour)
- 6. Multi-level lighting
- 7. High visibility crosswalks
- 8. Porous paving



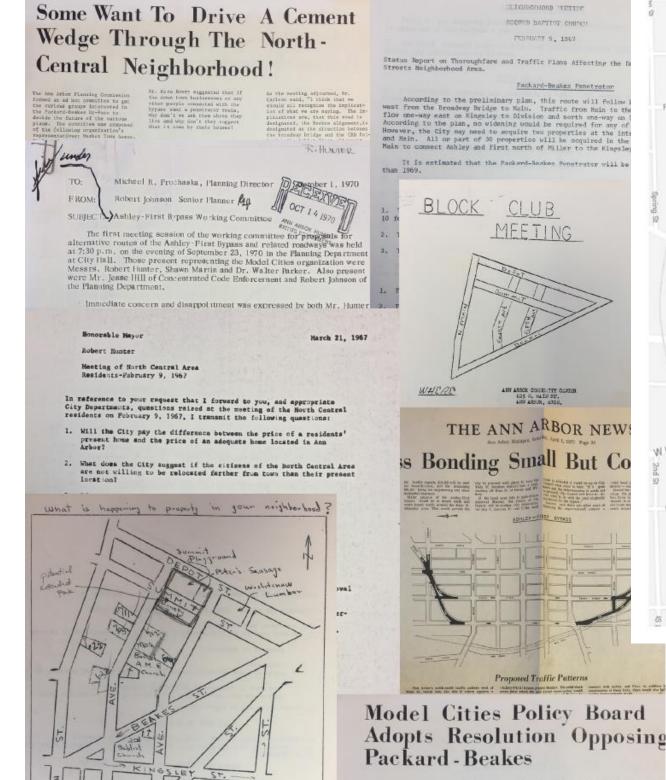
## PEOPLE-FRIENDLY STREETS FIRST & ASHLEY PROJECT & WILLIAM STREET BIKEWAY



 First & Ashley were made into a one-way pair in the 1960's as part of a partially completed downtown "bypass".

### **Corridor Problems:**

- Safety concerns for all users
- Uncomfortable for cycling and walking
- Excessive travel speeds
- Confusing way-finding
- Reduced business access
- Diminished street character





## **Combined Project Goals**

## Improve Safety and Comfort

- Improve safety and comfort for <u>all</u> street users
- Emphasize protection for vulnerable users
- Advance the **Vision Zero** objectives

## Strengthen Businesses

- Supports business access & visibility
- Be a catalyst for encouraging reinvestment and vitality

## Increase Connections

- Make the streets easier to navigate.
- Enhance the **bike network**
- Support existing and future transit service
- Advance implementation of the Treeline Urban Trail

## • Promote Green Design & Sustainability

- Incorporate stormwater management
- Improve **public health** through supporting active transportation

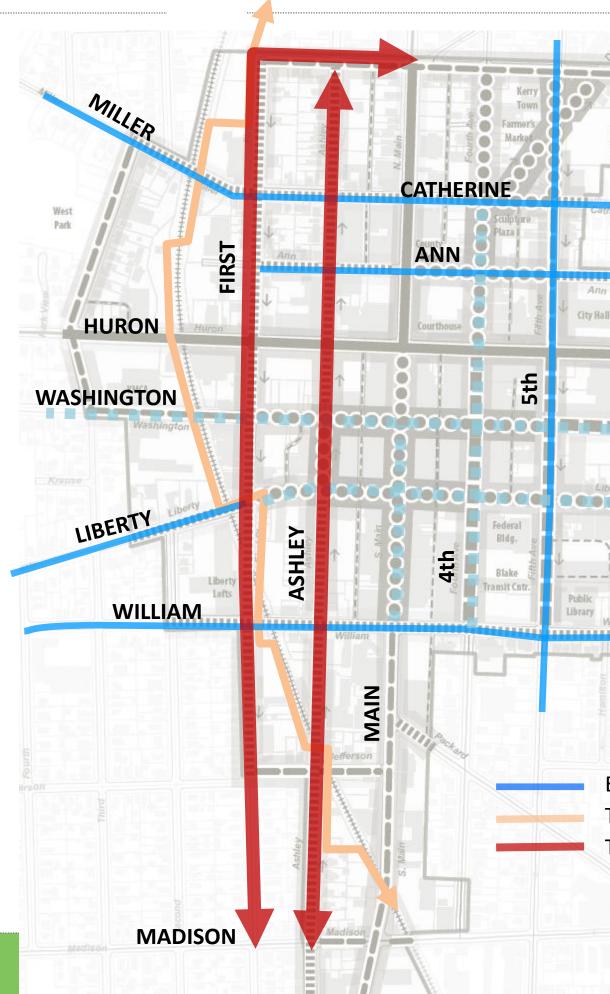


### **Design Direction:** Two-Way Travel on First & Ashley

Based on existing and projected traffic volumes, the two-way restoration is feasible.

#### **STREET CONFIGURATION:**

- 1. Generally travel lane in each direction on Ashley & First
- Includes two-way travel on Kingsley from First Street to the North Main Intersection.

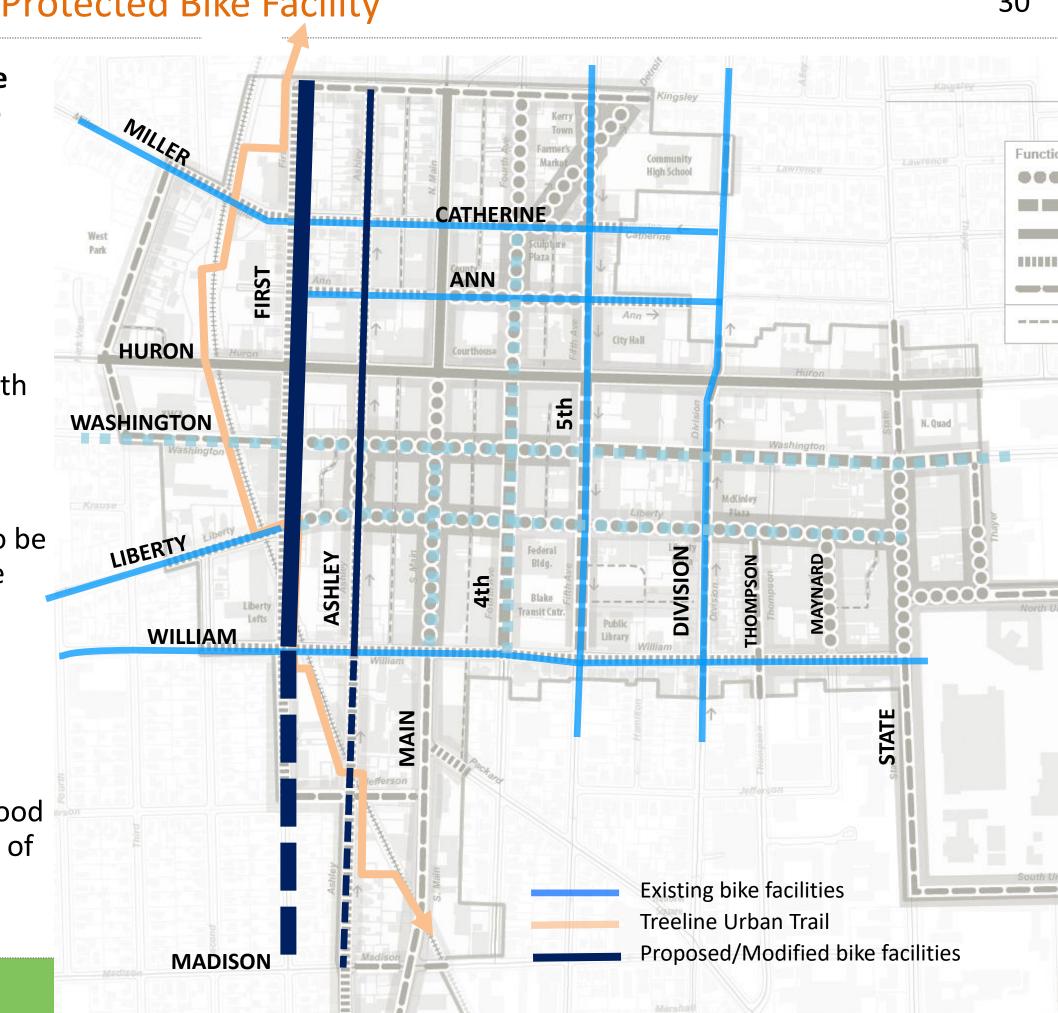


Function ommunit High School ... 1 ..... N. Quad McKinley DIVISION NOSYMOH-MAYNARD STATE Existing bike facilities **Treeline Urban Trail** Two-way restoration

### **Design Direction:** First & Ashley Protected Bike Facility

Two-way protected bicycle facility on the **EAST** side of First Street from Kingsley to William.

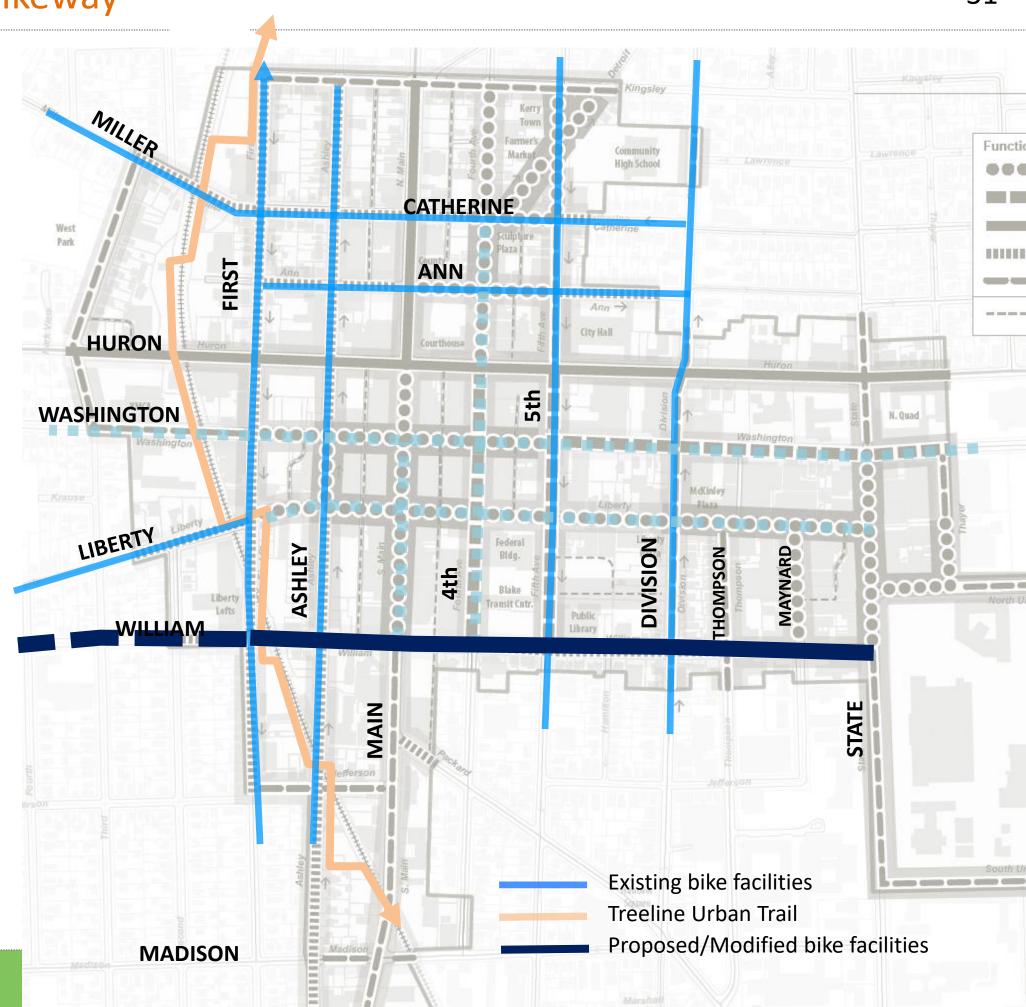
- Parking and loading preserved and 1. improved on west side of First Street.
- Parking and loading preserved, 2. reconfigured, and/or expanded on both sides of Ashley.
- Bicycle access lanes and/or enhance 3. sharrows (share the road markings) to be used on Ashley to continue to provide bicycle service.
- Connection to the Treeline Trail at 4. Kingsley.
- Potential to transition to a neighborhood 5. street with advisory bikes lanes south of William on First and Ashley streets. Exploring other alternatives as well.



### **Design Direction:** William Street Bikeway

Two-way protected bicycle facility from First Street to State Street on <u>NORTH</u> side of William.

- Travel lanes configured typically with with one travel lane in each direction. Left turn lanes preserved between Main & 4<sup>th</sup> Ave.
- 2. Parking and loading maintained on one side of the street and removed on the other. Some blocks gain parking.
- Transition to neighborhood street with advisory bikes lanes west of First Street.
- 4. William Street identified as a candidate for protected bike lanes



### **Design Direction:** Typical Bikeway Design



2018.02.13

### Safety Analysis

#### Historic crash data trends for latest 5 years (2013 - 2017)

#### Total of 650 crashes on study corridors

- 15% resulted in injury
- 43 involved vulnerable users (7% of crashes)
- 91% of vulnerable user crashes resulted in reported injury – 40% of overall injuries
- Disproportionally injured
- Does not include *near misses*

#### Angle/Sideswipe are most common vehicle crashes

- 54% on First Street
- 58% on Ashley Street
- 64% on William Street

This crash type is common with multi-lane roadways

#### Ann Arbor has Vision Zero goal by 2025



## Highest vulnerable user crash locations:

•

•

- First at Huron 5 crashes
  - First at Miller 3 crashes
  - Ashley at Huron 3 crashes
  - Ashley at William 2 crashes
  - William at Fourth 2 crashes
- William at Division 2 crashes



FIRST, ASHLEY, & WILLIAM STREETS Ann Arbor, MI


High

AMOUNT OF CRASHES [2013 - 2017]

- Restrict parking near intersections to increase visibility between turning vehicles, pedestrians, and bicyclists. (56% reduction in fatal crashes)
- Use bump outs to "daylight" corners and increase visibility. (33% crash reduction, 40%) increase in yield rates for pedestrians at crossing)
- Installation of colored bicycle lanes at intersections. (39% reduction of vehicle-bicycle crashes at intersections)
- Provide separated bicycle lanes. (35% reduction for vehicle-bicycle crashes; 59% reduction • for vehicle-bicycle injury rates)
- Add Leading Pedestrian Intervals to signalized intersections. (59% reduction for vehiclepedestrian crashes – and would benefit cyclists using leading pedestrian signal)
- Reduce number of travel lanes. (29% reduction for all crash types when converting from 4lanes to 2-lanes)

#### **Pedestrian Environment**

Removal of the "double threat"



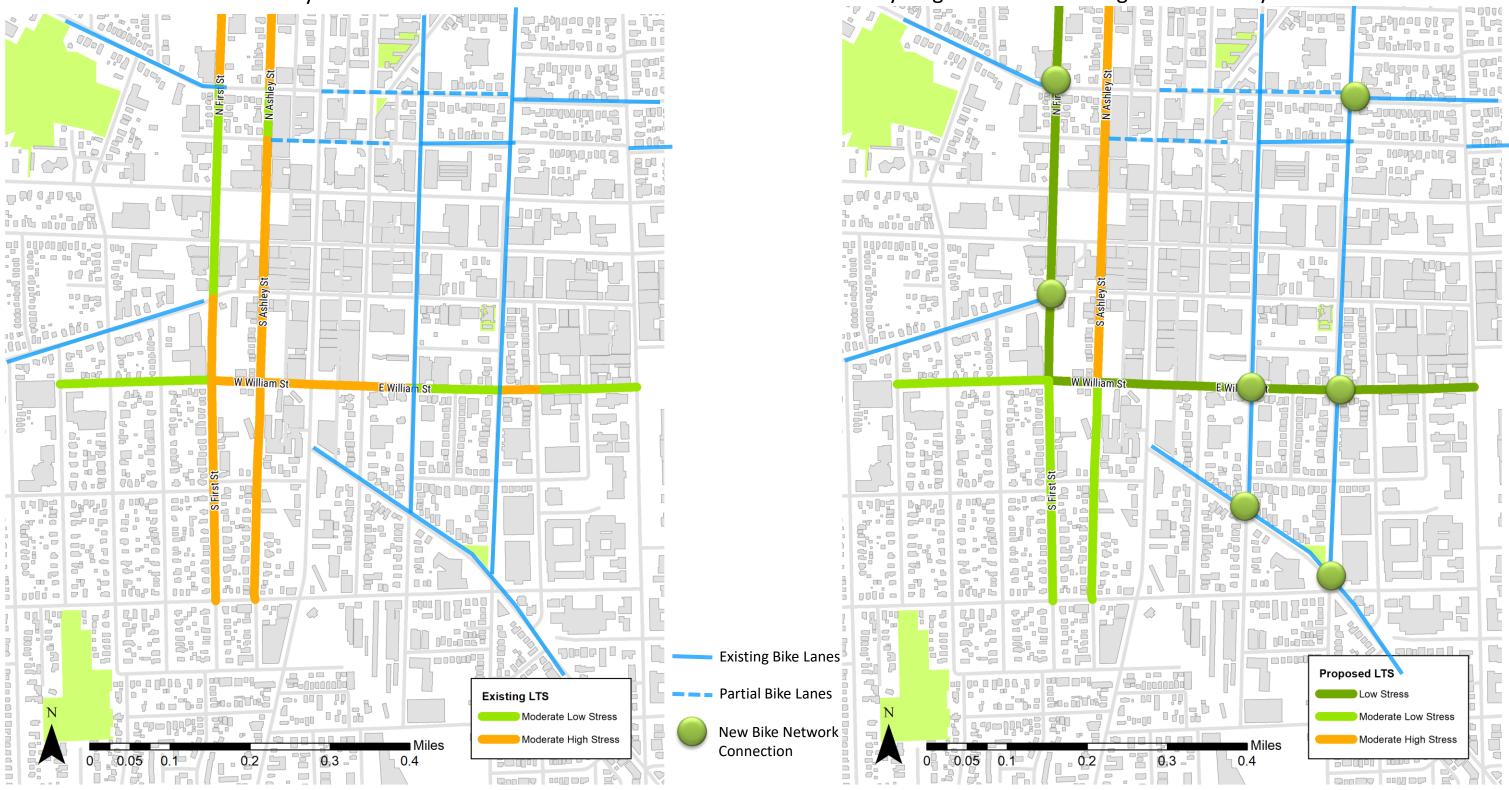
Source: FHWA

Qualitatively, pedestrians will enjoy a better walking experience with anticipated slower vehicular speeds, as well as being protected by bicycle facility Sidewalk bicycle riding will reduce with the presence of enhanced bicycle facilities on-street



### Safety Outcomes: Bicycle Level of Stress & Active Transportation

- Existing captures 9-16% of population with LTS 3
- Gaps in the low stress network discourage interested riders
- One-way travel requires riders to circulate the study area to reach destinations on 1<sup>st</sup> and Ashley



the corridors

## Proposed captures 100% of interested population Improvements in LTS level are experienced or maintained throughout

#### Two-way travel is now available to riders, especially valuable for bicycling destinations along 1<sup>st</sup> and Ashley

#### Vehicle Patterns: Travel Time

• Traffic analysis modeled existing traffic patterns and predicted future patterns based on the proposed design direction.

- - hour
- Average delay for any vehicle is 7 seconds
  - vehicles in the evening peak hour

• AM Peak Hour

Street	Existing	Proposed	Change
First	2.1 minutes	2.5 minutes	24 seconds
Ashley	2.8 minutes	3.4 minutes	36 seconds
William	2.6 minutes	2.5 minutes	Negligible

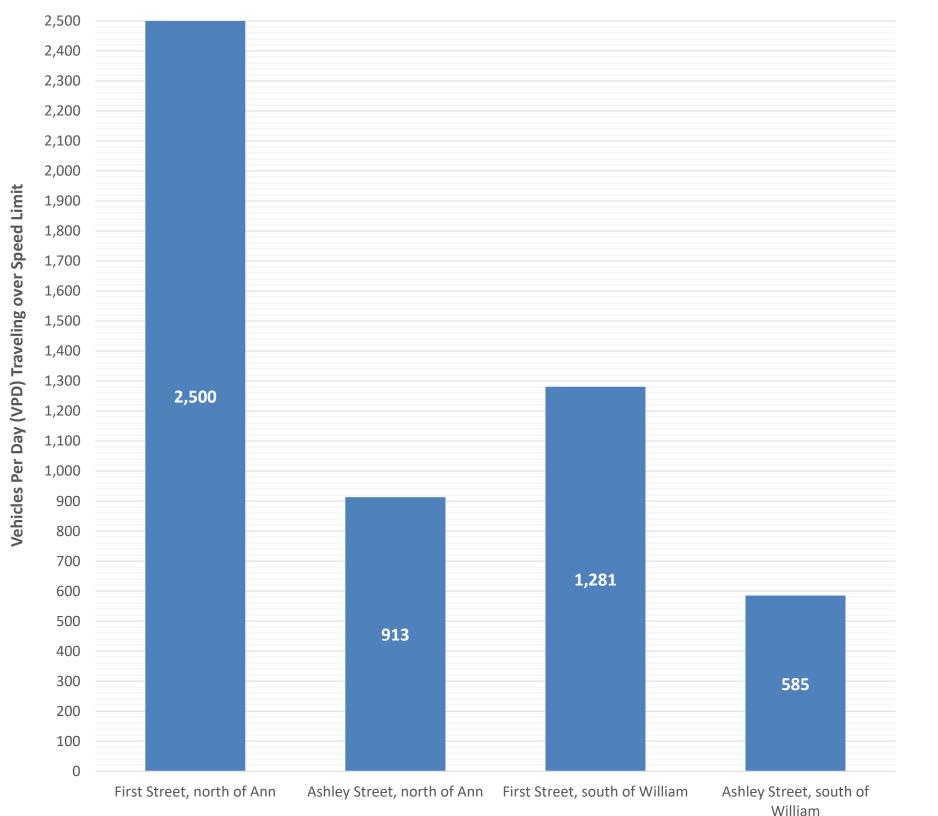
#### PM Peak Hour

Street	Existing	Proposed	Change
First	2.8 minutes	3.6 minutes	48 seconds
Ashley	2.5 minutes	3.7 minutes	72 seconds
William	2.8 minutes	2.9 minutes	6 seconds

## • Local trips will have a shorter travel time – Represents 85% of vehicles in the evening peak

– The maximum increase in delay = 72 seconds for vehicles traveling full length of Ashley Street during the evening peak hour. Represents 15% of

#### Vehicle Patterns: Vehicle Speeds

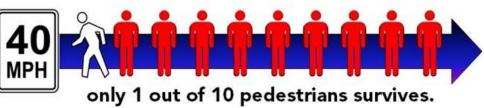


#### Vehicles per day traveling over the speed limit

- of injury
- uncontrolled locations
- \_







Reducing the number of travel lanes is cited by the FHWA as a countermeasure for reducing mean vehicular speeds between 2 and 4 miles per hour Speed is directly correlated to likelihood

Approximately 45 people crossing these corridors in any one hour of the day at **Over 100 vehicles were captured** exceeding 40 mph during our study

#### • Bump-outs locations

- Shorten cross-walks
- No bump-outs at larger commercial loading zones to allow vehicles to pull directly into the loading zone

### Adjust intersection controls

- Potential for 4-way stops at some new locations
- Leading pedestrian + bicycle signals for two-way protected bike lanes to get them into the intersection before vehicles
- Review location and size of loading, drop-off, and ADA parking zones
  - Looking to add, not remove, loading and other curb-side use zones where feasible

### Generally work within existing curb

 Opportunities for curb modifications will be limited to where necessary or beneficial



## Stakeholder & Community Engagement











What we heard: Discovery Workshop

Slower speeds desired Pedestrian safety important Improved bicycle facilities supported Coordinate with businesses on loading zones Expand ADA parking where possible Maintenance and condition Education for all street users

# NEXT STEPS FOR ALL PROJECTS

## **Meetings for Support:**

- DDA Board support (July 11, Noon)
- Transportation Commission (July 18, 7pm)
- City Council support (August 9, 7pm)
  - Transportation Changes
  - Project Bond Approval

