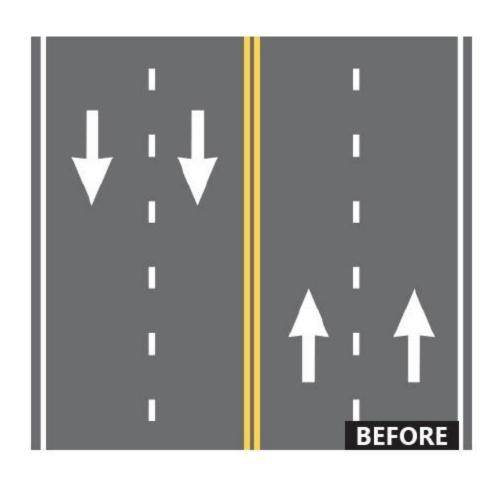
Transportation Commission

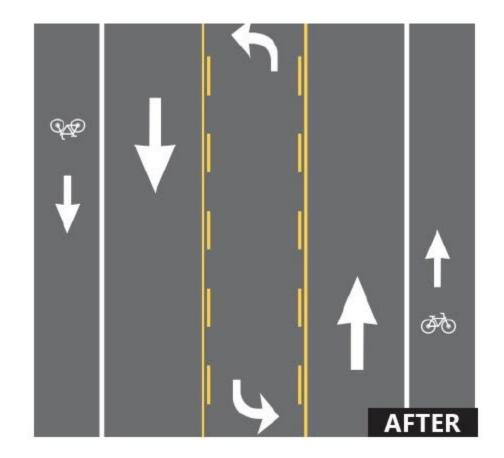


Road Reconfigurations/Road Diets Overview September 19, 2023



Road Reconfigurations/Road Diets What are they?





Road Reconfigurations/Road Diets What guides our work?

Resolution R-18-275

 "in conjunction with any proposed lane reduction proposals, city staff shall provide council current traffic volume data including peak hour volumes and volume-to-capacity ratios as well as projections for safety improvements and traffic delays."

Road Reconfigurations/Road Diets What guides our work?



Street Reconfiguration

Dangerous Behaviors Speed

Description

Street reconfiguration, or road diets have demonstrated safety benefits, often reducing travel speeds and making it easier and safer for people walking to cross the street by simplifying the crossing. A road diet reduces the overall number and/or size of travel lanes on a street and repurposes that space for other uses, such as bicycle infrastructure, dedicated transit facilities, or public space.

Road Reconfigurations/Road Diets What guides our work?











Road Reconfigurations/Road Diets What we've done...


Before North Maple After





Road Reconfigurations/Road Diets What we've done...


Before South Main After





Road Reconfigurations/Road Diets What we're doing...

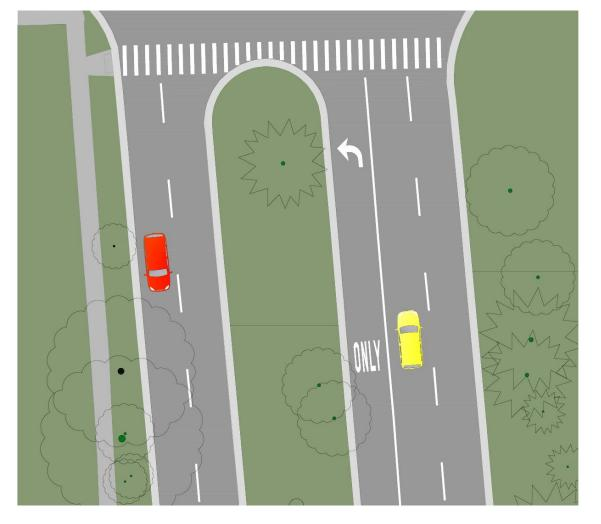
Before Platt After

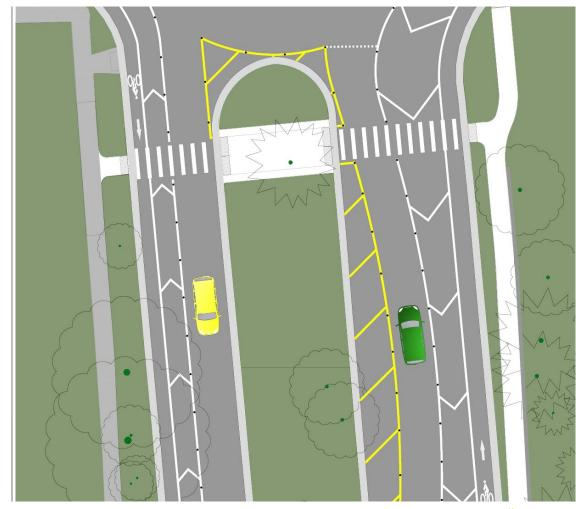




Road Reconfigurations/Road Diets What we're doing...

Before Earhart After





Road Reconfigurations/Road Diets What's next...

Speed Management Program

Lane Reduction

(also called Road Diet)

Lane reductions reallocate street space from existing travel lanes to other uses. Unlike lane narrowing techniques, lane reductions reduce the number of lanes. They should be paired with lane narrowing so that lane reductions do not result in fewer but wider lanes.

- Type: Cross-Section Modification
- Ann Arbor Example: N Maple Road
- Example from Peer City: Park Street and Westnedge Avenue in Kalamazoo, MI
- More Information: FHWA Road Diets





Road Reconfigurations/Road Diets What's next...

Multi-lane roads (under City jurisdiction)

- Stadium
- E. Packard
- Eisenhower
- S. Main/Ann Arbo-Saline
- S. State
- Plymouth
- Huron Parkway
- Fuller







Thank you!

