

STATE OF MICHIGAN JOCELYN BENSON, SECRETARY OF STATE DEPARTMENT OF STATE LANSING

Jacqueline Beaudry Clerk 301 E Huron St Ann Arbor MI 48109

RE: Annexation of Property - MIDDLETON ANNEXATION - 2118 VICTORIA CIRCLE (M-111)

Dear Jacqueline Beaudry

This letter serves to acknowledge the Office of the Great Seal's receipt on 1/26/2023, of the filing of the annexation pursuant to Act 279 of 1909, Mutual consent or Vacant city owned as amended, from Ann Arbor Township to Ann Arbor City. The receipt date is the effective date of this boundary change. This filing is designated as Job Number 23-002.

All property descriptions for any boundary changes are reviewed by the Michigan Department of Transportation (MDOT), and then published annually in the Michigan Public and Local Acts manual. If any property description is found inaccurate by MDOT, this office will contact you at that time and request a corrected description, which will not impact the effective date of the boundary change.

*****No further acknowledgment will be sent****

Sincerely,

Mark D Diljak, Analyst Bureau of Elections/Office of the Great Seal

Telephone: (517)241-1832

cc: Ann Arbor Township Clerk

Washtenaw County Clerk

Michigan Department of Labor and Economic Growth, State Boundary Commission/Office of Land Survey and

Remonumentation

Michigan Department of Technology Management and

Budget, Center for Shared Solutions Technology

Partnerships

Michigan Department of Treasury, Office of Revenue and

Tax Analysis

Michigan Department of Transportation, Bureau of

Transportation Planning

U.S. Bureau of the Census

Office of the Great Seal Job Number 23-002

Record of Proceedings filed in the Office of the Secretary of State

1/26/2023



JOB REPORT

Annexation: 23-002 MIDDLETON ANNEXATION - 2118 VICTORIA CIRCLE (M-111)

Statute: Act 279 of 1909, Mutual

consent or Vacant city owned

Municipality: Ann Arbor City

Township: Ann Arbor Township

County: Washtenaw

Property: 23-002 Scio to Ann Arbor

Sent to MDOT: 1/27/2023



STATE OF MICHIGAN JOCELYN BENSON, SECRETARY OF STATE DEPARTMENT OF STATE LANSING


Job Number: 23-002

Townships

Washtenaw County

In the matter of the annexation of a certain property located in Ann Arbor Township to Ann Arbor City. Conditionally transferred in accordance with the provisions of Act 279 of 1909, Mutual consent or Vacant city owned, as amended the following described property:

OLD SID - 109-180-015-00AA	498-16
SECTION 18 , LOT 15 JENNINGS I	lewfor Hekahis
ZIB VICTORIA CIRCLE, ANN APRILE, L	
•	
Property Tax I.D. #	
1-09-18-460-003	



CITY OF ANN ARBOR, MICHIGAN

301 E. Huron Street, P.O. Box 8647, Ann Arbor, Michigan 48107-8647 Phone (734)794-6140 Fax (734)994-8296 email: cityclerk@a2gov.org www.a2gov.org

January 20, 2023

Office of the Great Seal Michigan Department of State 717 Allegan St. Lansing, MI 48918-1750

RE: Annexation from Ann Arbor Township (Middleton Annexation)

(City Annexation File No. M-111)

To Whom It May Concern:

Enclosed is a certified copy of the annexation resolution adopted by the Ann Arbor City Council at its regular session of January 9, 2023, relative to the Middleton property, 0.394 acres, located at 2118 Victoria Circle, in Ann Arbor Township. Submitted with the City resolution is a copy of the township resolution and the petition for the annexation, both containing property descriptions.

Sincerely,

Jacqueline Beaudry

City Clerk

JB/rw

Encl: City Council resolution, Township resolution, Property Owner petition, map

cc: Lawrence Kestenbaum, Washtenaw County Clerk/Register



City of Ann Arbor

301 E. Huron St. Ann Arbor, MI 48104 http://a2gov.legistar.com /Calendar.aspx

Certified Copy

Resolution/Public Hearing: R-23-015

File Number: 22-1945 Enactment Number: R-23-015

Resolution to Approve Annexation of 2118 Victoria Circle (0.394 acres) (CPC Recommendation: Approval - 9 Yeas and 0 Nays)

Whereas, The property hereinafter described is located in the Charter Township of Ann Arbor and is adjacent to the corporate limits of the City of Ann Arbor;

Whereas, William Middleton is the owner of said property; and

Whereas, It is the desire of William Middleton to annex said property to the City of Ann Arbor, pursuant to the provisions of Public Act 279 of 1909 or Public Act 359 of 1947 of the State of Michigan, as amended;

RESOLVED, That the following described lands and premises situated and being in the Charter Township of Ann Arbor, Washtenaw County, Michigan, be detached from said Township and annexed to the City of Ann Arbor:

Lot 15 of Jennings Newport Heights, Washtenaw County, Michigan, according to the plat thereof recorded in Liber 10, Page 56 of Plats, Washtenaw County Records (.394 acres, more or less).

Property Tax I.D. #

1-09-18-460-003

Address:

2118 Victoria Circle, Ann Arbor, MI 48103

I, Jacqueline Beaudry, Clerk of the City of Ann Arbor, Michigan, certify that this is a true copy of Resolution/Public Hearing R-23-015, passed by the Ann Arbor City Council on 1/9/2023.

ANCING!

Attest:

Jacqueline Beaudry, City Clerk

January 13, 2023

Date Certified

Ann Arbor Charter Township 3792 PONTIAC TRAIL ANN ARBOR, MICHIGAN 48105-9656 734-663-3418 FAX 734-663-6678 www.aatwp.org

Diane O'Connell, Supervisor Rena Basch, Clerk Della DiPietro, Treasurer John Allison, Trustee Michael Moran, Trustee Kris Olsson, Trustee Rodney Smith, Trustee

October 19, 2022

Rachel Weinberg Ann Arbor City Clerk's Office City of Ann Arbor, Michigan 301 E. Huron St. Ann Arbor, MI 48107

Hello Ms. Weinberg,

Enclosed is the Ann Arbor Township Board resolution from October 17, 2022, approving release for annexation:

2118 Victoria Circle, Ann Arbor, MI 48103 (Parcel ID # I -09-18-460-003)

Sincerely,

Rena Basch, Ann Arbor Township Clerk

Kun Abri

ANN ARBOR CHARTER TOWNSHIP RESOLUTION TO APPROVE ANNEXATION

WHEREAS, the territory described is located in Ann Arbor Township within the area to be annexed to the city of Ann Arbor under the 1994 Policy Statement between the City of Ann Arbor and Ann Arbor Township, and

WHEREAS, a petition to annex said territory to the City of Ann Arbor, signed by persons or entities who collectively hold record legal title to all of the land in said territory, or their authorized agents, has been filed with the Township Board, and requests annexation to the City for the purpose of connecting to city utilities, and

WHEREAS, owners

William Middleton and Veronica Sanitate

have filed a petition for release for annexation in order to connect to City utilities, and

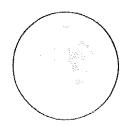
NOW, BE IT RESOLVED, that the following described lands and premises situated and being in Ann Arbor Charter Township, Washtenaw County, Michigan be released from the Township in order to be annexed to the City of Ann Arbor, to wit:

Parcel ID # I -09-18-460-003 (2118 Victoria Circle, Ann Arbor, MI 48103)

*OLD SID - I 09-180-015-00 AA 49B-15 LOT 15 JENNINGS NEWPORT HEIGHTS.

I hereby certify that the foregoing constitutes a true and complete copy of a resolution adopted by the Board of Ann Arbor Charter Township, Washtenaw County, Michigan, at its regular meeting held on October 17, 2022.

Rena Basch, Clerk Ann Arbor Township



City of Ann Arbor PLANNING & DEVELOPMENT SERVICES — PLANNING DIVISION

301 East Huron Street P.O. Box 8647 Ann Arbor, Michigan 48107-8647 734,794.6265 734,994.8312 planning@a2gov.org

PETITION FOR ANNEXATION BY RELEASE

The Planning Department would like to take this opportunity to welcome you as a member of our community. Annexation to the City will provide you with the same benefits available to Ann Arbor Citizens. These benefits include fire and police protection, use of City parks; refuse pick-up and recycling services, eligibility for City water and sewer lines, and participation on City boards and commissions. We are looking forward to your involvement in our community and hope that you will enjoy the many advantages the City of Ann Arbor has to offer.

To: The TOWNSHIP BOARD OF ANN ARBOR CHARTER TOWNSHIP, Washtenaw County, Michigan and the City Council of the City of Ann Arbor, Michigan.

We, the undersigned, respectfully petition your honorable bodies that the following described land be detached from the ANN ARBOR CHARTER TOWNSHIP and annexed to the City of Ann Arbor by affirmative majority vote of the Ann Arbor City Council and approval of the ANN ARBOR CHARTER TOWNSHIP BOARD, in accordance with the provisions of Public Act 359 of 1947, State of Michigan, AS AMENDED.

The land proposed to be detached from the ANN ARBOR CHARTER TOWNSHIP and annexed to the City of Ann Arbor is described as follows, to wit: (legal description)

OLD SID - I 09-180-015-00AA 49B-15
SECTION 18, LOT 15 JENNINGS IJEWPORT HEIGHTS
ZIB VICTORIA CIRCLE, ANN ARBOR, WASHTENAW CO. HICHIGAN
Property Tax I.D. #

We further represent as follows:

1-09-18-460-003

- 1) That the above described land is contiguous to the corporate limits of the City of Ann Arbor, Michigan, or within an area being served by said City.
- 2) That there are no qualified electors residing on the land proposed to be annexed other than the petitioners.
- 3) That the petitioner(s), WILLIAM MIDDLETON & VEDROVA SAFETHE

 OUNTES (owner, land contract, option to purchase)
 of the land proposed to be annexed.

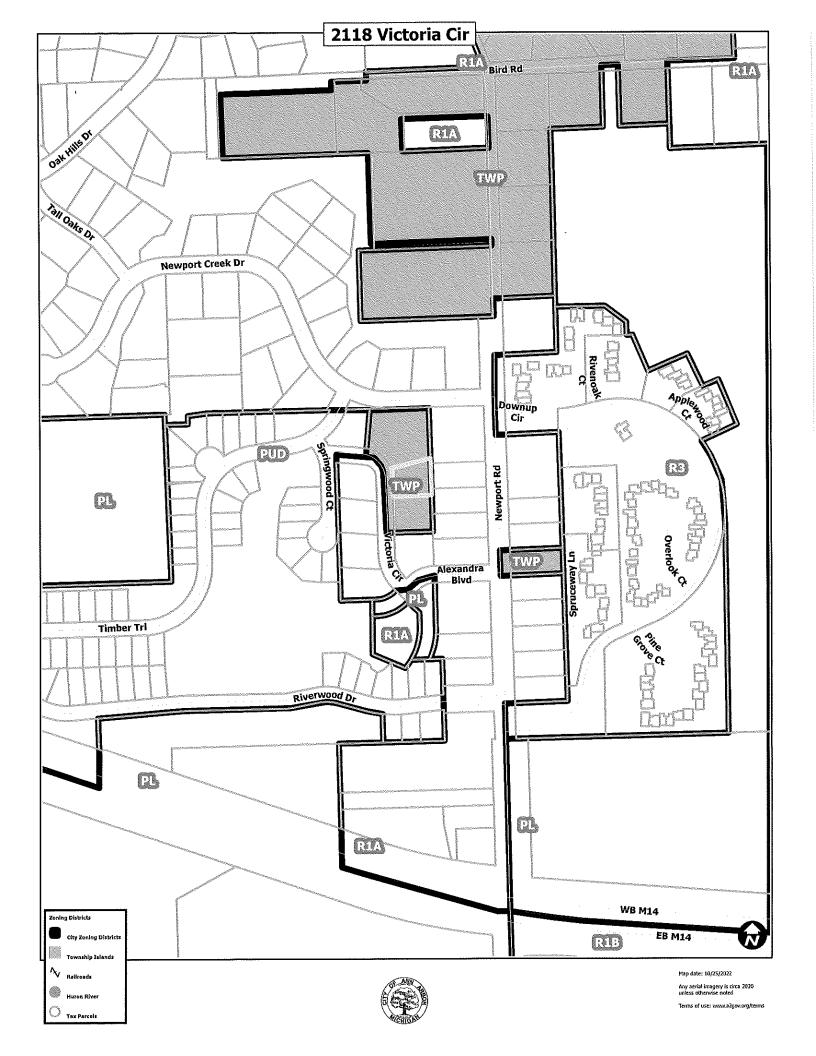
File	# AZ-		
Ann	Arbor	Charter Township	¥

4)	That if the petitioner(s) is/are not the owner, the owner has given consent to petitioner(s) to request release for annexation by Ann Arbor Charter Township and to annex to the City of Ann Arbor. (Consent is to be attached.)
5)	That the whole of the area of land proposed to be annexed is <u>O.344</u> acres, of which acres of land are in public roads.
6)	That release for annexation by Ann Arbor Charter Township will not result in leaving a land-locked parcel or a non-conforming parcel in Ann Arbor Charter Township.
7)	That the person(s) liable for the payment of any outstanding improvement charges acknowledges full knowledge thereof, and consents to pay same in accordance with the resolution to be adopted by the City Council pursuant to Section 1:278 of Chapter 12, Title I of the City Code of the City of Ann Arbor, Michigan.
8)	That all Township property taxes have been paid in full.
9)	That the number of people residing on the land requested for annexation is
10)	That, of the number of people residing on the land requested for annexation, the number of renters is
11)	That the reason(s) for requesting annexation are as follows: (You must provide a reason or your application may be denied).
	TO ALLOW FOR WATER & SEWER TAPS TO THE CITY'S UTILITIES.
	TO BE ABLE TO DISTAIN CERTIFICATE OF OCCUPANCY TO THE
	HEW REGIDENCE AFTER FINAL INSPECTIONS.
	Date:
PETITIONE	
Signature:	
	10: Veranica Santate
Address: _	City/State/Zip
	No
Signature:	
Printed Nan	ne: William MIDDLETON
	City/State/Zip
Telephone N	No

File	#	AZ-			
Ann	A	rbor	Charter	Township	#

OWNER: (If different from Petitioner)		
Signature:		
Printed Name:		
Address:	City/State/Zip	
Telephone No.	**************************************	
know the contents thereof, and that the si	orn, say that they have rea ame is true of their knowle as to those matters they b	d the foregoing petition by them signed, and dge, except as to the matter therein stated to
Signature: Will Will	Control of the second of the s	
Signature: Doba C. W. 11	1 ci v.	DEBRA G WILLIAMS Notary Public - State of Michigan County of Washtenaw
My Commission expires: 6/14 kg	2 }	My Commission Expires Jun 14, 2028 Acting in the County of Light County

Petition presented to Township Board: _		
Township Board Decision:		Approved





Tax Parcels

Any aerial imagery is circa 2020 unless otherwise noted

Terms of use: www.a2gov.org/terms