City Council - This meeting will be broadcast live on CTN Cable Channel 16, ATT Channel 99, and online at a2gov.org/watchCTN

Public commentary can be made in person or by calling: 877 853 5247 or 888 788 0099

Enter Meeting ID 942 1273 2148

Meeting Time: 12-05-22 19:00

eComments Report

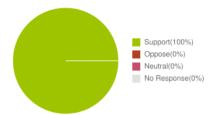
Meetings	Meeting Time	Agenda Items	Comments	Support	Oppose	Neutral
City Council - This meeting will be broadcast live on CTN Cable Channel 16, ATT Channel 99, and online at a2gov.org/watchCTN	12-05-22 19:00	68	1	1	0	0
Public commentary can be made in person or by calling: 877 853 5247 or 888 788 0099						

Enter Meeting ID 942 1273 2148

Sentiments for All Meetings

The following graphs display sentiments for comments that have location data. Only locations of users who have commented will be shown.

Overall Sentiment



City Council - This meeting will be broadcast live on CTN Cable Channel 16, ATT Channel 99, and online at a2gov.org/watchCTN

Public commentary can be made in person or by calling: 877 853 5247 or 888 788 0099

Enter Meeting ID 942 1273 2148

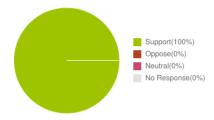
12-05-22 19:00

Agenda Name	Comments	Support	Oppose	Neutral
CA-1 22-1824 Resolution to Approve a Memorandum of Understanding Between the City of Ann Arbor and Washtenaw County for the Bandemer- Barton Trail and Underpass Project	1	1	0	0

Sentiments for All Agenda Items

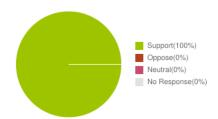
The following graphs display sentiments for comments that have location data. Only locations of users who have commented will be shown.

Overall Sentiment



Agenda Item: eComments for CA-1 22-1824 Resolution to Approve a Memorandum of Understanding Between the City of Ann Arbor and Washtenaw County for the Bandemer-Barton Trail and Underpass Project

Overall Sentiment



Kai Petainen

Location:

Submitted At: 1:06pm 12-05-22

I don't object to this, but I just ask city council to keep in mind that it would be really nice to see a legal connection from the B2B trail to the UofM Arb. It would be nice if it could be at the point where the UofM has a trail that leads up to the train tracks right by the Huron River. Please, place a proper crossing/tunnel/bridge/etc here: https://www.google.com/maps/@42.2840482,-83.7186802,119m/data=!3m1!1e3