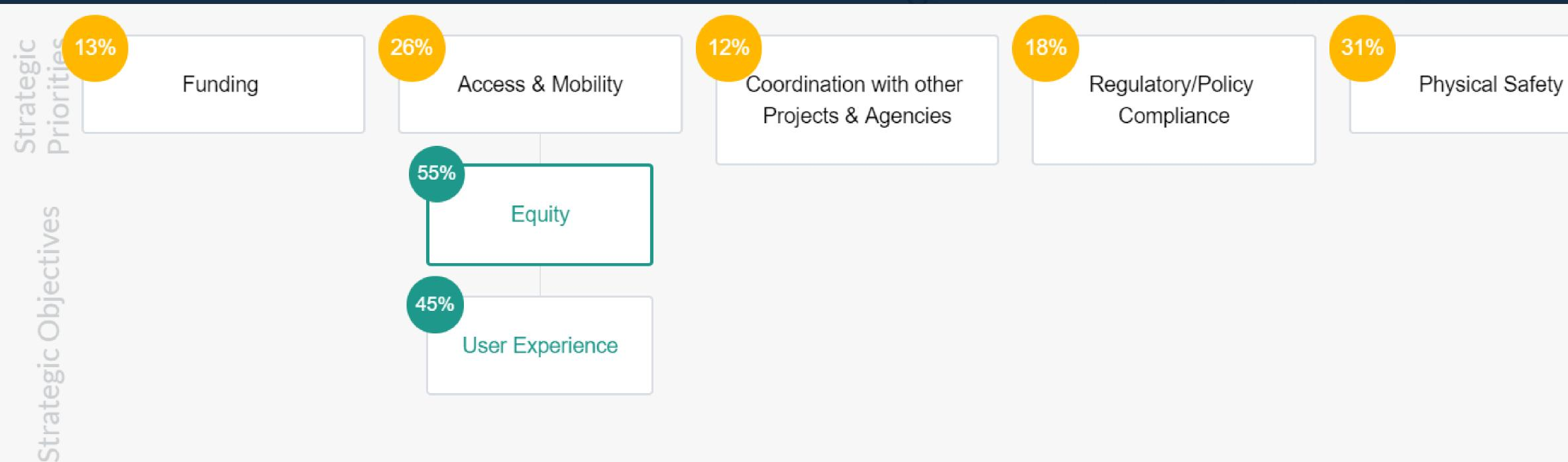
Strategic Value Scorecard - ACTIVE TRANSPORTATION









PRIORITY: FUNDING

Set the criteria for each level of the scale for *Funding*

Low Desirability

в	I	S	{}	Ū	≣	

Funding is identified from

Medium Desirability

B I S {} <u>∪</u>

Funding available from sta

High Desirability

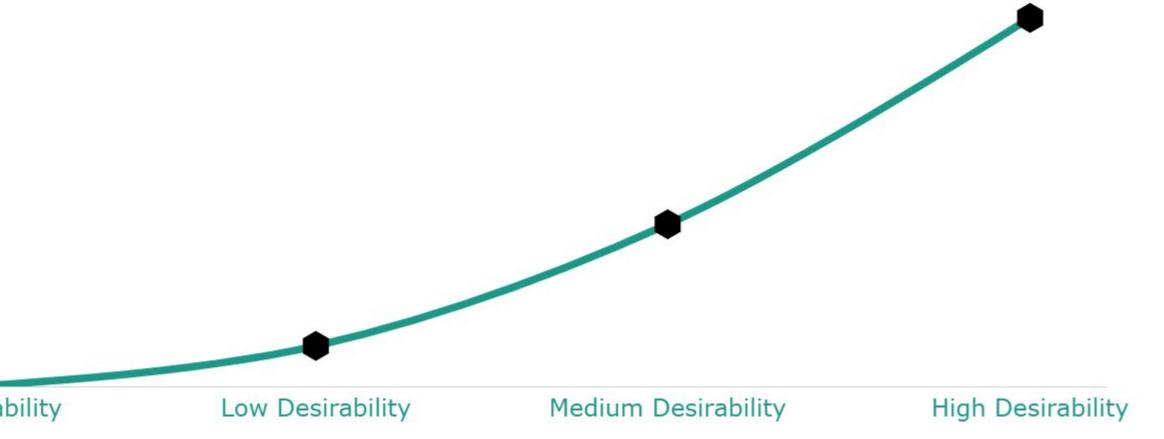
B I S {} <u>U</u> ⊞

Has anticipated substantion other grants, etc.)



ì☰ 77 🗞 ڭ Normal 🗘 🛧 🔶
uncertain sources (i.e. General fund, special assessments, competitive grant that are not yet
ì > > > > Normal \$ ◆
andard City funding sources (i.e. Act 51, city or county Street Millage).
註 77 % S Normal \$ ♠ ♦

Has anticipated substantial project funding (>33%) from certain outside sources (i.e. TAP, STP-U, HSIP, U of M, Developers,







PRIORITY: COORDINATION WITH OTHER **PROJECTS &** AGENCIES

Set the criteria for each level of the scale for *Coordination with other Projects &* Agencies

Low Desirability



A project that has minimal int

Medium Desirability



- jurisdictional boundary

High Desirability



- jurisdictional boundary



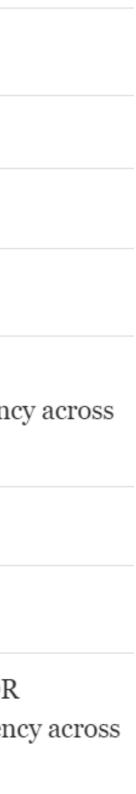
🕫 🗞 Normal 🗘	
teraction with other asset groups	
💵 🗞 Normal 🗘	

• A project that is coordinated with other asset groups resulting Modest in cost savings and minimizes disruption to the public OR • Has partnership with external agencies that minimize disruption to the public AND/OR provides opportunity to increase consistency across

💵 🗞 🔊 Nori	nal 🗘	5 0

• A project that is coordinated with other asset groups resulting in Significant cost savings and minimizes disruption to the public OR • Has partnership with external agencies that minimize disruption to the public AND/OR provides opportunity to increase consistency across








PRIORITY: PHYSICAL SAFETY

Set the criteria for each level of the scale for *Physical Safety*

Low Desirability




• Includes minor improvements that may improve transportation safety

Medium Desirability



High Desirabilit



No Desirability

{} U Image: Image	~			1							
	{}	<u>U</u>	≣		"	So	-55	Normal	÷		(

{} ⊻		77	<u>ର</u> ୍କ୍ଷ	Normal	\$	•	*	
------	--	----	---------------	--------	----	---	----------	--

• Includes project elements that have a significant positive impact to transportation safety OR • Is a Tier 2 improvement in the draft Transportation plan

• Explore adding CRF scaling as additional metric

t	١
L	v
-	/

	{} <u>U</u>	≡ ≟≡ ""	∞ 55	Normal	\$	e
--	-------------	---------	-------------	--------	----	---

• Project is being driven by a transportation safety need OR • Is a Tier 1 improvement in the draft Transportation plan



PRIORITY: ACCESS & MOBILITY

OBJECTIVE: EQUITY

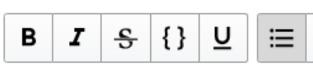
Set the criteria for each level of the scale for *Equity*

Low Desirability

B Z S {} <u>U</u> ≡

Project occurs in a neighb

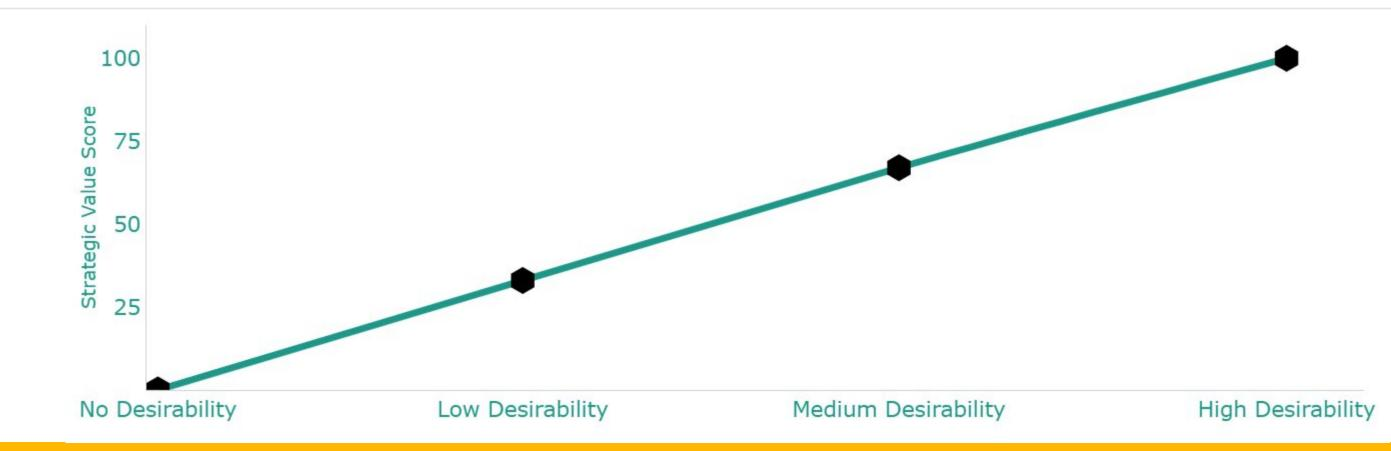
Medium Desirability



- SEMCOG map???

High Desirability





III ● S Normal	
orhood with a low percentage of ho	ouseholds in poverty (less than 1%) per <u>Neighborhoods at Risk</u>
III ● S Normal	

• Project occurs in a neighborhood with a moderate percentage of households in poverty (1-9%) per Neighborhoods at Risk OR • Project occurs in a neighborhood with a moderate percentage of **neighborhoods with disabilities (%)** • Project occurs in a neighborhood with a moderate percentage of neighborhoods with households 65 + (%)

77	<u>ର</u> %	Normal	÷ • •	

• Project occurs in a neighborhood with a high percentage of households in poverty (greater than 10%) per Neighborhoods at Risk • Project occurs in a neighborhood with a high percentage of neighborhoods with disabilities (%) • Project occurs in a neighborhood with a high percentage of **neighborhoods with households 65 + (%)**





PRIORITY: ACCESS & MOBILITY

OBJECTIVES: USER EXPERIENCE

Set the criteria for each level of the scale for *User Experience*

Low Desirability



- A sidewalk gap identified a
- Crosswalk that is a commu
- Adding a new bike lane in •

Medium Desirability



- A sidewalk gap identified as
- A cross walks identified as
- A bicycle network identified

High Desirability





■ S Normal
as mid-low in the city's sidewalk prioritization metrics OR nity request OR an area not identified in the transportation plan
Image: System 1 Image: System 2 Image:
s mid-high in the city's sidewalk prioritization metrics OR a minor mid-block crossing in the draft transportation plan OR d as non-critical in the draft transportation plan

99 %	S Normal	\$ •

• A critical sidewalk gap identified as high or highest in the city's sidewalk prioritization metrics or identified in the draft transportation plan OR • A cross walk identified as **a major mid-block crossing** in the draft transportation plan OR • A bicycle network identified as **critical** in the draft transportation plan





PRIORITY: **REGULATORY**/ POLICY COMPLIANCE

Set the criteria for each level of the scale for *Regulatory/Policy Compliance*

Low Desirability

В	I	S	{}	Ū	≣	Ì	
---	---	--------------	----	---	---	---	--

reflectivity, curb ramps etc.)

Medium Desirability


	в	I	S	{}	U	≣	Ì	
--	---	---	--------------	----	---	---	---	--

Project enhances or updates systems towards regulatory or policy compliance (ex: Countdown X-walk heads, RRFB, new curb ramps, etc

High Desirability

B I S {} U \∷ \∷	
-----------------------------	--

Project addresses significant regulatory or policy compliance issues (ex: MMUTCD, eliminating stairs in a right of way, etc.)

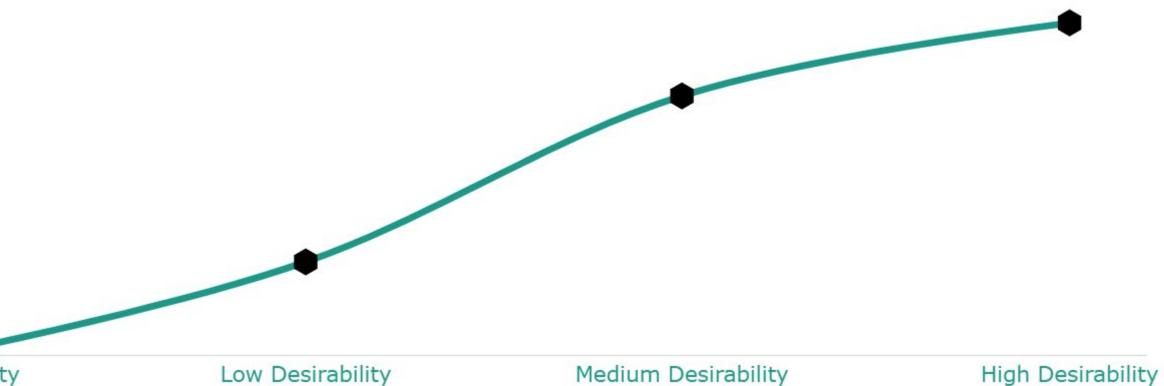


% ≶্ঠ Normal \$ ♠ ৫	*
---------------------	---

Project maintains or refreshes existing active transportation system regulatory marketing requirements (ex: pavement marking visibility

"	% ନ୍ତି	<u>,</u>	Normal	-	•	~

> 💖 Normal 🗘 🕈 🏕



y, sign retro-
ic.)