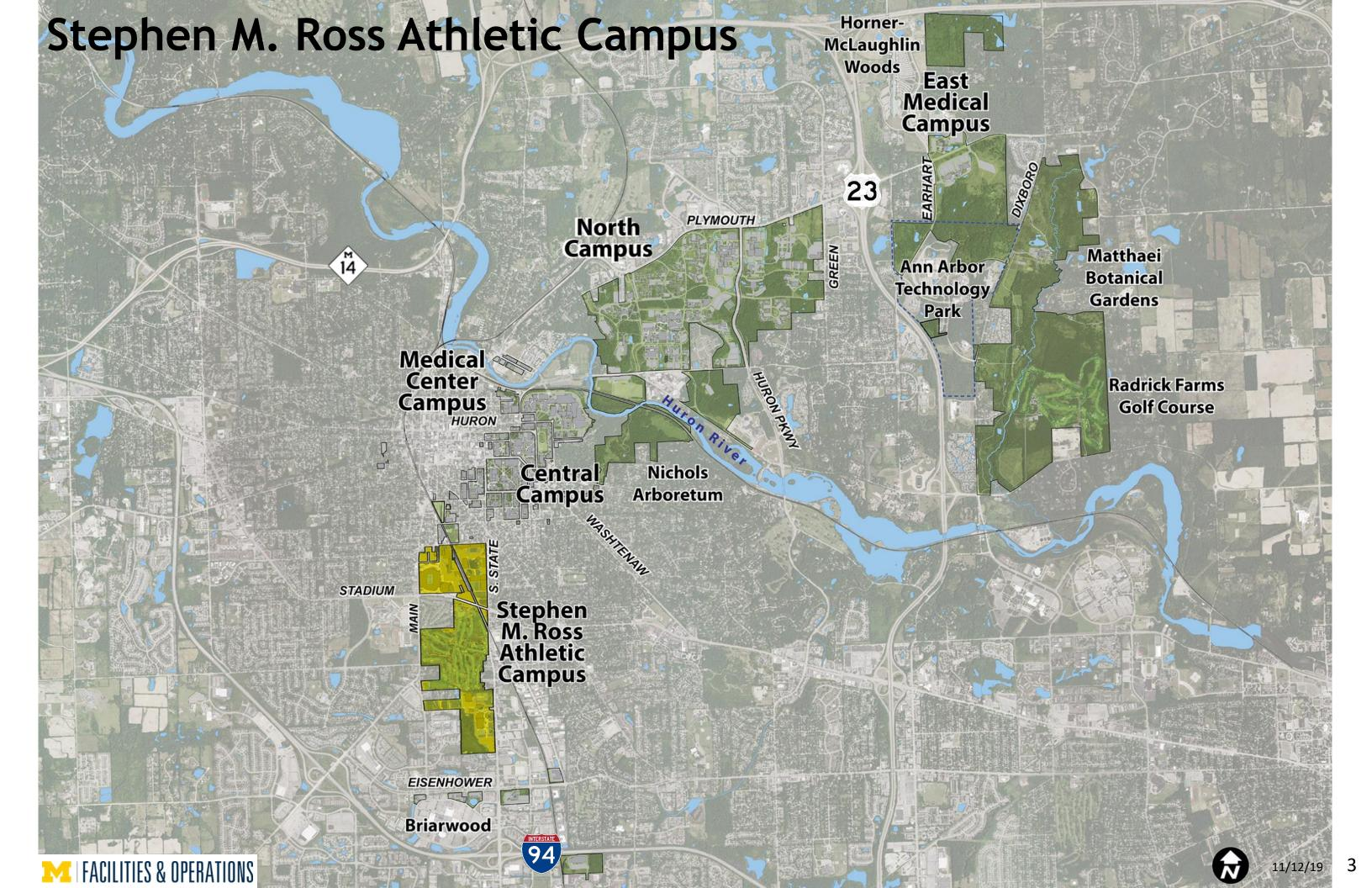
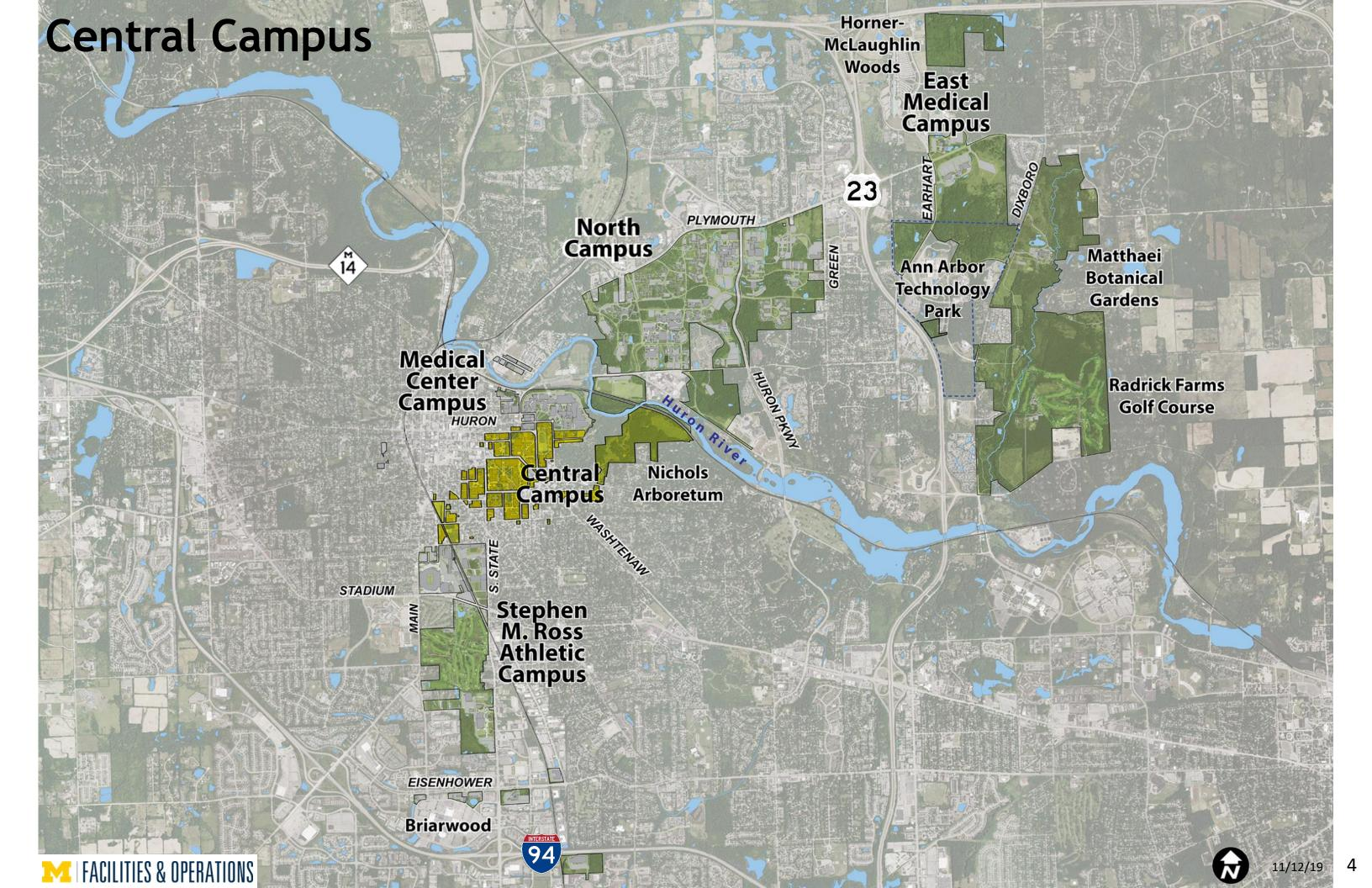


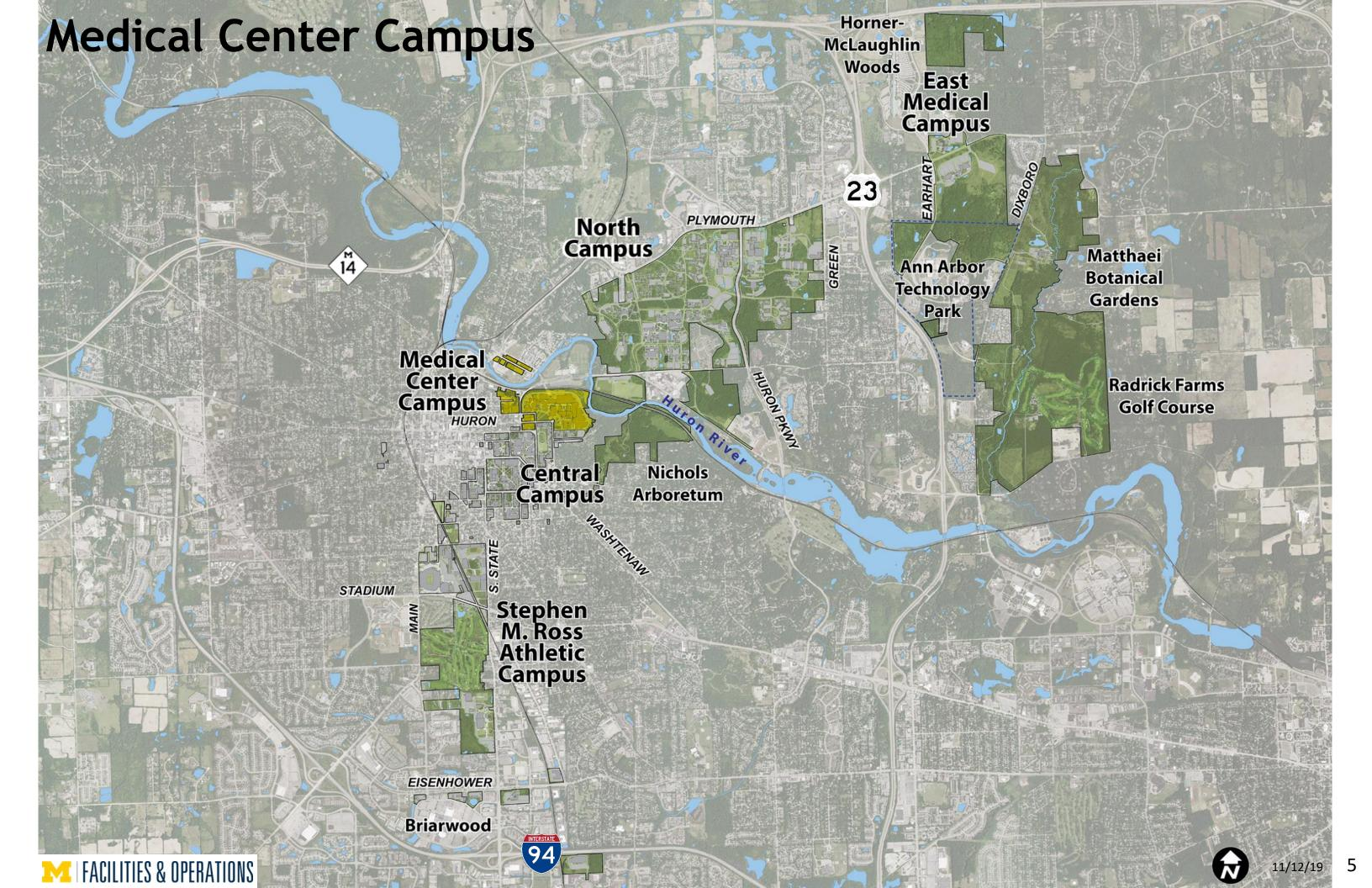
# U-M Land Use Planning & Transportation System

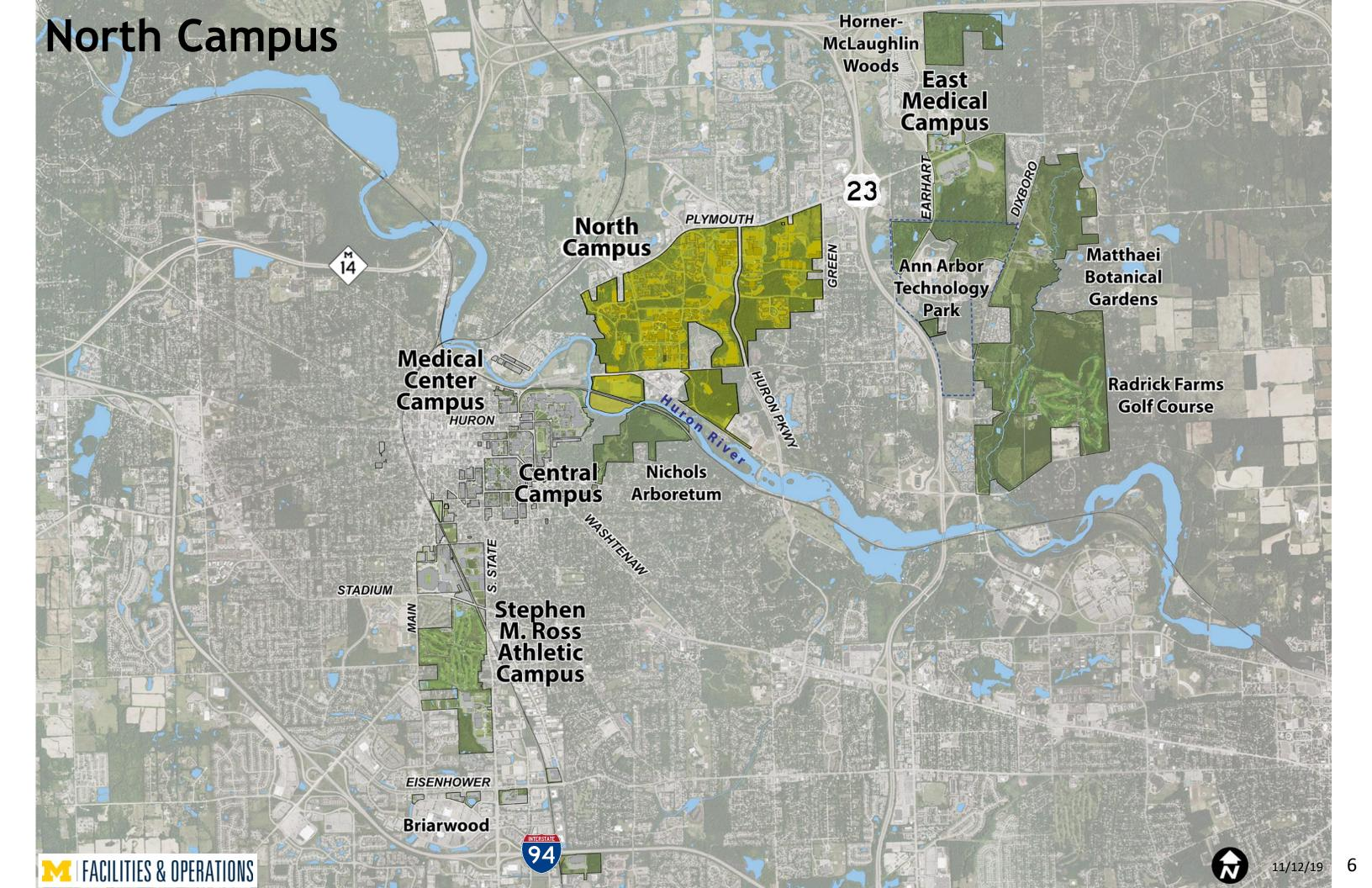
Transportation Commission November 20, 2019

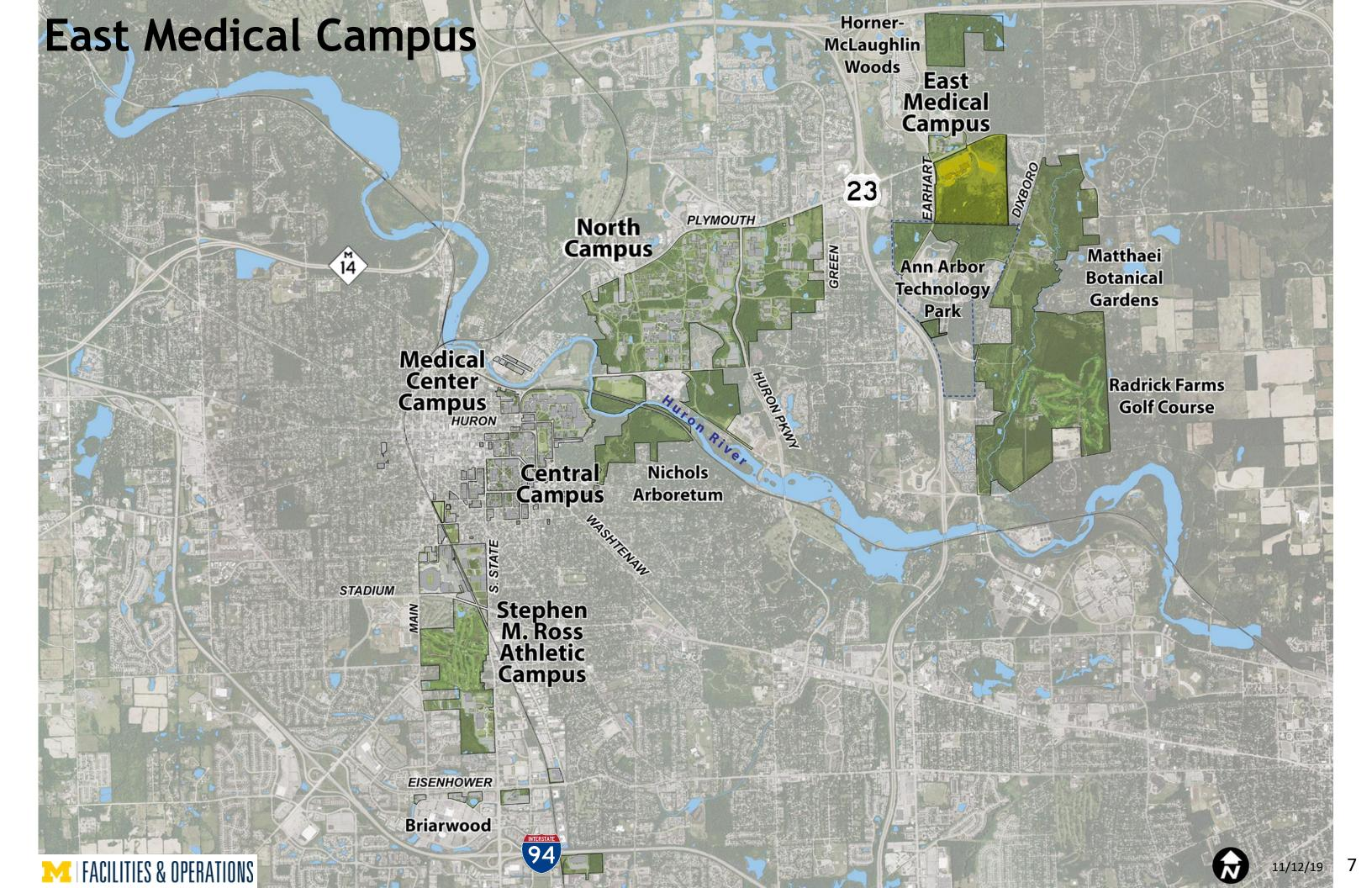













# **Parking**

- Approximately 29,500 spaces
  - 16 structures
  - 100+ surface lots
  - 110 docks and service centers
- 8,000+ bike parking spaces





# **Parking Inventory**

Parking Space Breakdown			
Permit	21,210		
Patient	2,289		
Visitor	1,548		
Valet	462		
Park & Ride	1,111		
Business	467		
Service	339		
Reserved	574		
Other	1,415		
Total	29,415		

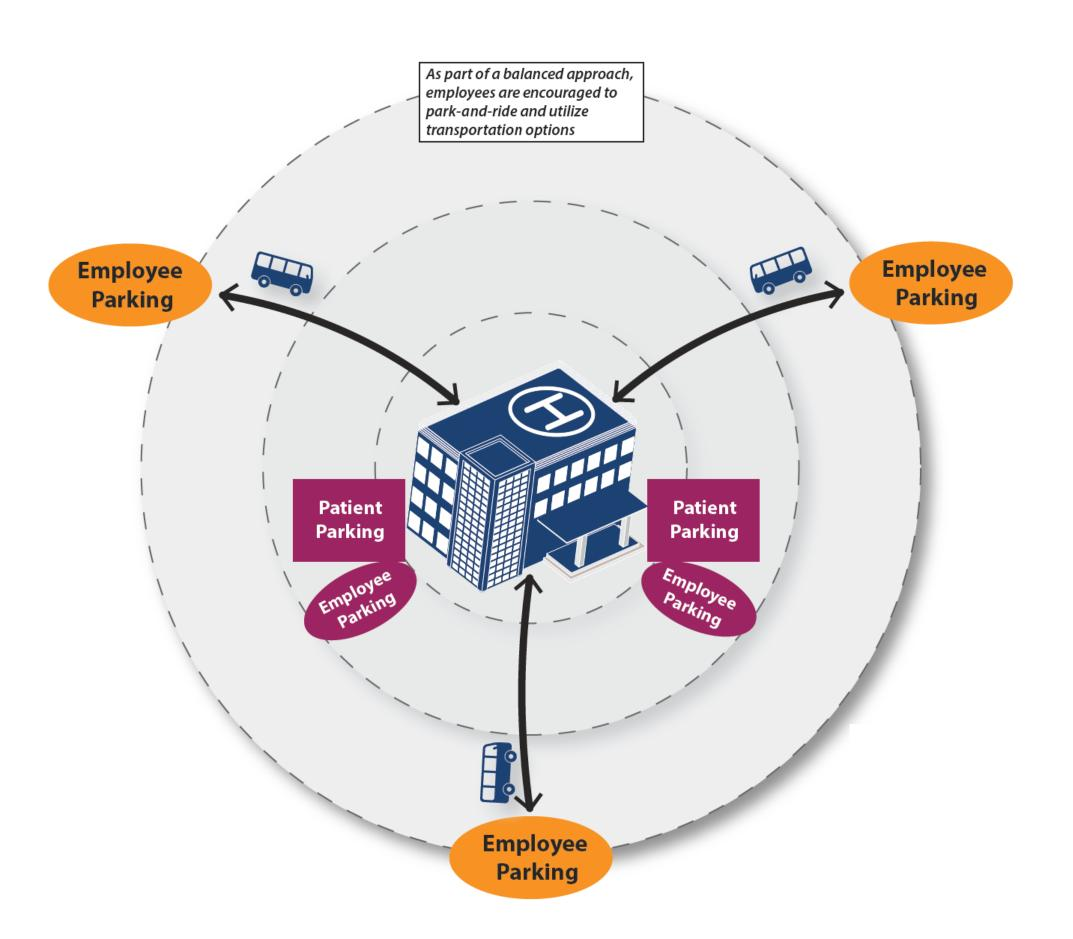
Spaces by Region	Gold	Blue	Yellow	Orange	Total
Central Campus	219	4,119		180	4,518
Medical Campus	893	4,796	218	465	6,372
NCRC	42	1,403	1,071		2,516
North Campus	39	1,291	735	2,534	4,601
Ross Athletic					
Campus	6	232	2,023	942	3,203
<b>Grand Total</b>	1,199	11,841	4,049	4,121	21,210

Active Permits (9/2019)	Gold	Blue	Yellow	Orange	Total
Faculty/Staff	1,878	16,934	7,900	3,138	29,850
Student			1,356	1,706	3,062

	Gold	Blue	Yellow	Orange
Ratio of Faculty/Staff to				
Permit Spaces (9/2019)	1.57	1.42	1.94	.72

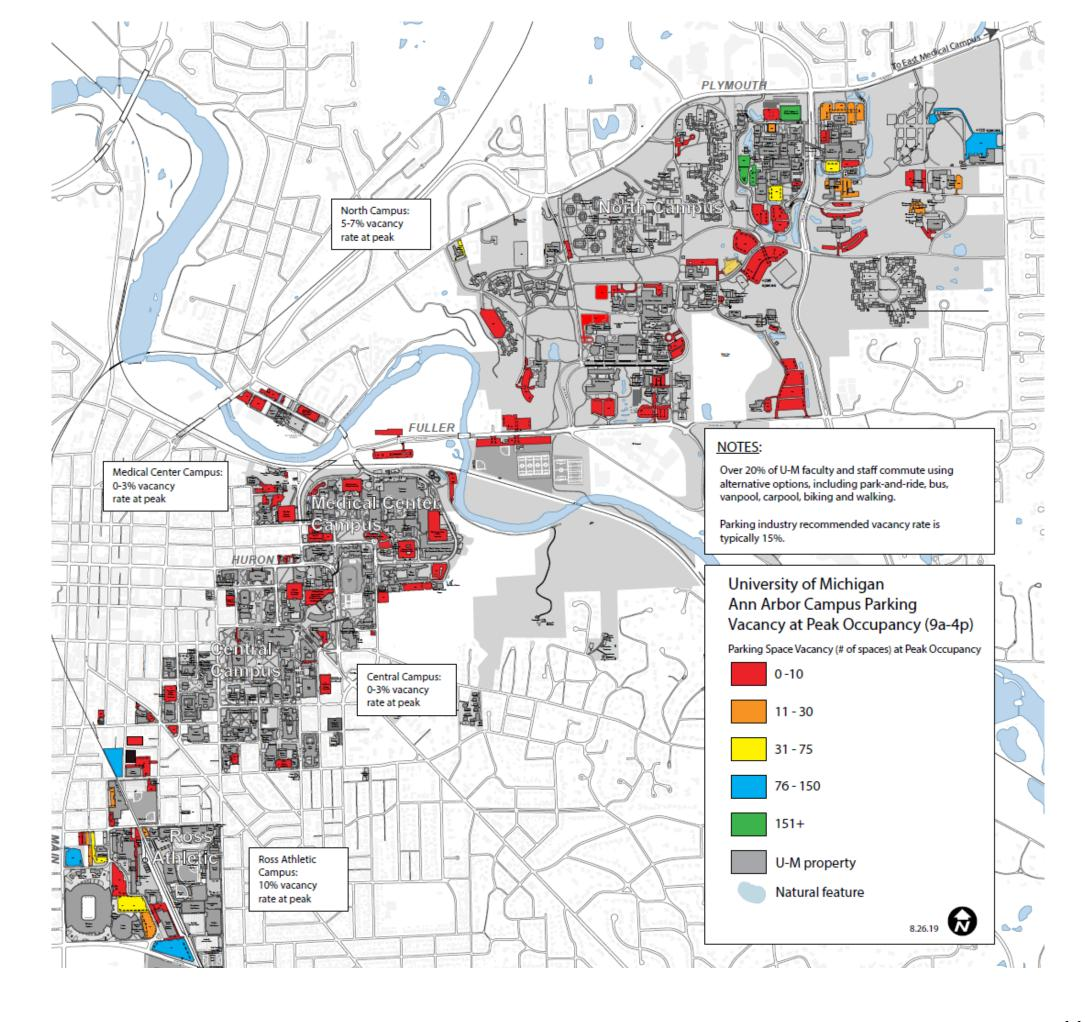
## **Balanced Approach**

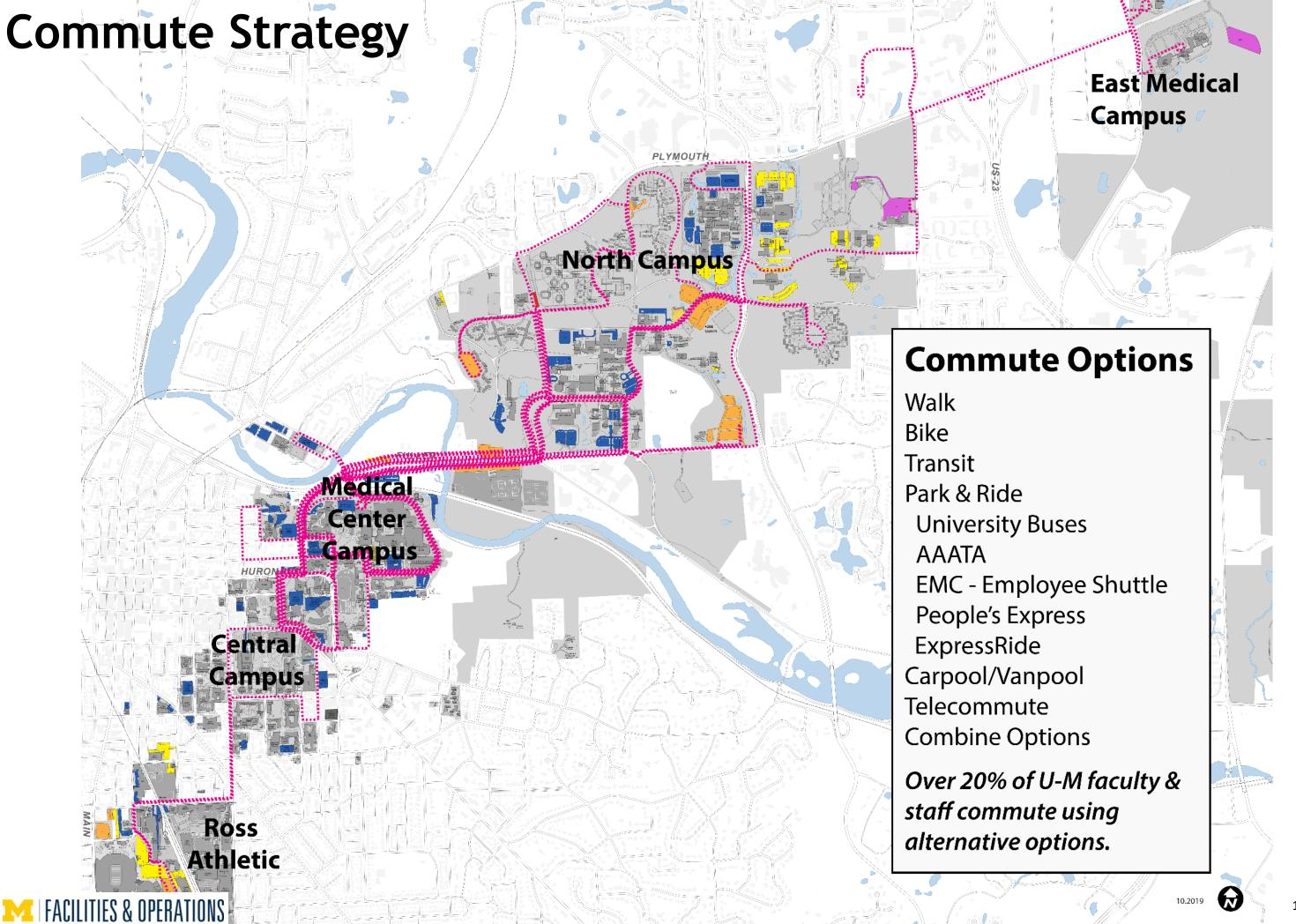
• Employees are encouraged to parkand-ride and utilize transportation options



### Parking Vacancy

- Over 20% of U-M faculty and staff commute using alternative options, including park-andride, bus, vanpool, carpool, biking and walking
- Parking industry recommended vacancy rate is typically 15%






#### **Transit Services**

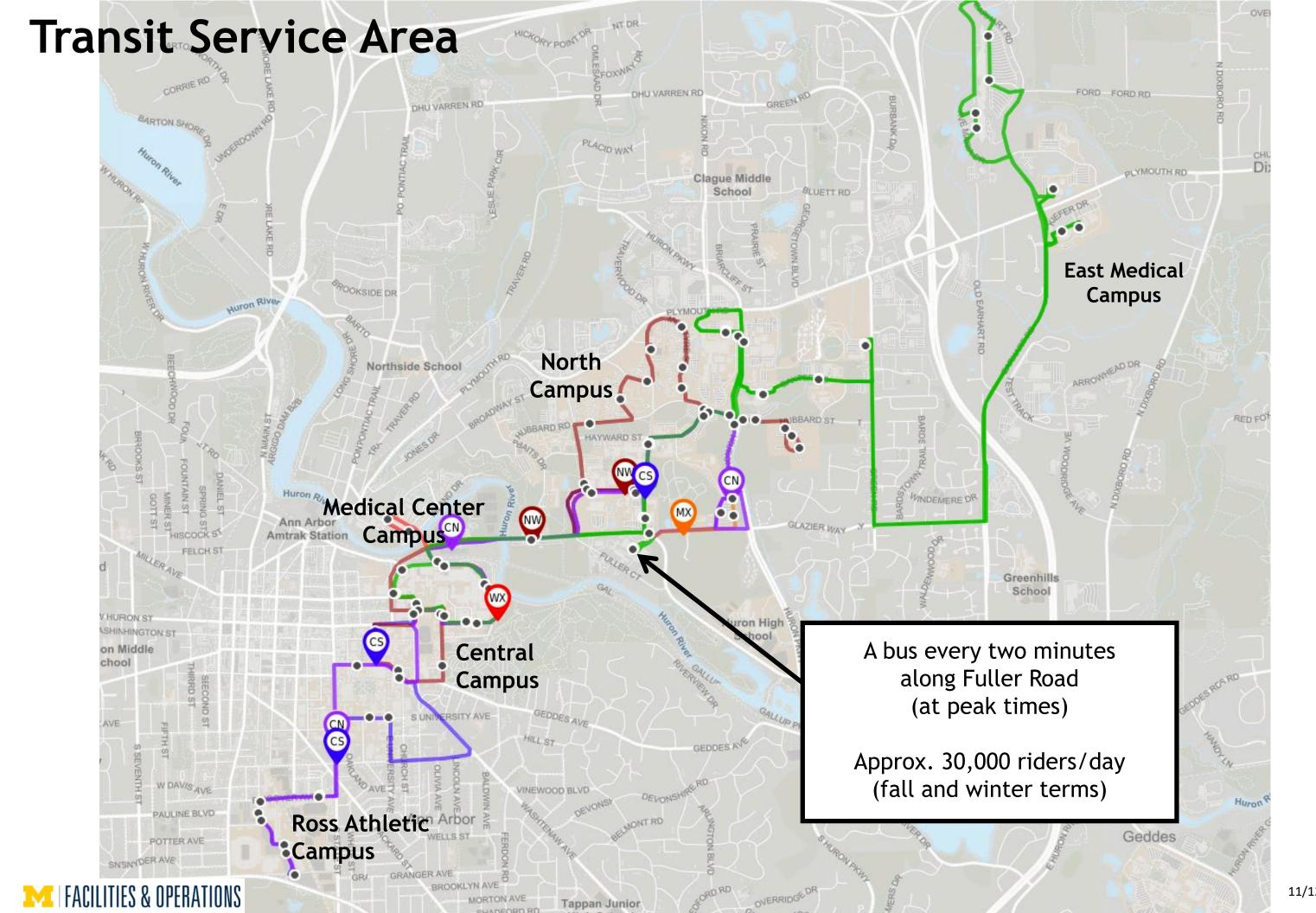
- 55 transit vehicles
- 150 operators and staff
- 12 fixed routes with approximately 8 million riders annually
- Paratransit with over 11,000 annual rides
- Charters (U-M departments and organizations)
- After-hours service SafeRide
- Bio-Research shuttle



### **Transportation Options**

- MRide (free rides on AAATA fixed routes)
  - Roughly 40% of AAATA ridership (>2.3M annual rides)
- ExpressRide (Chelsea and Canton)
- Park & Rides
- RideShare
  - Vanpools (95 vanpools, 560+ members)
  - Carpools
  - Car-sharing: GM Maven and Zipcar
- Bike Program
- Motorcycle/Mopeds
- E-Scooter Pilot
- Emergency Ride Home
- Electric Vehicle (EV) Charging

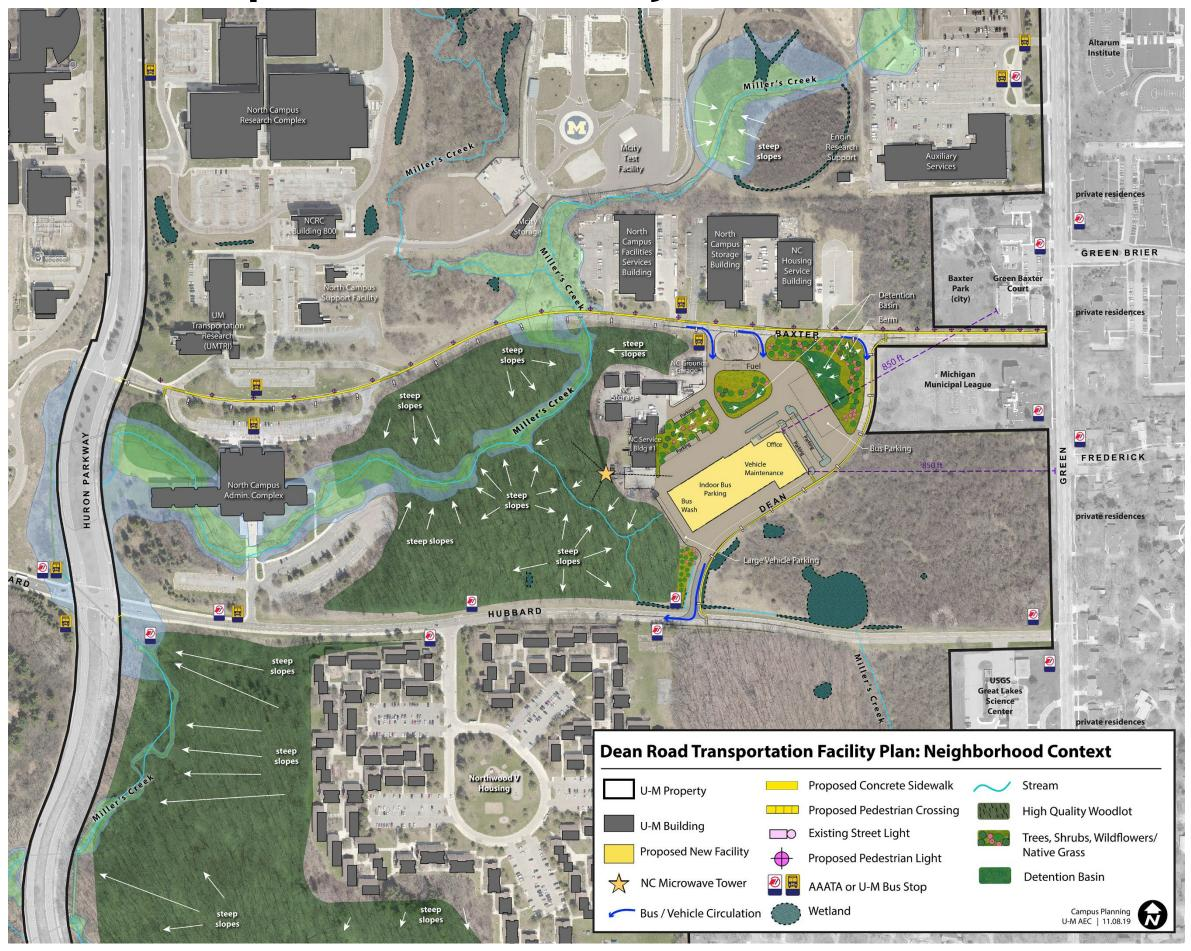




# Wall Street West Parking Structure



## **Dean Road Transportation Facility**





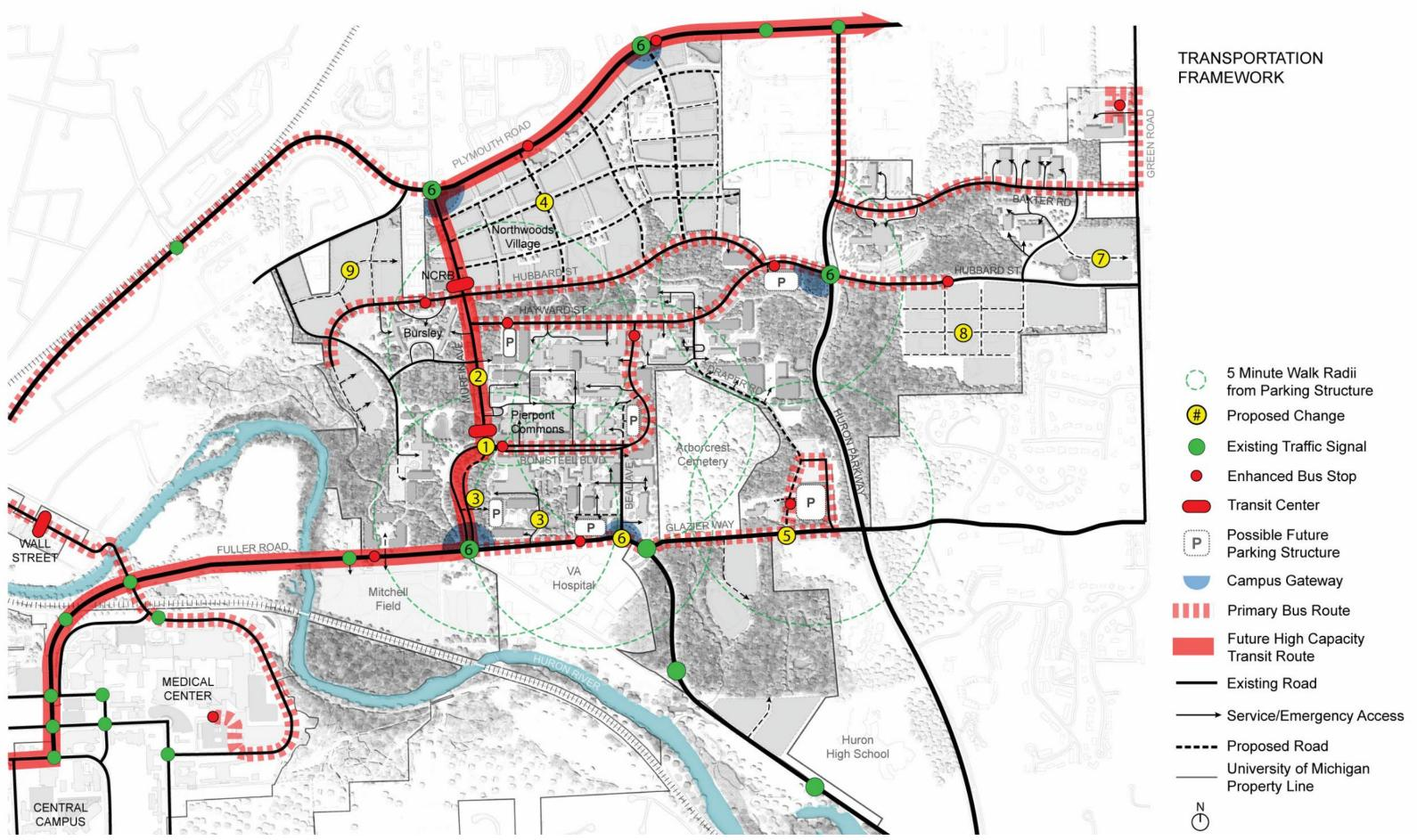
# Questions?

FACILITIES & OPERATIONS

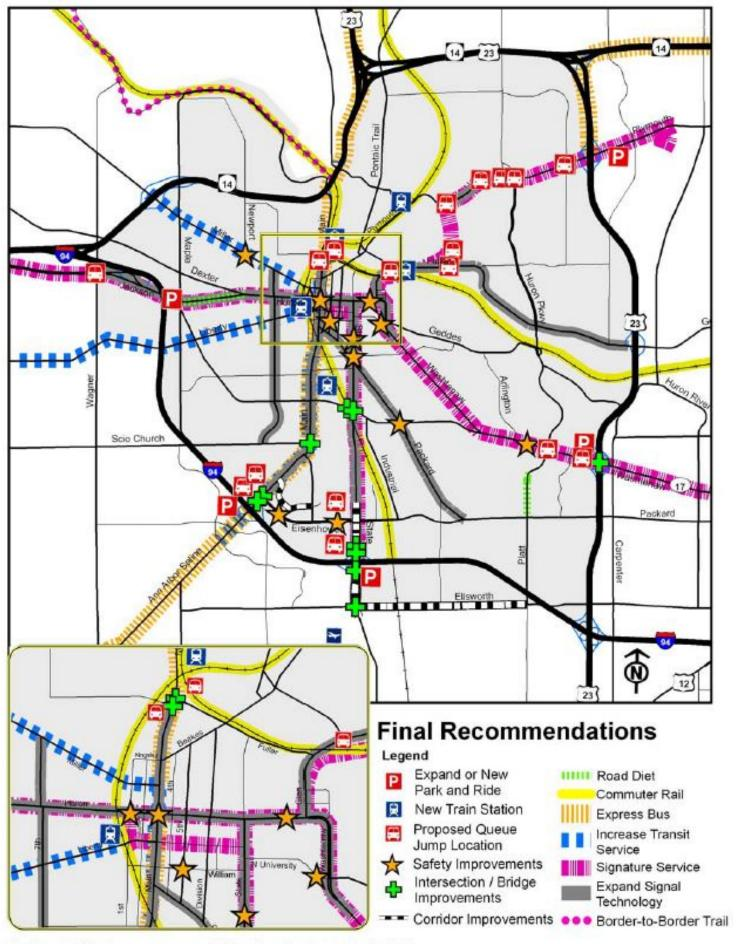
## **APPENDIX**

#### North Campus Transportation Framework - 2008

MI FACILITIES & OPERATIONS



## City of Ann Arbor Transportation Master Plan Update - 2009



### **Connector History**

- 2008 U-M North Campus Master Plan identified a potential high-capacity transit route connecting North Campus to EMC and downtown
- 2009 City of AA Trans MP Update identified a number of signature transit corridors, including Plymouth, Fuller and State Street
- 2010 U-M hosted a Transportation Technology Forum to support improved connectivity and explore the University's continued interest in a rapid transit system
- 2011 City, U-M, DDA and AAATA completed a feasibility study of advanced transit technology to serve the needs of the City and University
- 2012 AAATA Federal grant to study Connector concepts
  - Studied a rapid transit system that would connect downtown to world-class medical centers, Central Campus to North Campus, Plymouth Road to Main Street shops
- 2016 final report-Light rail was recommended
- Much higher than anticipated costs
- Efforts refocused to core segments of the corridor, which are the most congested and carry the highest volume of trips

