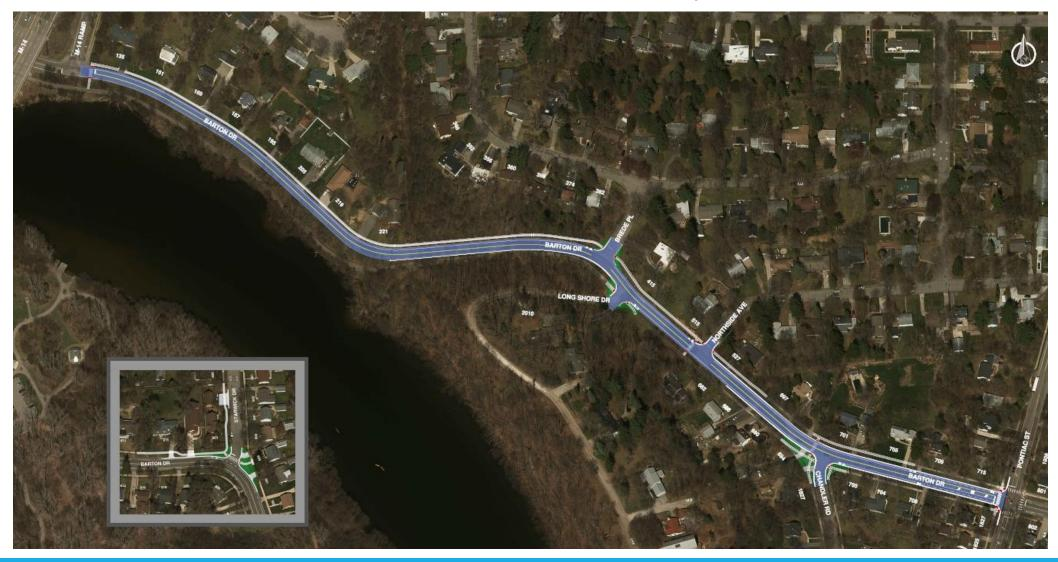
# Barton Drive Resurfacing and Water Main Replacement Project

WEDNESDAY, OCTOBER 16, 2019
TRANSPORTATION COMMISSION

#### PROJECT OVERVIEW

- Barton Drive, M14 Ramp to Pontiac Street
- Baron Drive / Starwick Drive Intersection



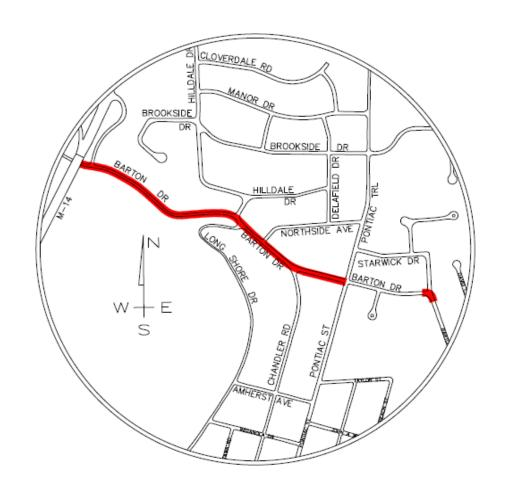
#### PROJECT OVERVIEW

#### **Primary Project Elements**

- Water Main Replacement
- Road Resurfacing
- Chandler Intersection Alterations
- New Curb & Gutter for Drainage

#### **Other Considerations**

- Other Intersection Alterations
- New Sidewalks
- New Crosswalks
- New Bike Lanes



# Why improve intersections?

- Improve safety
- Improve visibility
- Reduce speeds
- Reduce paved surface area

### Barton and Chandler



#### Barton and Starwick



#### Barton and Pontiac



# Barton and Brede & Barton and Longshore



#### Barton and Northside



### Why install bike lanes?

- Improve safety
- Provide a continuous user experience
- Encourage active transportation and improve community health
- Provide more transportation options

#### New and Proposed Bike Lanes

- Proposed Bike Lane (in proposed paved shoulder)
- Proposed Bike Lane (loss of all or some on-street parking; match lane design east of Pontiac)



### Why install sidewalks?

- Improve safety
- Provide a continuous user experience
- Encourage active transportation and improve community health
- Provide more transportation options

# Existing Sidewalk System Gap in the sidewalk system

Sidewalk currently exists



#### Proposed Sidewalk Construction

#### Zone 1


- Capital Improvement Plan
- Sidewalk Prioritization Rating –
   Mid/High

Zone 2

Petition

#### Zone 3

- Safe Routes to School (SRTS)
   Intersection Request
- With Intersection Reconfiguration



- Only if Zone 2 Installed
- Only if Technically Feasible



# Proposed Crosswalk Locations —



#### Proposed Crosswalk Locations

Uncontrolled Design Options: Standard+ Minor & Major Arterials ≤ 3 Lanes

Pedestrian Warning Series (W11-2)

or

School Warning Series (S1-1)

Bright Sides

In-Lane Signs (R1-6a)

Pedestrian Islands

R1-6a Signs on Island

Bump Outs

Stop Here for Ped. (R1-5b) Signs w/

Stop Bar on Multilane Approach







LOCAL

In-Lane Sign



#### Anticipated Project Schedule

- March 2020 Select Construction Contractor
- •May 4, 2020 City Council Resolution to award the construction contract
- •June 2020 Start construction
  - Water Main Replacement
  - Concrete Work
  - Road Resurfacing & Restoration
- September 5, 2020 Project Completion

Project Website for more feedback: <a href="www.a2gov.org/bartondrive">www.a2gov.org/bartondrive</a>