ANN ARBOR PLANNING DEPARTMENT STAFF REPORT

For Planning Commission Meeting of May 15, 2018

SUBJECT: Beer Grotto Site Plan for City Planning Commission (303 S Ashley St)

File number SP18-015

PROPOSED CITY PLANNING COMMISSION MOTION

The Ann Arbor City Planning Commission hereby approves the Beer Grotto Site Plan for Planning Commission Approval.

STAFF RECOMMENDATION

Staff recommends that the site plan as conditioned be **approved** because it complies with all local, state and federal laws and regulations; the work would not cause a public or private nuisance and would not have a detrimental effect on public health, safety or welfare. No natural features exist on site and none are proposed to be impacted off-site as a result of this proposal.

LOCATION

The site is located on the southeast corner of West Liberty and South Ashley Streets. (Downtown Area; Allen Creek watershed)

DESCRIPTION OF PETITION

The current occupant of 303 South Ashley seeks to install a 26' wide fixed canopy that ranges from 15' to 28' deep, over a central patio. It consists of black and clear vinyl panels stretched over an aluminum frame, with a fixed roof and removable vinyl wall panels. No changes are proposed to the existing concrete and brick paver patio surface underneath. The canopy stretches from the old and new parts of the building to the property line. The aluminum supports are slightly inset from the west property line. The canopy will be attached to the building in a way that is minimally invasive, and if removed, would cause no significant damage to the historic building. It is lower than the height of the existing building – 13'6" at the point of attachment to the building, sloping down to 8' at the sidewalk. The canopy will remain in place year-round.

At its February 8, 2018 meeting the Historic District Commission issued a Certificate of Appropriateness for the proposed work.

SURROUNDING LAND USES AND ZONING

	LAND USE	ZONING	
NORTH	Commercial (Restaurant/Residential)	D1 (Downtown Core)	
EAST	Commercial (Retail/Art Center)	D1 (Downtown Core)	
SOUTH	Commercial (Commercial/Art Center)	D1 (Downtown Core)	
WEST	Commercial (Restaurant)	D2 (Downtown Interface)	

COMPARISON CHART

	EXISTING	PROPOSED	REQUIRED/PERMITTED
Zoning	D1 (Downtown Core)	D1 (Downtown Core)	D1 (Downtown Core)
Gross Lot Area	2,657 sq ft	2,657 sq ft	No MIN
Floor Area	1,465 sq ft	1,465 sq ft	10,628 sq ft MAX
Floor Area in % of Lot Area	55.1%	55.1%	400% MAX
Character Overlay District	Main Street	Main Street	Main Street
Streetwall Height	1 story	1 story	4 stories MAX/2 stories MIN
Offset at Top of Streetwall	NA	NA	5 ft MIN
Maximum Building Height	14'	14'	180 ft MAX
Building Frontage	Primary	Primary	Primary
W. Liberty Street front	11'3" ft	11'3" ft	0 ft MIN/1 ft MAX
S Ashley Street front	8'5" ft	O ft	0 ft MIN/1 ft MAX
Parking	Special Parking District	Special Parking District	Special Parking District
Parking – Auto	0	0	0
Parking – Bicycle	2 Class C (in ROW)	2 Class C (in ROW)	1 Class C

HISTORY

The rear stuccoed part of this building is the 1920s era Staebler Filling Station. The filling station may have been owned later by Leo J. Gannon. The front brick portion is an addition that probably dates to the 1980s.

PLANNING BACKGROUND

The proposed fixed canopy is treated as an accessory structure by City Codes. As such, it would normally require administrative approval of a site plan. Since there is no site plan on file for this site, a site plan for City Planning Commission approval is required.

DEPARTMENT COMMENTS PENDING, DISMISSED OR UNRESOLVED

None.

Prepared by Jill Thacher Reviewed by Brett Lenart mg/

Attachments: Zoning/Parcel Map

Aerial Photos Site Plan

c: Petitioner: PL Grotto LLC

303 S Ashley St

Ann Arbor, MI 48104

Owner: SMH Holdings, LLC

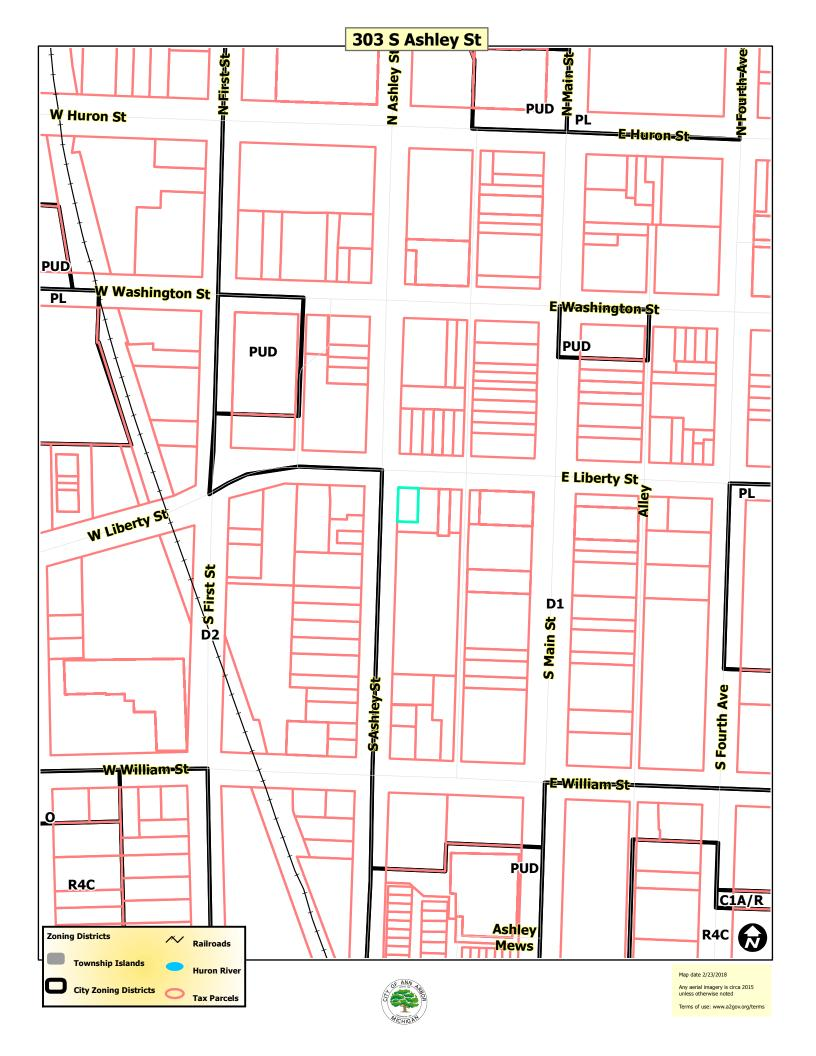
P.O. Box 130955 Ann Arbor, MI 48103

Petitioner's Representative: Damian Farrell Design Group PLLC

359 Metty Drive, Suite 4a Ann Arbor, MI 48103

Planning and Development

File No. SP18-015







Any aerial imagery is circa 2015 unless otherwise noted Terms of use: www.a2gov.org/terms

REFER TO TOPOGRAPGIC SURVEY ON SHEET TO FOR SPOT ELEVATIONS

SETBACK REQUIREMENTS

NO MINIMUM FRONT, REAR OR SIDE SETBACKS ARE REQUIRED

SOIL TYPE:

SANDY CLAY LOAM

STANDARD SIDEWALK REPAIR AND MAINTENANCE NOTE PER CHAPTER 47, **SECTION 4:58 OF CITY CODE:**

ALL SIDEWALKS ARE TO BE KEPT AND MAINTAINED IN GOOD REPAIR BY THE OWNER OF THE LAND ADJACENT TO AND ABUTTING THE SAME. PRIOR TO THE ISSUANCE OF THE FINAL CERTIFICATE OF OCCUPANCY FOR THIS SITE, ALL EXISTING SIDEWALKS IN NEED OF REPAIR MUST BE REPAIRED IN ACCORDANCE WITH CITY STANDARDS.

FIRE DEPARTMENT CONNECTION

THERE IS NO FDC TO THE BUILDING.

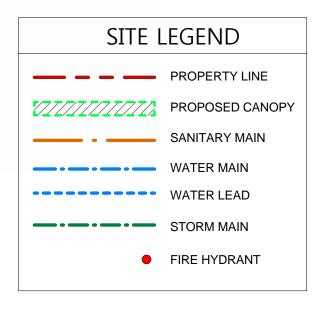
SANITARY SEWER FLOW

THE PROPOSED CANOPY COVERS AN EXISTING PATIO AREA. THERE IS NO CHANGE IN AREA OR OCCUPANCY, AND THEREFORE NO INCREASED FLOW OR NEED FOR SANITARY MITIGATION.

TRASH COLLECTION
THE BEER GROTTO GENERATES A RELATIVELY SMALL AMOUNT OF TRASH DUE TO THE NATURE OF THE ESTABLISHMENT (BEVERAGES ON TAP, POPCORN). THE BEER GROTTO DOES NOT HAVE CARTS OR DUMPSTERS ONSITE. TRASH IS TAKEN TO DUMPSTERS IN THE NEARBY ALLEY (BEHIND CONOR O'NEILL'S). THE BEER GROTTO PAYS FOR BUSINESS TRASH SERVICES.

EXISTING PLANTERS

EXISTING COBBLESTONE PLANTERS DO/DONOT ENCROACH ON R.O.W.





Damian Farrell

Design Group PLL

Grotto The

PLAN REVIEW 04.30.2018

Design

Project Number SITE PLAN AND **UTILITY PLAN**

Damian Farrell Design Group PLLC The Beer Grotto

303 S. Ashley Street Ann Arbor, MI 48104

PLAN REVIEW 04.30.2018 REVISIONS SITE PLAN APPROVAL 03.22.2018

Project Number 170410_14_02

WEST ELEVATION

A2.0

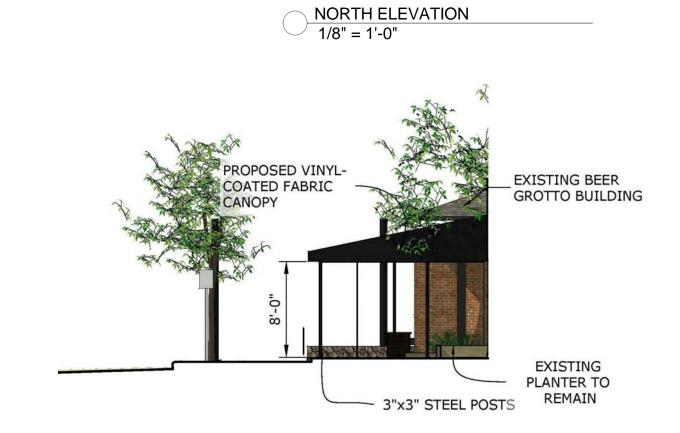


WEST ELEVATION 1/8" = 1'-0"









SOUTH ELEVATION
1/8" = 1'-0"



Damian Farrell
Design Group PLLC
359 Metty Drive, Suite 4A
Ann Arbor, Michigan 48103
tel 734.998.1331

ARCHIECT OF RECORD

The Beer Grotto

PLAN REVIEW 04.30.2018
REVISIONS
SITE PLAN APPROVAL 03.22.2018

Issue Description Design Drawn

Project Number 170410,14,02

SOUTH & NORTH

ELEVATIONS

A2.1



WEST ELEVATION W/ PANELS
1/8" = 1'-0"

Damian Farrell Design Group PLLC

The Beer Grotto

303 S. Ashley Street Ann Arbor, MI 48104

PLAN REVIEW 04.30.2018 REVISIONS SITE PLAN APPROVAL 03.22.2018

 Drawn
 Author

 Project Number
 170410_14_02

WEST ELEVATION -WITH PANELS

A2.2



NORTH ELEVATION W/ PANELS
1/8" = 1'-0"





SOUTH ELEVATION W/ PANELS
1/8" = 1'-0"



Damian Farrell
Design Group PLLC
359 Metty Drive, Suite 4A
Ann Arbor, Wichigan 48103
tel 734.998.1331
AMORRICTOR HICORD

The Beer Grotto

PLAN REVIEW REVISIONS
SITE PLAN APPROVAL 03.22.2018

Issue Description Design Drawn Project Number

SOUTH & NORTH ELEVATIONS - WITH PANELS

A2.3