## PLANNING AND DEVELOPMENT SERVICES STAFF REPORT

For Planning Commission Meeting of July 12, 2016

SUBJECT: Woodbury Club Apartments Zoning, Planned Project Site Plan, and Wetland Use

**Permit** 

(Southeast Corner of Nixon Road and M-14)

Project No. Z13-013 and SP13-030

### PROPOSED CITY PLANNING COMMISSION MOTION

The Ann Arbor City Planning Commission hereby recommends that the Mayor and City Council approve Woodbury Club Apartments R4A Zoning, Planned Project Site Plan, and Development Agreement.

#### PROPOSED CITY PLANNING COMMISSION MOTION

The Ann Arbor City Planning Commission hereby recommends that the Mayor and City Council approve the Woodbury Club Apartments Wetland Use Permit to allow filling and mitigation of 2,550 square feet of wetland and on-site mitigation.

#### STAFF RECOMMENDATION

Staff recommends the proposed R4A zoning be **approved** because it is consistent with the recommendation of the <u>Master Plan: Land Use Element</u> and the adjacent zoning south and west of the site, and is compatible with surrounding land uses.

Staff recommends **approval** of the site plan because it complies with all applicable, local, state, and federal ordinances, standards and regulations; it will not cause a public or private nuisance; and it will not have a detrimental effect on public health, safety or welfare.

### **LOCATION**

This site is located at the southeast corner of Nixon Road and M-14 in the Traver Creek and Fleming Creek watersheds.

# STAFF REPORT

A public hearing is being conducted and action requested for the original Woodbury Club Planned Project Site Plan which was reviewed and acted upon by the Planning Commission in October 2014. This public hearing is being requested by the applicant to ensure proper public notification procedures have been followed. A history of the site plan process is presented below. The original completed staff report (dated 10-21-2014) and materials for the project are attached.

Woodbury Club Apartments Zoning, Planned Project Site Plan, and Wetland Use Permit for City Council Approval July 12, 2016
Page 2

#### SITE PLAN HISTORY

The original site plan was submitted in July 2013 and was reviewed by the Planning Commission in October 2014. Staff recommended approval of the annexation, R4A Zoning, and Site Plan. The Planning Commission recommended approval 8-0.

The petitioner proceeded to City Council in March 2016. The developer was asked to consider revising plans prior to returning to City Council on May 2, 2016. Upon returning to City Council, the petitioner agreed to return to the Planning Commission to ensure that adequate public notice had been provided.

Since the October 21, 2014 Planning Commission meeting, the petitioner has agreed to sell the eastern parcel to the City as parkland. This change is now reflected in the comparison chart of the site plan. No substantive changes have been made to the site plan since the October 2014 Planning Commission meeting.

Prepared by Jeff Kahan Reviewed by Ben Carlisle

Attachments: Aerial Photo

Zoning Map

February 25, 2016 Site Plan with attachments

October 21, 2014 Staff Report

c: Petitioner: Mitchell Bleznak

BRE Nixon Road, Associates, LLC

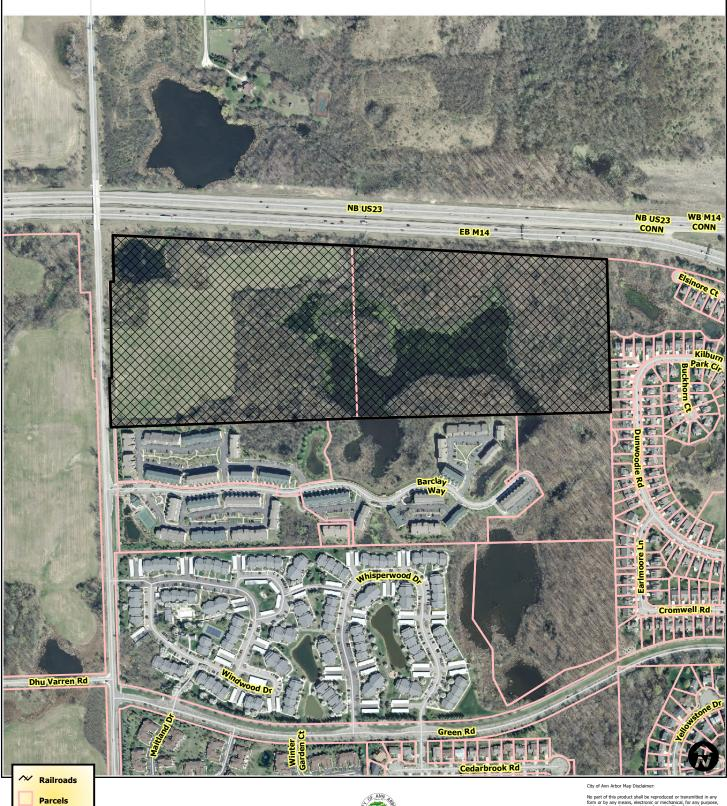
255 Brown St. Suite 101 Birmingham, MI 48009

Petitioner's Representative: Scott Betzoldt

Midwestern Consulting 3815 Plaza Drive Ann Arbor, MI 48108

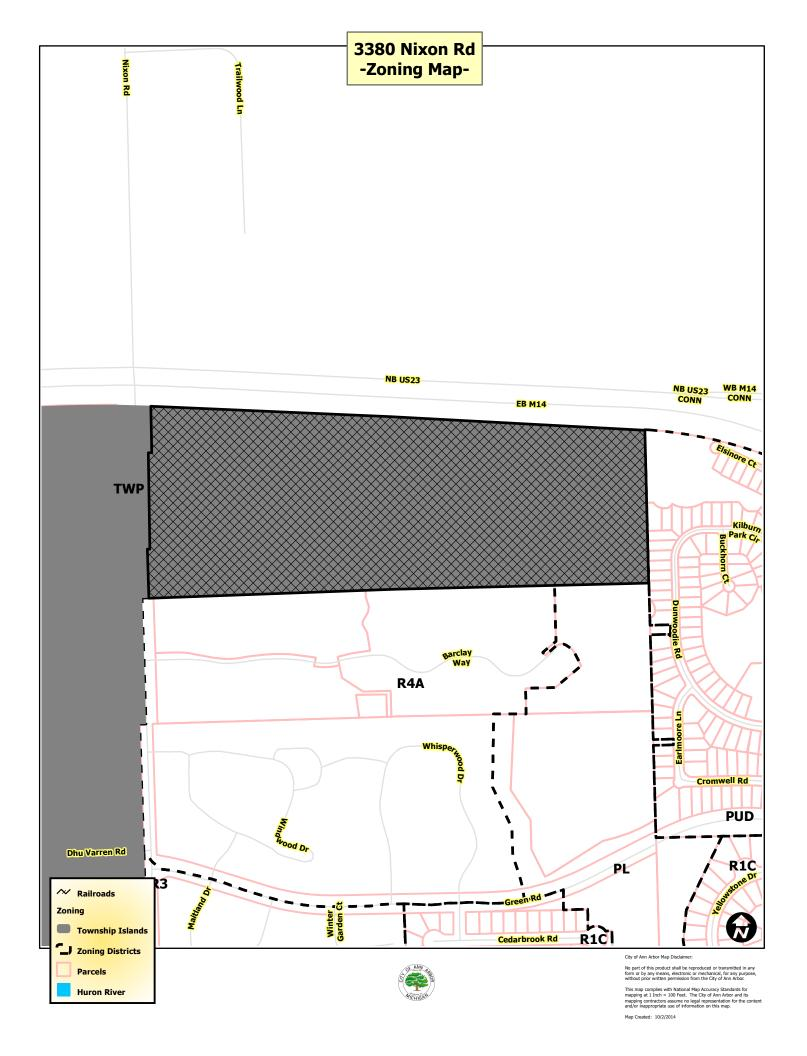
City Attorney
Project Management
Systems Planning
File No. SP13-030

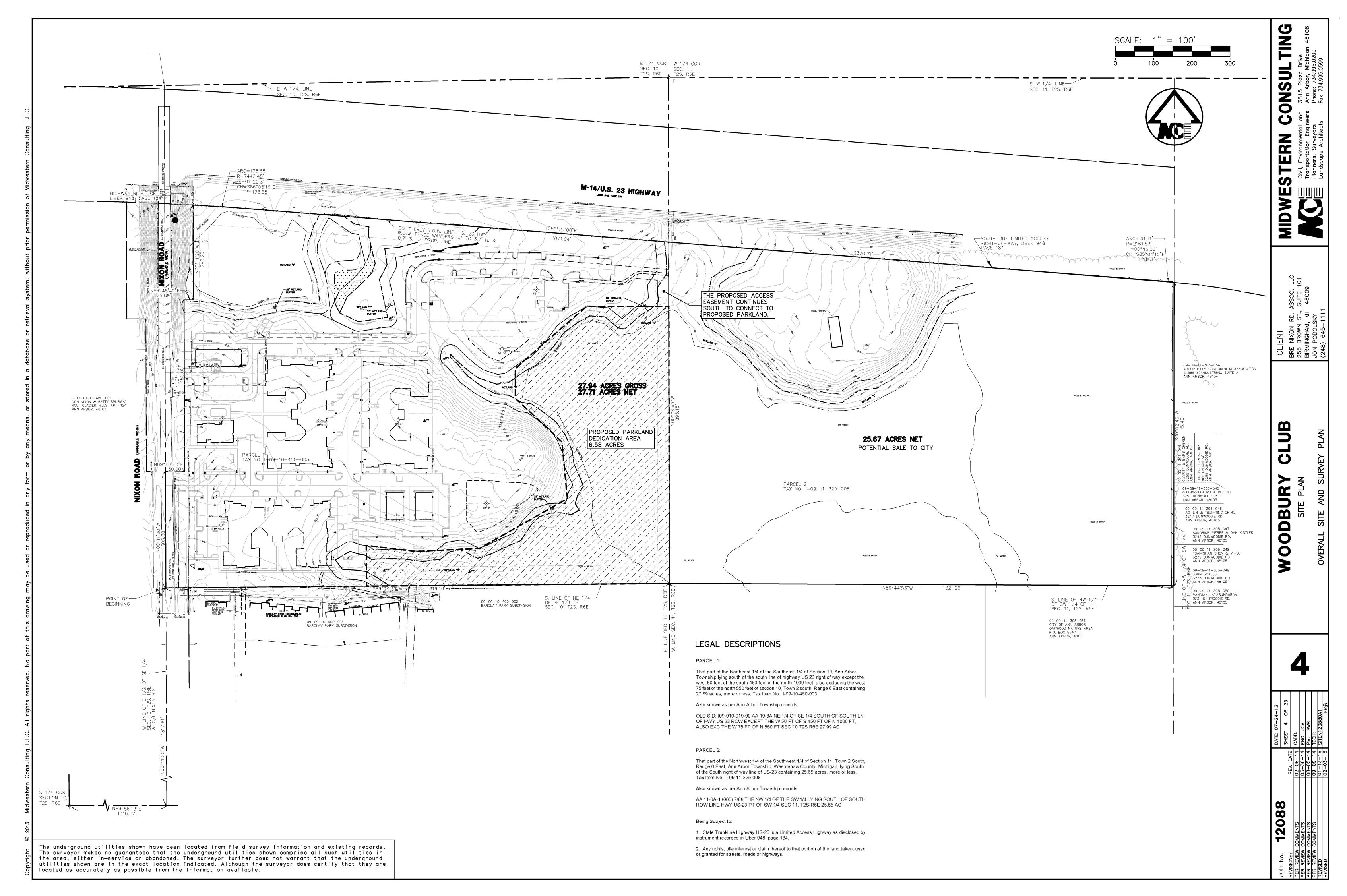
# 3380 Nixon Rd -Aerial Map-



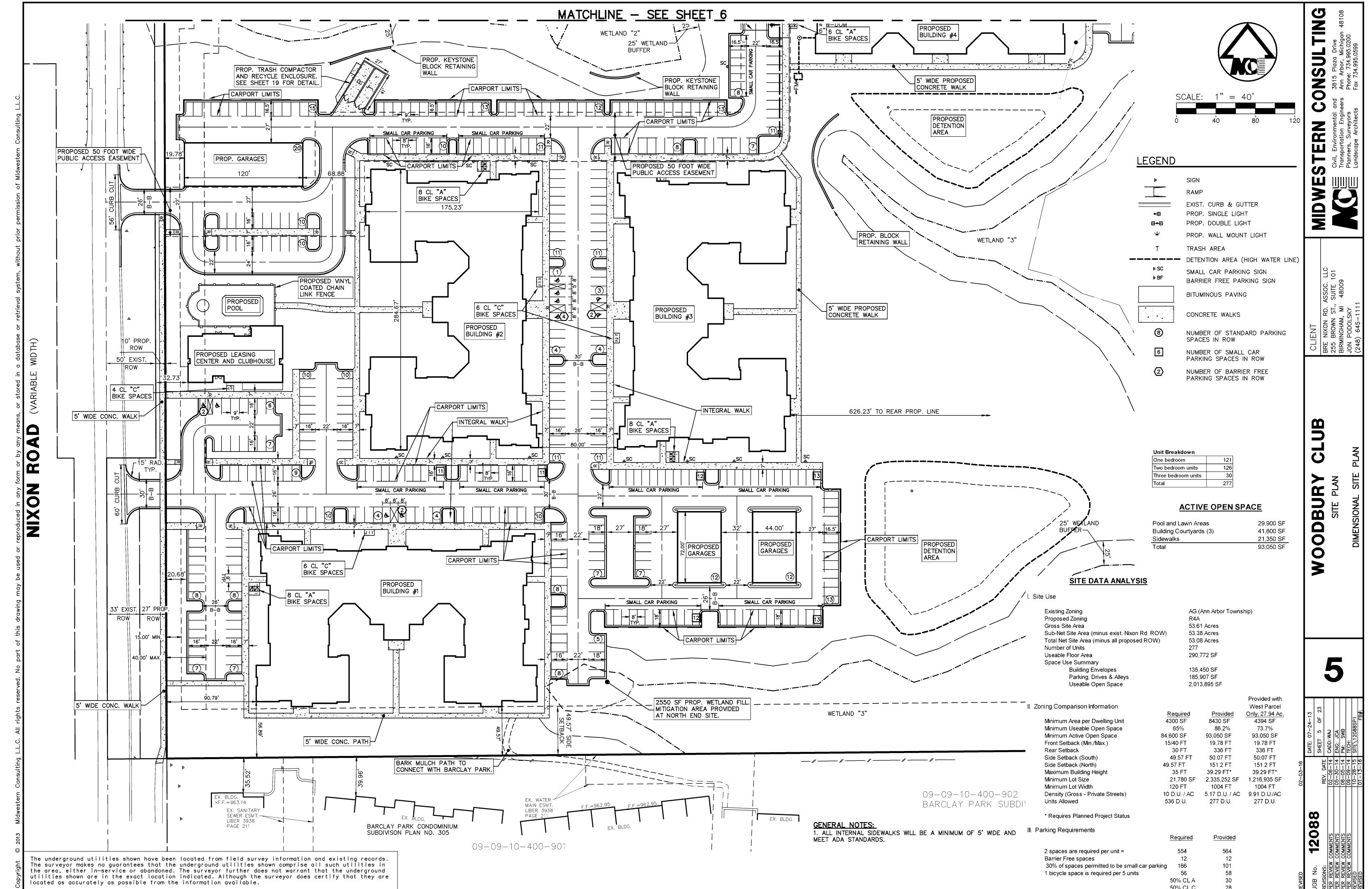
**Huron River** 

This map compiles with National Map Accuracy Standards for mapping at 1 inch = 100 Feet. The Cfty of Ann Arbor and its mapping contractors assume no legal representation for the content and/or inappropriate use of information on this map.

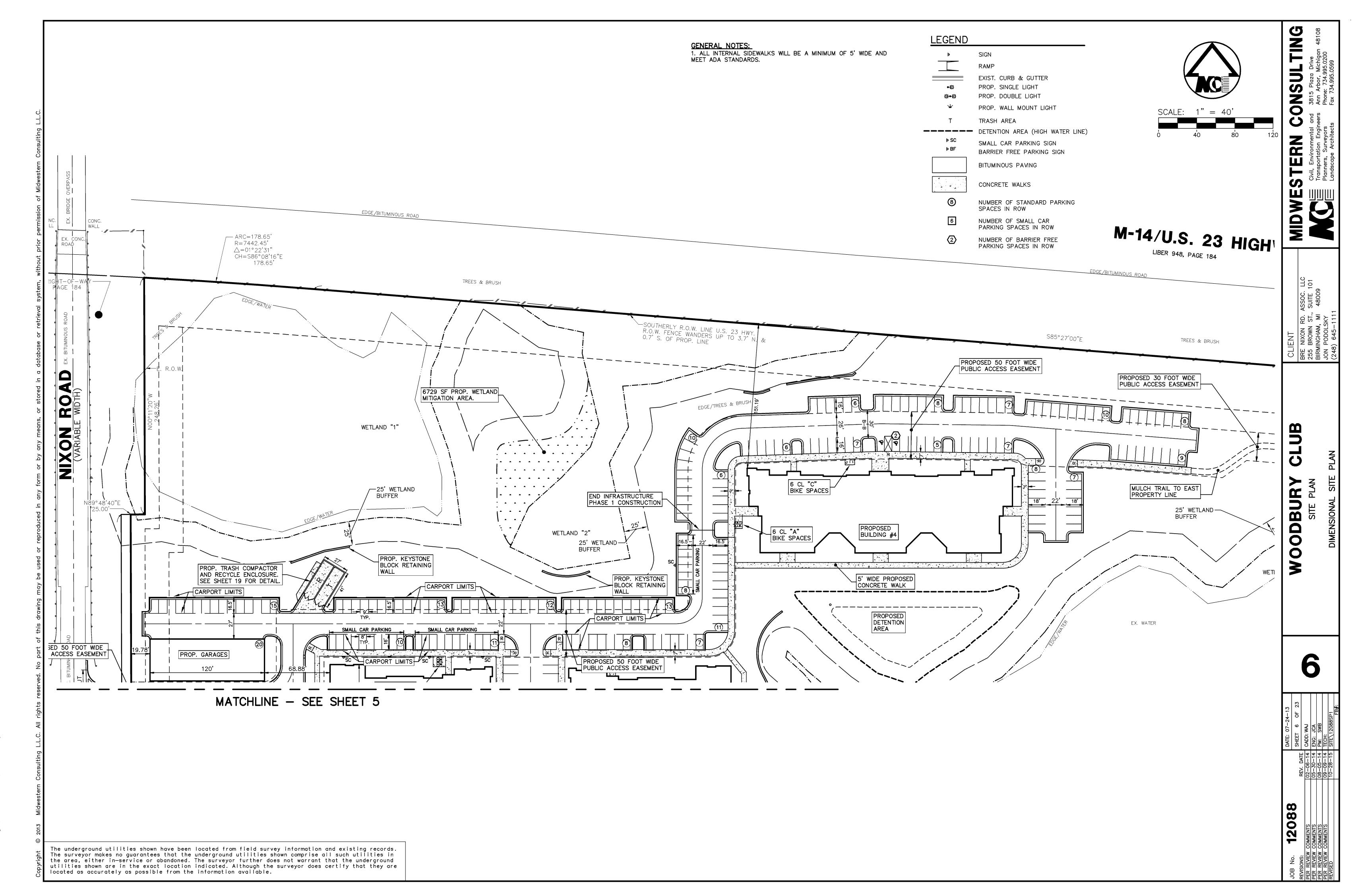




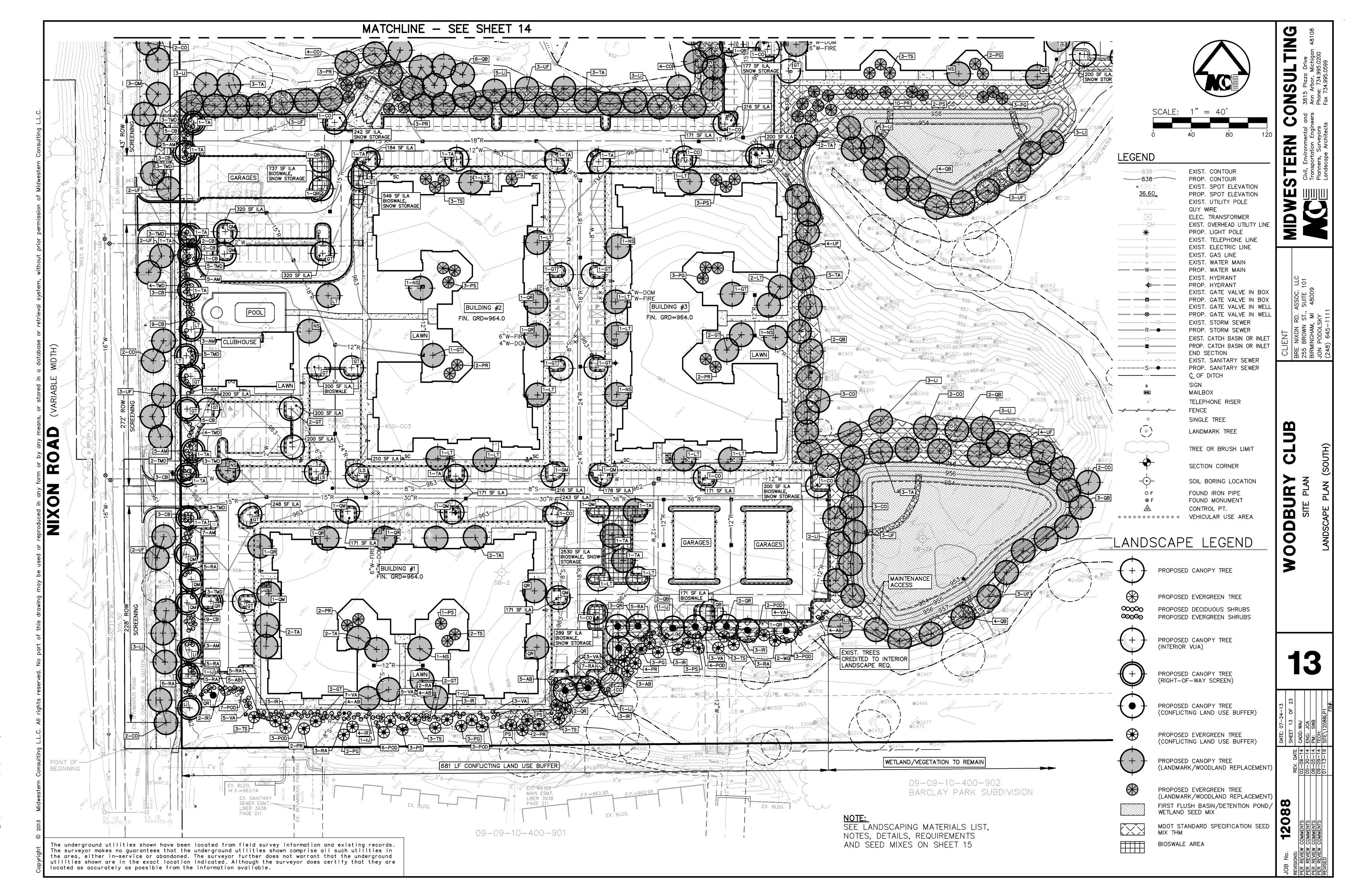
D-11000014 CADISTEL100000A1 4mm 04 9/3/2046 11-60-00 AM ICA D1 8/2 VID 22

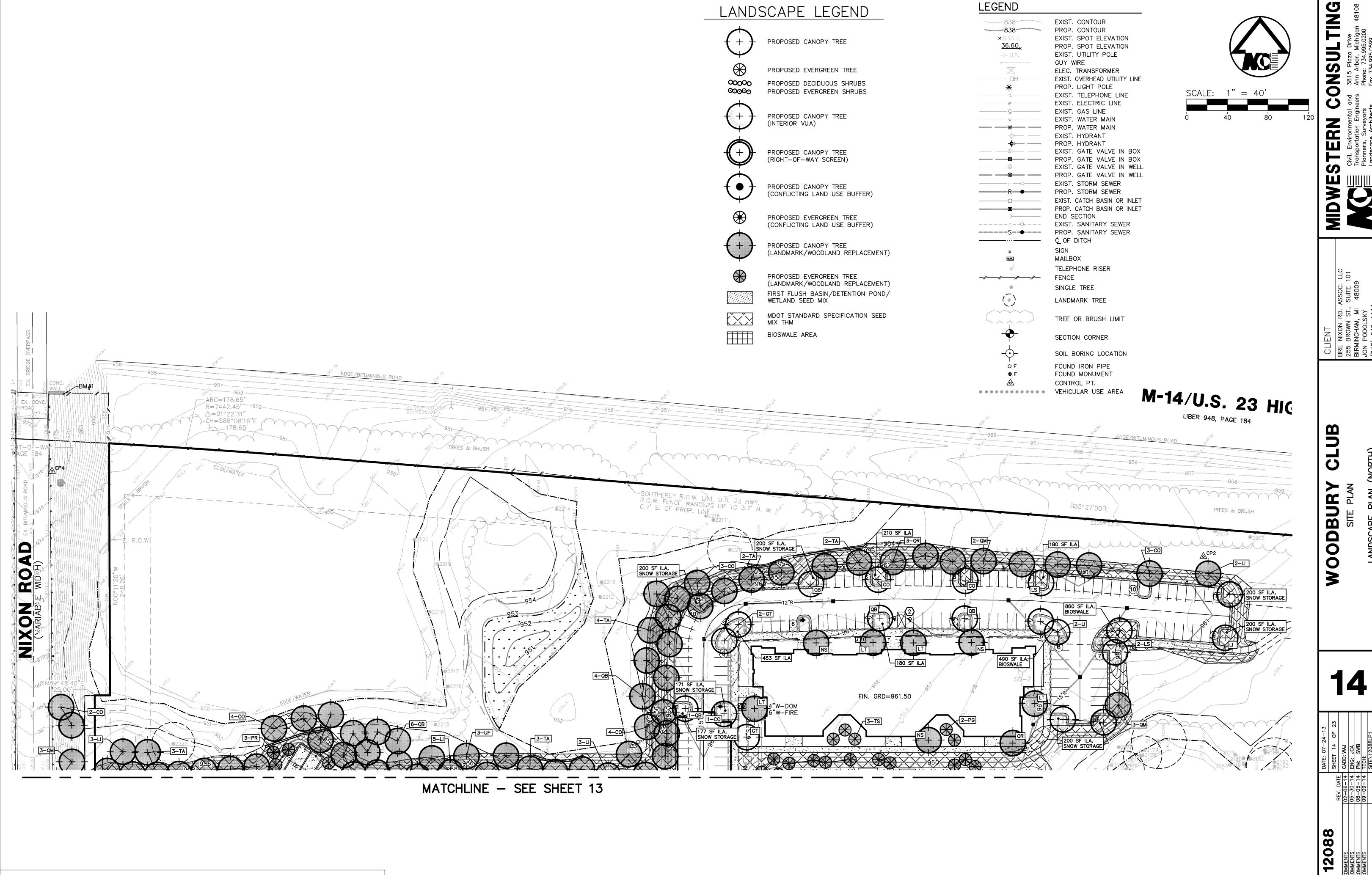


50% CL C



R:\12088\ACAD\SITE\12088SP1.dwg, 06, 1/13/2016 11:47:50 AM, JCA, D1-Size-KIP.pc3





The underground utilities shown have been located from field survey information and existing records.
The surveyor makes no guarantees that the underground utilities shown comprise all such utilities in
the area, either in—service or abandoned. The surveyor further does not warrant that the underground
utilities shown are in the exact location indicated. Although the surveyor does certify that they are
located as accurately as possible from the information available.





A-413

**HUMPHREYS & PARTNERS** ARCHITECTS L.P.

