PLANNING AND DEVELOPMENT SERVICES STAFF REPORT

For Planning Commission Meeting of September 7, 2016

SUBJECT: Circle K Site Plan for City Council Approval (1420 East Stadium Boulevard) File No. SP15-014

PROPOSED CITY PLANNING COMMISSION MOTION

The Ann Arbor City Planning Commission hereby recommends that the Mayor and City Council approve the Circle K Site Plan, subject to approval of one variance (driveway width) from the Zoning Board of Appeals.

STAFF RECOMMENDATION

Staff recommends that this petition be **approved**, because, with the requested variances, the development would limit the disturbance of natural features to the minimum necessary to allow a reasonable use of the land; comply with local, state and federal laws and regulations; would not cause a public or private nuisance; and would not have a detrimental effect on public health, safety or welfare.

LOCATION

The site is located on the southwest corner of East Stadium Boulevard and Packard Road (South Area, Mallets Creek Watershed).

SITE PLAN HISTORY

This site plan was postponed at the March 15, 2016 Planning Commission meeting in order to allow the petitioner time to address concerns mentioned by the Planning Commission. These concerns included: the location of the building within the rear setback (variance required), site lighting, canopy structure, and the driveway proximity to the intersection of Packard and West Stadium intersection.

The petitioner has responded by redesigning the site and moving the building toward the corner of Packard and East Stadium, utilizing the 10 foot minimum setback along Packard. As a result, the driveway to Packard has been shifted to the south, away from the intersection. Moving the building toward the intersection also eliminated the need for a rear setback variance; however, variances for both driveway widths are still required. The number of gas pumps has been reduced by two for a total of 6 pumps. The petitioner has also revised the supplemental photometric study that was submitted. All lights on the canopy are flush with the canopy ceiling at 15 feet in height. The canopy has a three foot high fascia that wraps the canopy and extends one foot below the height of the lights to provide additional screening.

DESCRIPTION OF PETITION

The petitioner seeks to demolish the existing 2,360 square foot gas station/convenience store building and construct a new 4,000 square foot, single-story gas station and convenience store with three gasoline dispensing pumps capable of servicing 6 cars. The building will be located at

Circle K Site Plan for City Council Approval September 7, 2016 Page 2

the corner of Packard and East Stadium, extending 100 feet south along Packard. There will be one pedestrian entrance to the building located on the west side facing the gas pumps. Exterior materials consist of mixture of brick and stone on all four sides. Faux or spandrel glass windows are located along the Packard and East Stadium building façades. The gasoline pumps will be covered by a 71 foot by 24 foot canopy which will be 14 feet high. There will be 15 vehicle parking spaces provided for the convenience store, plus an additional 6 spaces for vehicles at the gas pumps. A total of 8 Class C bicycle spaces (4 bicycle hoops) will be located along the northeast side of the building and adjacent to the building. Benches will also be provided in a small landscaped area at the corner of West Stadium and Packard. There is a sidewalk connection from the Packard Road sidewalk to the front of the building. A delivery and loading space has been designated along the south edge of the building adjacent to Packard.

There are currently 4 curb cuts leading to the site, two curb cuts will be removed as a result of this project.

Based on the total area of impervious surface on the site, the petitioner is required to provide first flush, bankfull and 100 year storm detention capacity. The storm water treatment system will be designed for infiltration and will be located under the parking lot along the East Stadium Boulevard frontage, in between the gas pumps and the front property line. There currently is no storm water management system for the site.

The underground storage tanks were replaced approximately 4 years ago and the petitioner was required to remediate any environmental contamination consistent with the standards of the Michigan Department of Environmental Quality.

There are eight landmark trees located on the site; six will be removed for construction or installation of required mitigation trees. All trees removed will be mitigated on site as required. The petitioner is required to bring the site up to current landscaping standards. This will result in right-of-way buffer vegetation, a 30 inch high screening wall along the front property line, and additional landscape islands and site landscaping, including 51 trees and 41 shrubs being added to the site.

The petitioner will construct a new 8 foot high wood fence along the south and western property lines for additional screening to the adjacent neighborhoods.

The site currently has two zoning designations P (Parking) and C3 (Fringe Commercial). The western third of the site is zoned P. Due to a deed restriction filed with the existing gas station construction, this area can never contain a structure of any type and must remain parking until said deed restriction is released. As a result, the building and gas canopy must be constructed on the remaining eastern two thirds of the site which is zoned C3; no rezoning is required.

The site plan as proposed requires that variances for both driveway widths be granted from the Zoning Board of Appeals (ZBA). The drives are designed wider than the maximum required width in order to allow for solid waste and gasoline tanker trucks to enter the site safely and most efficiently. Due to the unique constraints of the deed restriction for the western third of the site, vehicle circulation and the requirement for employees to have direct eye contact with the gas pumps, the petitioner feels the proposed site plan is the best to minimize impacts, including light pollution, to the neighborhood and address Planning Commission concerns.

SURROUNDING LAND USES AND ZONING

	LAND USE	ZONING
NORTH	Commercial	C3 (Fringe Commercial District)
EAST	Commercial	C3 (Fringe Commercial District)
SOUTH	Residential	R1C (Single-Family Residential District)
WEST	Residential	R1C (Single-Family Residential District)

COMPARISON CHART

		EXISTING	PROPOSED	REQUIRED
Zo	oning	C3 (Fringe Commercial District) and P (Parking)	C3 (Fringe Commercial District) and P (Parking)	С3
G	ross Lot Area	37,589 sq ft	37,589 sq ft	6,000 sq ft MIN
	oor Area in % of t Area	6.3% (2,360 sf)	11% (4,000 sf)	200% MAX
	Front (East Stadium)	45.85 ft	10 ft	10 ft MIN 25ft MAX
tbacks	Front (Packard)	44.90 ft	10 ft	10 ft MIN 25ft MAX
Se	Side(s)	119.95 ft	48 ft	0 ft MIN
	Rear	62.40 ft	158 ft	30 ft MIN (adjacent to res.)
He	eight	15 ft/1 story	23 ft/1 story	55 ft/4 stories MAX
	arking - Itomobiles	13 spaces	15 spaces 6 spaces (gas pumps)	17 spaces MIN
Pa	arking – Bicycles	None	8 spaces – Class C	2 spaces MIN total - Class C

HISTORY

The existing building was constructed in the mid-1950's and no site plan exists on file. It has been used continually as a gas station/convenience store since that time.

PLANNING BACKGROUND

The <u>City of Ann Arbor Master Plan: Land Use Element</u> identifies this parcel as part of the South Area and recommends continued commercial uses. The plan contains design recommendations for commercial development, including the use of masonry, extensive landscaping, reduced setbacks along the street and public access linkage.

Circle K Site Plan for City Council Approval September 7, 2016 Page 4

The Non-motorized Transportation Plan recommends eliminating unnecessary curb cuts and ensuring adequate non-motorized access to the site. Packard Road was recently resurfaced, as a result, there is a street cut moratorium in effect until 2018.

STAFF COMMENTS

Systems Planning (Engineering) - There is no sanitary mitigation required for this project.

<u>Systems Planning (Landscaping)</u> – It appears several trees adjacent to the southern property line could be saved through construction. Preservation of these trees would also align with some requests of some adjacent property owners. While the petitioner has shown the required mitigation for these trees, if the trees are saved, the overall mitigation required would be reduced accordingly.

<u>Planning</u> – Over the last couple years, the petitioner has worked through many different versions of the plan in order to address concerns of the neighborhood and city staff, while working with unique constraints of the proposed use and existing deed restriction. In March 2016, Planning Commission offered comments which resulted in additional revisions and the redesigned plan. Staff does support the site plan and requested variances for driveway widths as presented. However, staff has expressed concerns about the building elevations facing East Stadium and Packard. While the use of materials and varied elevations offers some relief from a 'blank wall', staff has recommended the use of real windows, instead of spandrel glass, and possibly public entrance along Packard to help activate the Packard frontage. The building will be constructed with brick and stone elements with a flat roof. The majority of vehicle parking is facing the building that will help to screen the neighborhood from headlights as well as some site lighting.

Site lighting, in particular canopy lighting, was a major concern for the adjacent neighbors. In order to address this concern, the petitioner has lowered the canopy to the minimum height possible and recessed canopy lighting and will not light the exterior of the canopy. They have also submitted an extensive photometric plan conducted by an outside consultant. The plan details lighting levels and fixtures that reduce light pollution beyond the code requirement. The lighting plan uses fixtures and screening to reduce off site light trespass; these elements are part of the submitted site plan and must be constructed as shown on the plan.

The proposed site design and redevelopment is consistent with the <u>Master Plan: Land Use</u> <u>Element</u> retail design recommendations, including the use of masonry, pedestrian access, extensive landscaping, and reduced setbacks along the street. The site provides public access linkages from the public sidewalks to the proposed building.

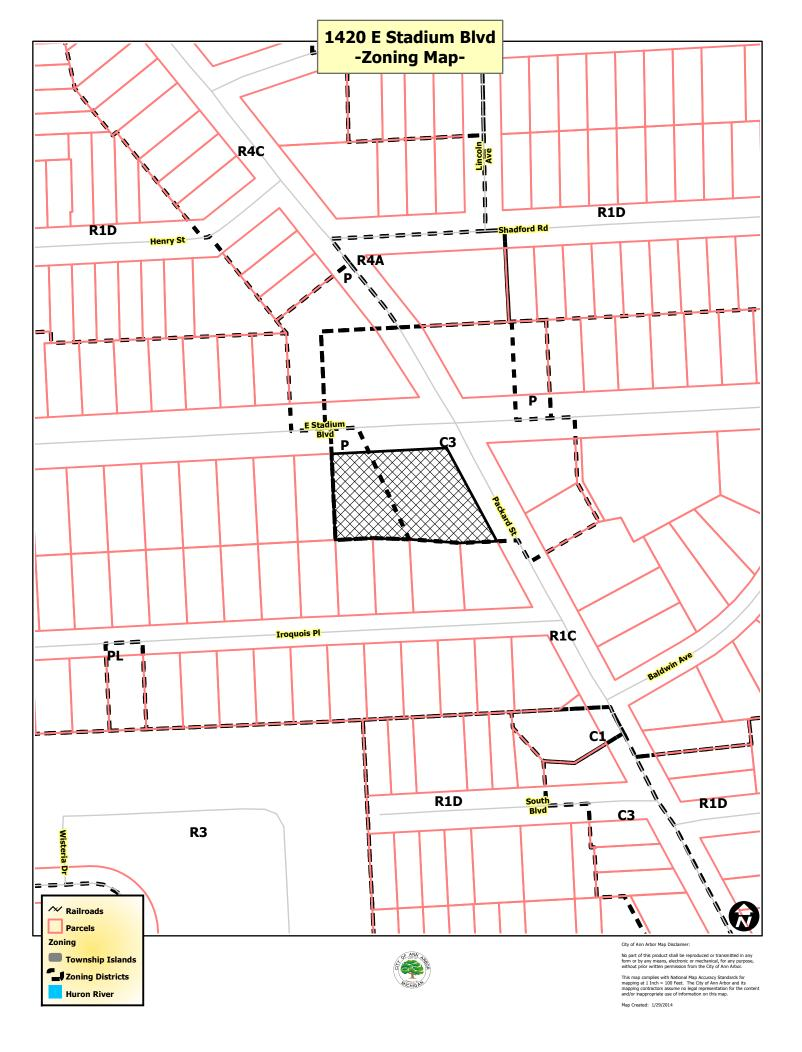
Prepared by Matt Kowalski Reviewed by Brett Lenart mg

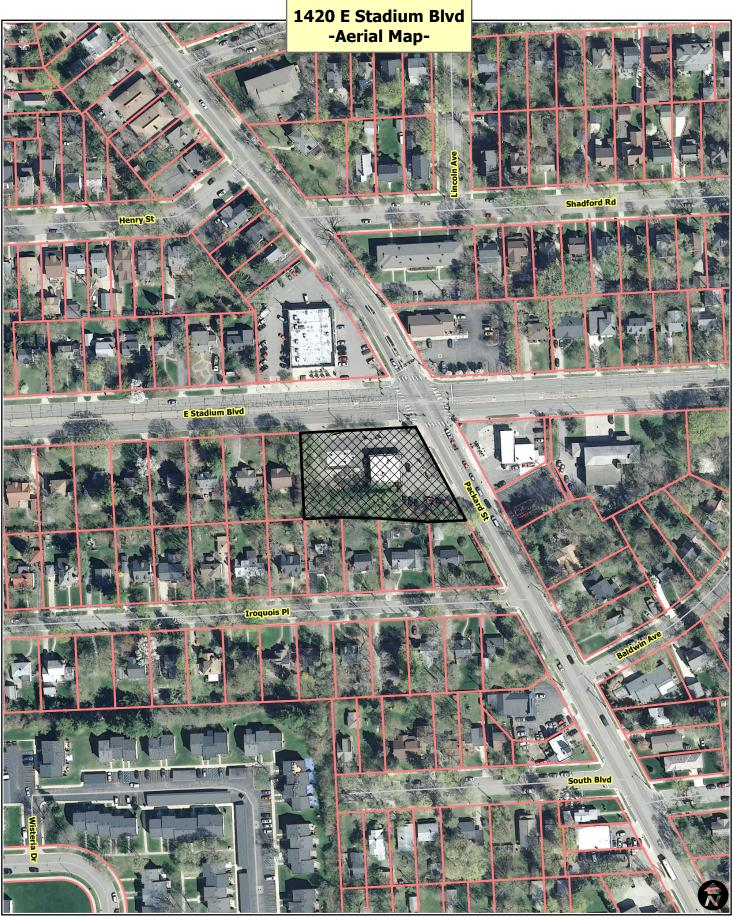
Attachments: Parcel/Zoning Map Aerial Photo Site Plan Landscape Plan Circle K Site Plan for City Council Approval September 7, 2016 Page 5

> Elevations 3/15/16 Planning Staff Report 3/15/16 Site Plan

- c: Petitioner: Todd Quatro Quatro Construction LLC 201 North Park Street Ypsilanti, MI 48198
 - Owner: Richard Lawrence Circle K 1420 East Stadium Ann Arbor, MI 48104

City Attorney Systems Planning File No. SP15-014





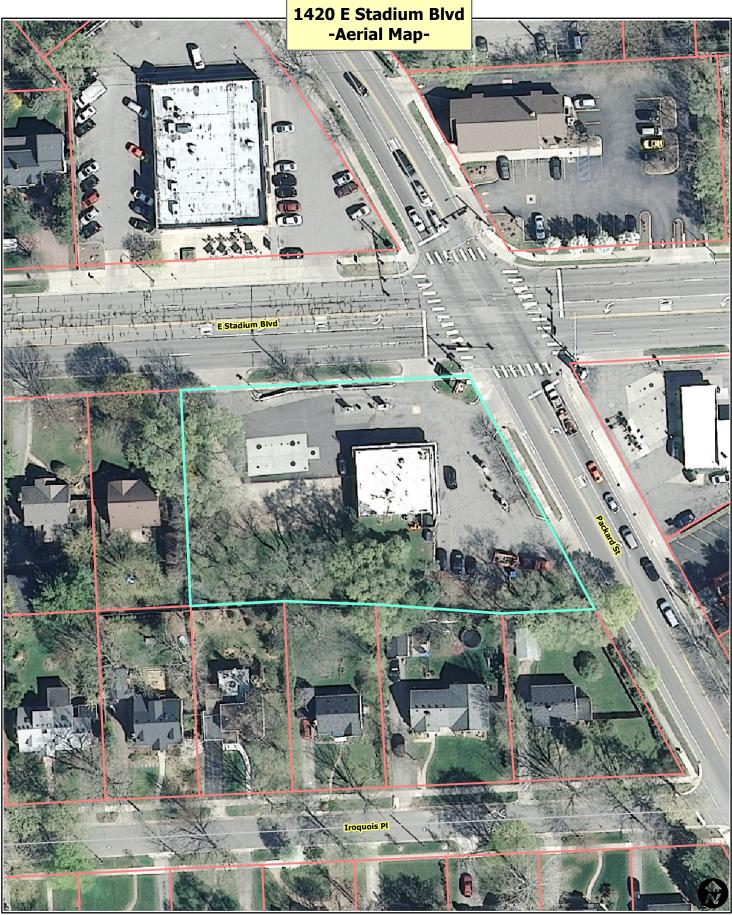
~	Railroads
	Parcels
	Huron Rive



City of Ann Arbor Map Disclaimer:

No part of this product shall be reproduced or transmitted in any form or by any means, electronic or mechanical, for any purpose, without prior written permission from the City of Ann Arbor.

This map complies with National Map Accuracy Standards for mapping at 1 Inch = 100 Feet. The City of Ann Arbor and its mapping contractors assume no logal representation for the content and/or inappropriate use of information on this map. Map Created: 1/29/2014



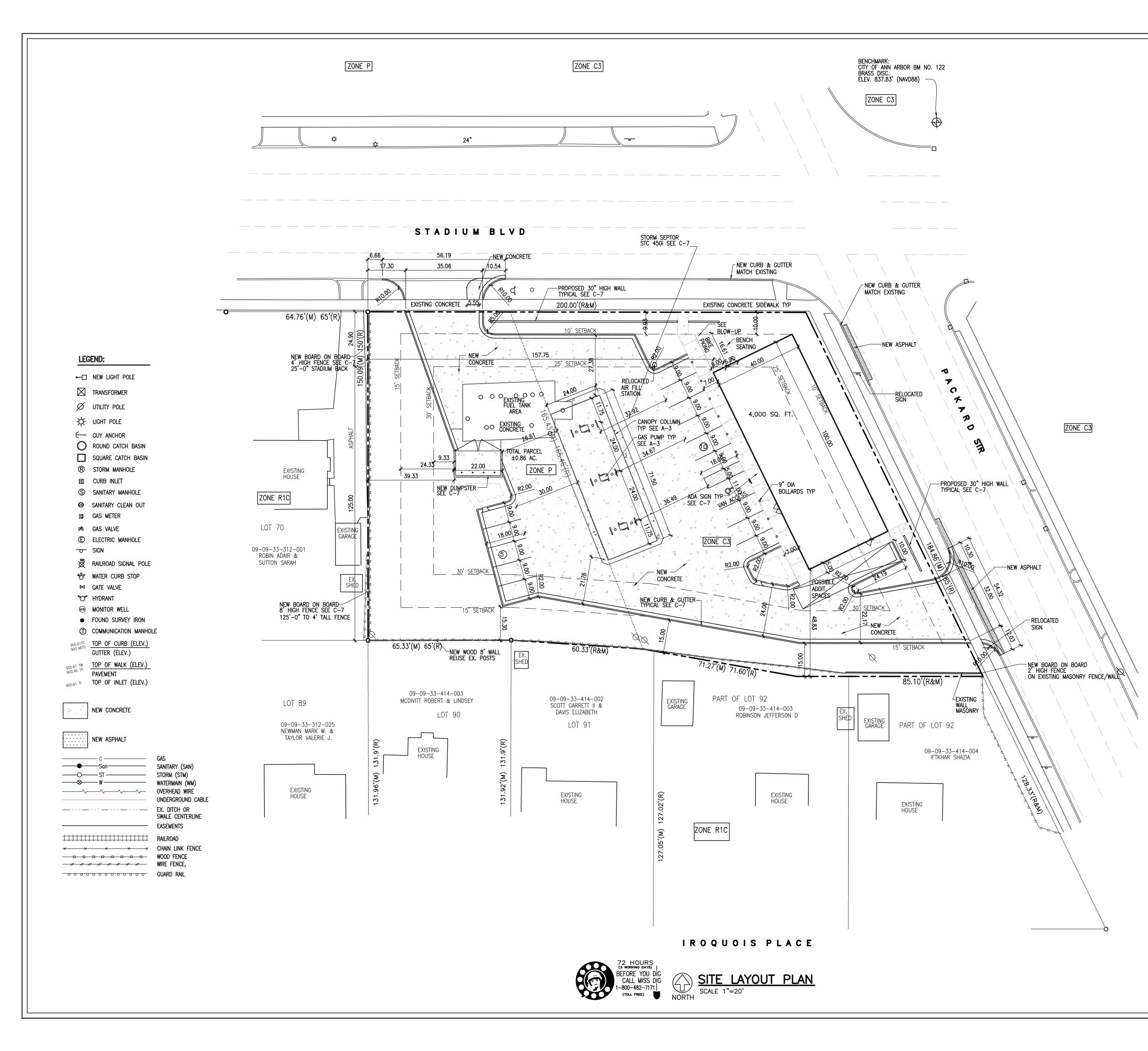




City of Ann Arbor Map Disclaim

No part of this product shall be reproduced or transmitted in any form or by any means, electronic or mechanical, for any purpose without prior written permission from the City of Ann Arbor.

This map complies with National Map Accuracy Standards for mapping at 1 Inch = 100 Feet. The City of Ann Arbor and its mapping contractors assume no legal representation for the content and/or mappropriate use of information on this map. Map Created: 1/29/2014



STADIUM PROVINCE SITE THIS DRAWING IS AND SHALL

1. THE CONSTRUCTION COVERED BY THESE PLANS SHALL CONFORM TO THE CITY OF ANN ARBOR PUBLIC SERVICES DEPARTMENT STANDARD SPECIFICATIONS, WHICH ARE INCLUDED BY REFERENCE. 2. THE OMISSION OF ANY STANDARD DETAIL DOES NOT RELIEVE THE CONTRACTOR OF THEIR OBLIGATION TO CONSTRUCT ITEMS IN COMPLETE ACCORDANCE WITH THE PUBLIC SERVICE STANDARD SPECIFICATIONS.

> NO EXTERIOR MUSIC OR AUDIO USE EXCEPT NECESSARY COMMUNICATION BETWEEN CUSTOMER AND ATTENDANT.

NOTE:

NOTES:

THE SIDEWALK AT THE DRIVE APPROACH SHALL "CARRY-THROUGH" THE APPROACH, AND NOT RAMP DOWN.

NOTE: PER CHAPTER 49, SECTION 4:58 OF THE CITY CODE, ALL SIDEWALKS ARE TO BE KEPT AND MAINTAINED IN GOOD REPAIR BY THE OWNER OF THE LAND ADJACENT TO AND ABUTTING THE SAME. PRIOR TO THE ISSUANCE OF THE FINAL C OF O FOR THIS SITE, ALL EXISTING SIDEWALKS IN NEED OF REPAIR MUST BE REPAIRED IN ACCORDANCE WITH CITY STANDARDS.

SIDEWALKS CONSTRUCTED IN THE PUBLIC RIGHT-OF-WAY SHALL MEET ALL REQUIREMENTS AND GUIDELINES AS SET FORTH IN THE ADA STANDARDS FOR ACCESSIBLE DESIGN. DETAILED CONSTRUCTION PLANS FOR NEW SIDEWALK, INCLUDING BOTH LONGITUDINAL AND TRANSVERSE GRADES, AND SPECIFICALLY INFORMATION CONCERNING RAMPS, WILL BE SUBMITTED TO PROJECT MANAGEMENT FOR REVIEW AND APPROVAL AT THE CONSTRUCTION PLAN STAGE. MANY OF THE DETAILS CONCERNING GRADES WILL BE WORKED OUT DURING THE SITE PLAN STAGE IN ORDER TO GAIN GRADING PLAN APPROVAL.

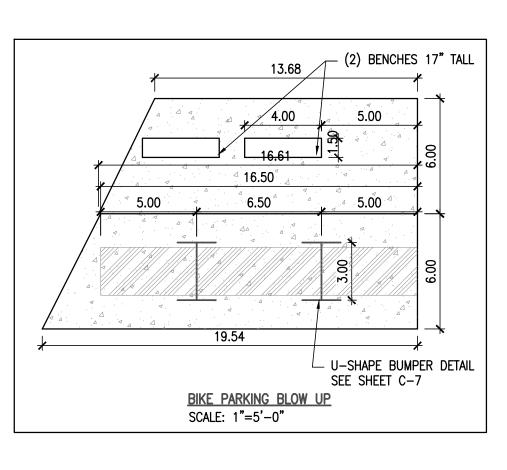
DESCRIPTION	REQUIRED	EXISTING	PROPOSED	NOTE
ZONING	C3	P/C3	P/C3	
FRONT YARD-BLDG	10.00/25.00	45.85/44.90	10/10	
SIDE YARD	30.00	119.95	48	
REAR YARD	30.00/30.00	119.95/62.40	158/48.83	
PARKING	20	13 PK 8 PUMP	15 PK 6 PUMP	
PARKING SPACE	9x18	9x18	9x18	
HC PARKING	1	1	1	
PARKING AISLE	22.0	22.0	22-36	
BICYCLE PARKING	1C	0	2C	SERVICES 4 BIKES
MAXIMUM HEIGHT	55	15.4	19.2	
STORIES	4 MAX	1	1	
MIN SITE AREA	6000	37,589 SQFT	37,589 SQFT	
MAX FLOOR RATIO	200%	6.3%	10.0%	
MIN WIDTH	60	150	150	
BLD AREA		2360	4000	

PARKING CALCULATIONS: 1 SPACE PER 200 SQ.FT. OF FLOOR AREA: 4000/200 = 20 SPACES REQUIRED

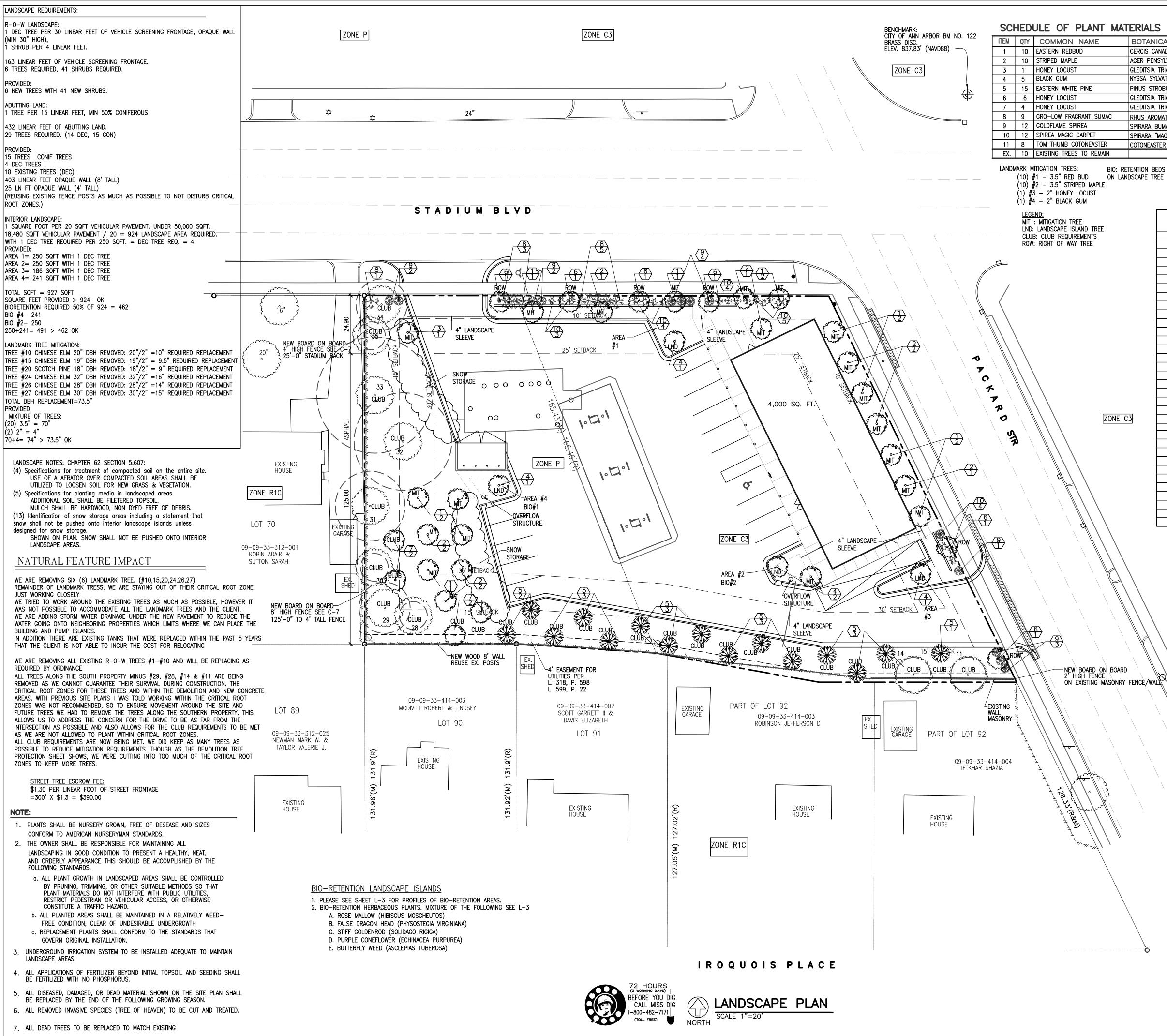
HOURS OF OPERATION: 24 HR

PARCEL ID#09-09-33-414-006

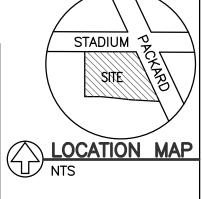
LEGAL DESCRIPTION: LOTS 71 & 72 FRISINGER LAND CO SECOND SUBD



	EXPRESSED WRIT OF QUATRO CON	CTION LLC.	
Y AP	ROBERT NOE Architecture	9103 N.UNION #135 TECUMSEH, MI 49286	(734)693–0852
	QUATRO CONSTRUCTION LLC *DESIGN BUILD CONTRACTOR* COMMERCIAL/INDUSTRIAL/RESIDENTIAL	201 NORTH PARK STREET YPSILANTI, MI. 48198	PHUNE (/34)483-//3/, FAX (/34)483-/8/3
	CIRCLE-K GAS STATION	1420 EAST STADIUM BLVD	ANN ARBOR, MI 48104
	ISSUE 2/19/15 03/09 2/23/15 04/12 3/3/15 04/25 3/27/15 05/03 9/24/15 06/09 12/10/15 06/16 12/24/15 07/12 12/28/15 01/04/16 01/22/16 02/22/16 DRAWN BY: CHECKED BY: APPROVED BY: ARCHITECTURAL S	P/16 2/16 3/16 3/16 3/16 2/16 R.S. R.N. R.N./T.Q.	
	PROJECT NO.: 20 SHEET TITLE: SITE LAYO PLAN SHEET NO.: C-3	621 DUT	



BOTANICAL NAME	SIZE	ROOT	REMARKS
ERCIS CANADENSIS	3.5" CAL	B&B	MITIGATION
CER PENSYLVANICUM	3.5" CAL	B&B	MITIGATION
LEDITSIA TRIACANTHOS	2" CAL	B&B	MITIGATION
YSSA SYLVATICA	2" CAL	B&B	(4) LANDSCAPE ISLAND, (1) MITIGAT
INUS STROBUS	7' TALL	B&B	CLUB REQ.
LEDITSIA TRIACANTHOS	2" CAL	B&B	R-O-W SCREEN
LEDITSIA TRIACANTHOS	3.5" CAL	B&B	CLUB
HUS AROMATICA "GRO-LOW"	3 GAL	B&B	R-O-W SCREEN
PIRARA BUMALDA 'GOLDFLAME'	3 GAL	POT	R-O-W SCREEN
PIRARA "MAGIC CARPET"	3 GAL	POT	R-O-W SCREEN
OTONEASTER APICULATUS "TOM THUMB"	3 GAL	POT	R-O-W SCREEN



BIO: RETENTION BEDS LANDSCAPE SHOWN ON LANDSCAPE TREE PROTECTION PLAN L-3

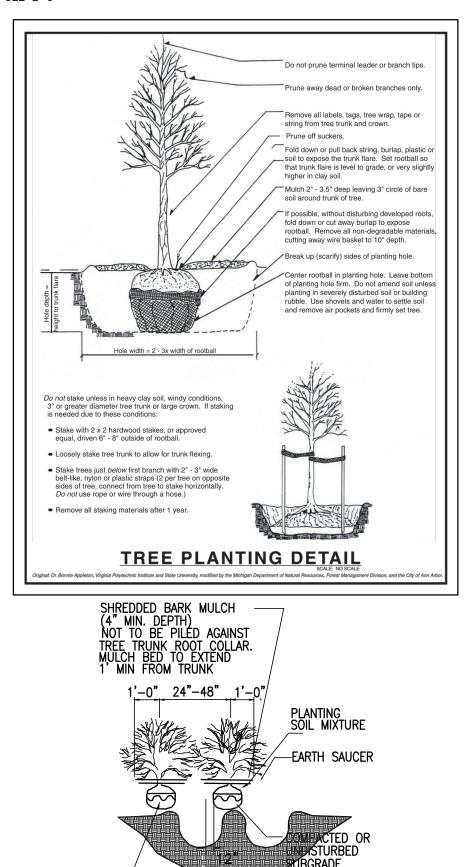
NOTE: IF AT TIME OF INSTALLATION ANY TREE IS UNAVAILABLE IN THE SIZE LISTED, ALTERNATIVES MUST BE APPROVED BY CITY OF ANN ARBOR.

TREE CHART	LM	DBH	CONDITION	KEPT/REMOVE/RELOCATE
1- SHADE MASTER HONEYLOCUST 10" CAL	N	11.5"	GOOD	1- 'REMOVE
2- SHADE MASTER HONEYLOCUST 10" CAL	N	8.5"	GOOD	2- 'REMOVE
3- SHADE MASTER HONEYLOCUST 10" CAL	N	9"	GOOD	3- 'REMOVE
4- SHADE MASTER HONEYLOCUST 10" CAL	N	8"	GOOD	4- 'REMOVE
5- SHADE MASTER HONEYLOCUST 10" CAL	N	10.2"	GOOD	5- 'REMOVE
6- SHADE MASTER HONEYLOCUST 10" CAL	N	8"	GOOD	6- 'REMOVE
7- SHADE MASTER HONEYLOCUST 10" CAL	N	9"	GOOD	7- 'REMOVE
8- SHADE MASTER HONEYLOCUST 10" CAL	N	10"	GOOD	8- 'REMOVE
9- SHADE MASTER HONEYLOCUST 12" CAL	N	11"	GOOD	9- 'REMOVE
10- CHINESE ELM 12" CAL	Y	20"	FAIR	10- 'REMOVE
11– CHINESE ELM 10" CAL	N	7.5"	FAIR	11– 'KEPT
12– CHINESE ELM 16" CAL	N	13"	FAIR	12- 'REMOVE
13- AMERICAN ELM 12" CAL	N	17"	POOR	13- 'REMOVE
14- AMERICAN ELM 8" CAL	N	11.5"	FAIR	14– 'KEPT
15– CHINESE ELM 16" CAL	Y	19"	FAIR	15- 'REMOVE
16- NORWAY MAPLE 6" CAL	N	6"	DEAD	16- 'REMOVE
17- AMERICAN ELM 8" CAL	N	10"	FAIR	17- 'REMOVE
18- AMERICAN ELM 16" CAL	N	9"	FAIR	18- 'REMOVE
19- CLUMP MULBERRY - 4"-8"CAL	N	8"	GOOD	19- 'REMOVE
20- SCOTCH PINE 20" CAL	Y	18"	GOOD	20- 'REMOVE
21- SCOTCH RED PINE 20" CAL	N	16"	GOOD	21- 'REMOVE
22- SCOTCH RED PINE 12" CAL	N	14"	GOOD	22- 'REMOVE
23- BUCKTHORN 6" CAL	N	6"	POOR	23- 'REMOVE
24- CHINESE ELM 70" CAL	Y	32"	GOOD	24- 'REMOVE
25- HONEY SUCKLE SHRUB	N	SHRUB		25– 'SHRUB KEPT
26- CHINESE ELM 40" CAL	Y	28"	FAIR	26- 'REMOVE
27- CHINESE ELM 60" CAL	Y	30"	FAIR	27- 'REMOVE
28- BOX ELDER 2-6" CAL	N	2"	GOOD	28– 'KEPT
29- MULBERRY 26" CAL	N	11"	FAIR	29– 'KEPT
30- NORWAY MAPLE 6" CAL	N	6"	GOOD	30- 'KEPT
31– POPLAR 18" CAL	N	15"	GOOD	31– "KEPT
32- CHINESE ELM 24" CAL	Y	21"	FAIR	32- " KEPT
33– CHINESE ELM 26" CAL	Y	25"	FAIR	33– "KEPT
34- SHADE MASTER HONEY LOCUST 14" CAL	N	11"	GOOD	34– "KEPT
35- SHADE MASTER HONEY LOCUST 6" CAL	N	3"	GOOD	35- "KEPT

*CHART UPDATED PER ARBORIST VISIT TO SITE 9-28-15 NOTES:

1. NO TREE PROPOSED TO REPLACE INVASIVE TREES. LM=LANDMARK TREE

2. ROOT PROTECTION FENCE SEE L-3

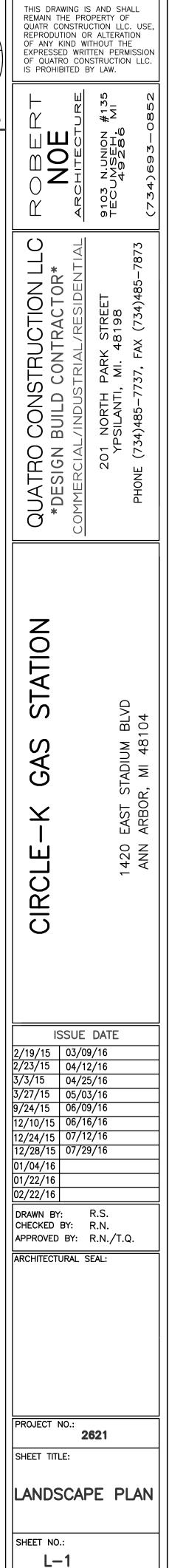


- TURN BACK TOP 1/3 OF BURLAP (REMOVE SYNTHETIC WRAP

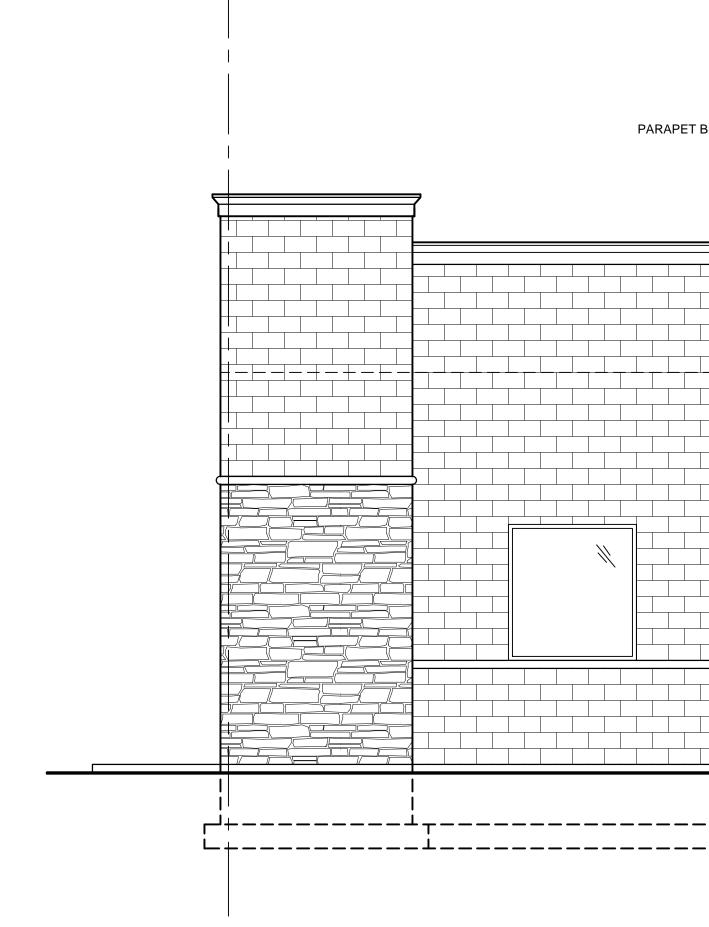
COMPLETELY)

N.T.S.

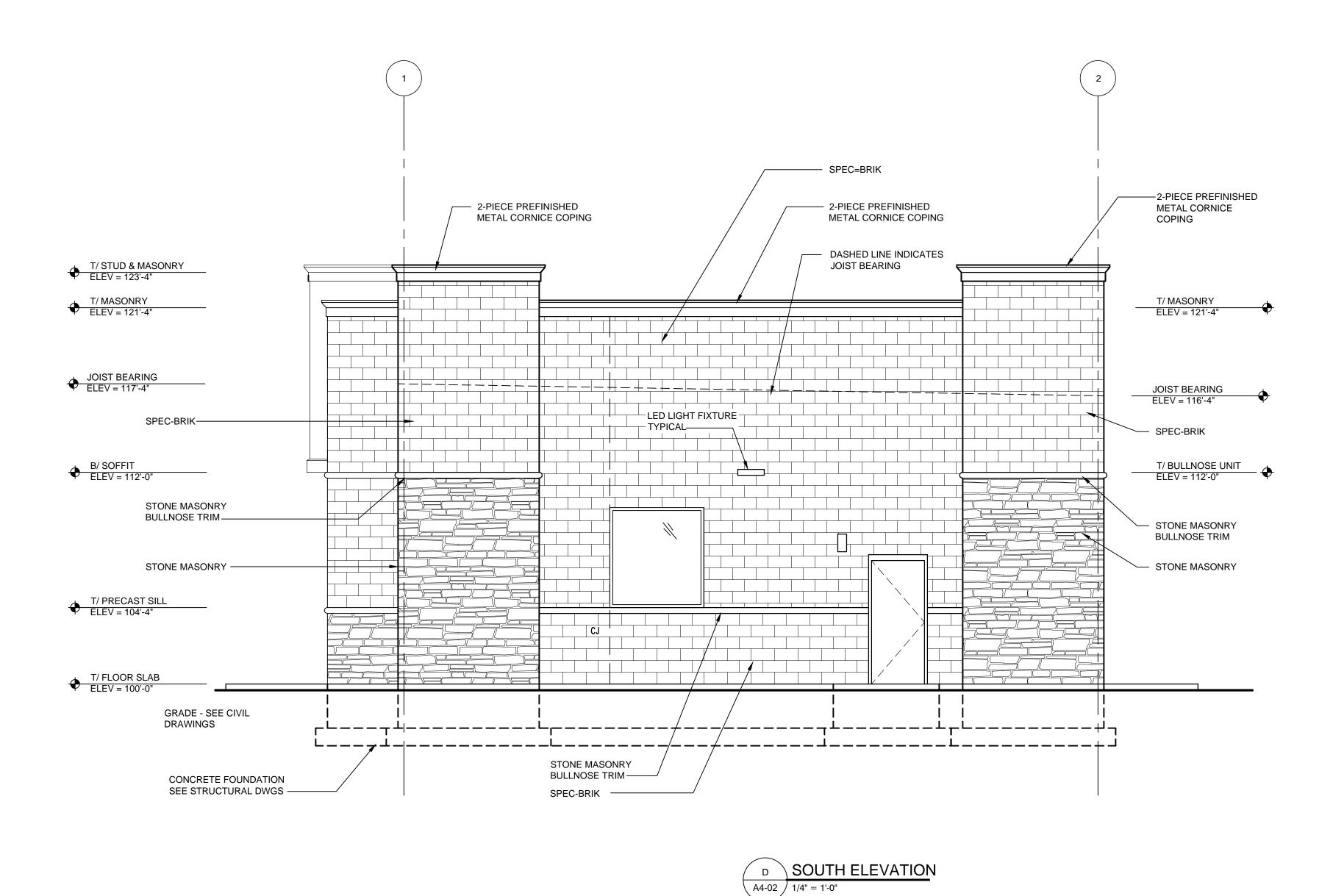
TYP. SHRUB PLANTING DETAIL

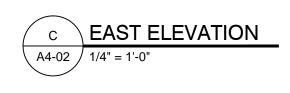


NOTE: ALL WINDOWS NOT ALONG FRONT FACE (WEST ELEVATION) ARE SPANDREL OR EQUAL FAUX WINDOW.



(G)





BEYOND	

EXTERIOR FINISHES:

- 1. METAL COPING MANUFACTURER: METAL ERA PRODUCT: CREATIVE DESIGN CORNICE COLOR: DARK BRONZE
- 2. MASONRY & MORTAR MANUFACTURER: OBERFEILDS PRODUCT: SPEC-BRIK COLOR: CONCORD BLEND MORTAR: CEMEX RICH COLOR BASF RHEOPEL MORTAR ADMIXTURE W/ INTEGRAL WATER REPELLANT. COLOR: AS SELECTED BY ARCHITECT
- 3. STONE MASONRY MANUFACTURER: NORTHFIELD BLOCK (OLDCASTLE) PRODUCT: WATERFORD STONE COLOR: SUNSET BEIGE PATTERN: ASHLAR PROVIDE CORNER RETURNS, STONE MASONRY BULLNOSE

TRIM AND SILLS MORTAR: CEMEX RICH COLOR BASF RHEOPEL MORTAR ADMIXTURE W/ INTEGRAL WATER REPELLANT. COLOR: AS SELECTED BY ARCHITECT

- 4. <u>EIFS</u> MANUFACTURER: DRIVIT PRODUCT: 2" THICK OUTSULATION PLUS MD SYSTEM COLORS: E-1 SW 6115 TOTALLY TAN E-2 SW6090 JAVA E-3 SW4081 SAFETY RED
- 5. PAINTED HOLLOW METAL DOORS AND FRAMES MANUFACTURER: SHERWIN WILLIAMS PAINT: (1) COAT SHERWIN-WILLIAMS PROCRYL UNIVERSAL ACRYLIC PRIMER AND TWO (2) COATS SHERWIN-WILLIAMS A-100 EXTERIOR ACRYLIC LATEX-SATIN COLOR: SW6095 TOASTY
- 6. <u>GLAZING</u> MANUFACTURER: OLDCASTLE BUILDING ENVELOPE PRODUCT: 1" INSULATING GLASS:

EXTERIOR LITE: 1/4" PPG SOLARGRAY INTERIOR LITE: 1/4" PPG SOLARBAN 60 ON CLEAR LOW-E #3 CAVITY: 1/2" AIR FILL 7. STOREFRONT

MANUFACTURER: KAWNEER OR APPROVED EQUAL PRODUCT: VG 451T/CENTER GLASS, THERMALLY BROKEN FRAMING SYSTEMS WITH 1" INSULATED, TEMPERED SAFETY GLASS. COLOR: DARK BRONZE ANNODIZED.

Α

BUILDING MATERIAL CALCULATIONS:

SOUTH ELEVATION TOTAL = 1297 S.F. STOREFRONT WINDOWS = 68 S.F.

STONE MASONRY = 209 S.F. BRICK MASONRY = 1020 S.F.

EAST ELEVATION TOTAL = 2066 S.F. STOREFRONT WINDOWS = 136 S.F

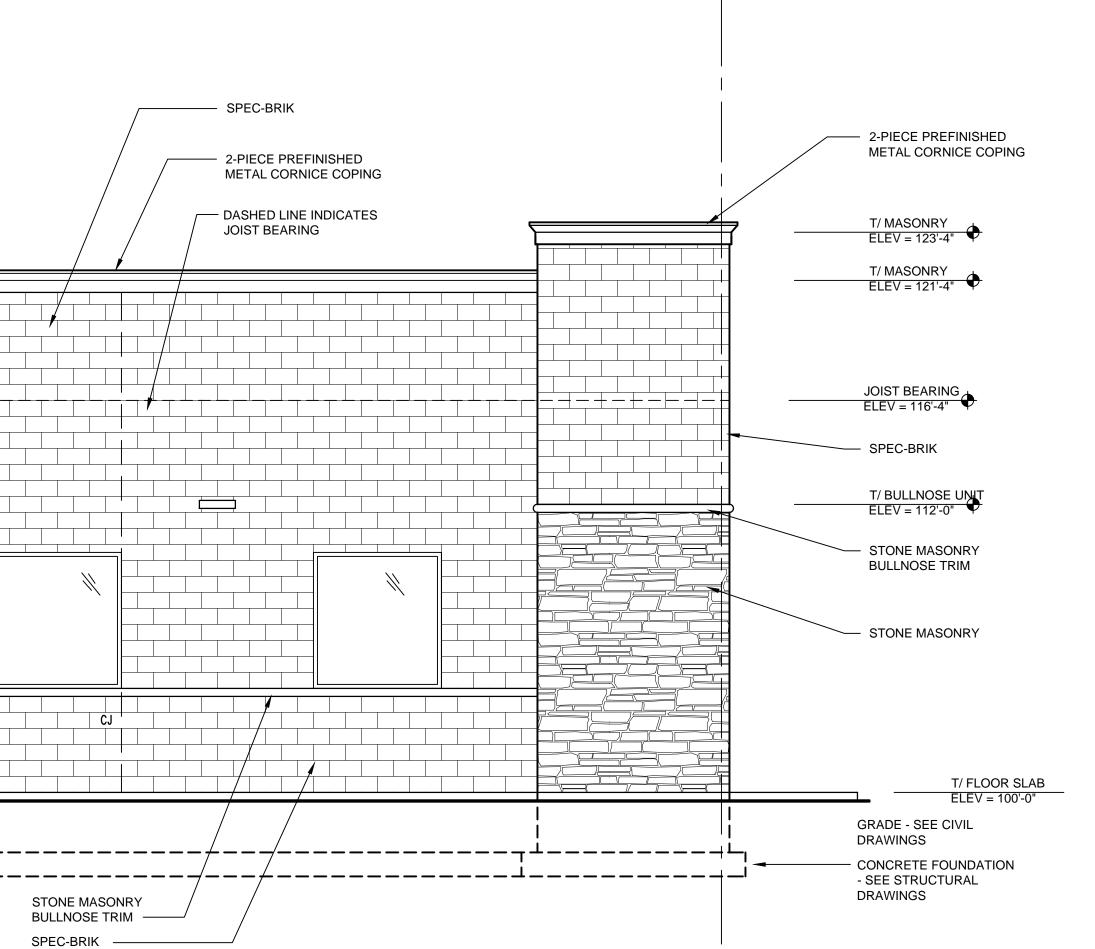
STONE MASONRY = 261 S.F. BRICK MASONRY = 1669 S.F.

NORTH ELEVATION TOTAL = 1297 S.F. DOOR = 25 S.F. STOREFRONT WINDOW = 34 S.F. STONE MASONRY = 209 S.F.

BRICK MASONRY = 1029 S.F.

WEST ELEVATION

TOTAL = 2064 S.F. STOREFRONT WINDOWS/ DOORS = 425 S.F. 20% EIFS = 648 S.F. STONE MASONRY = 435 S.F. BRICK MASONRY = 556 S.F.



5% 16% 79%

7%. 13% 80%

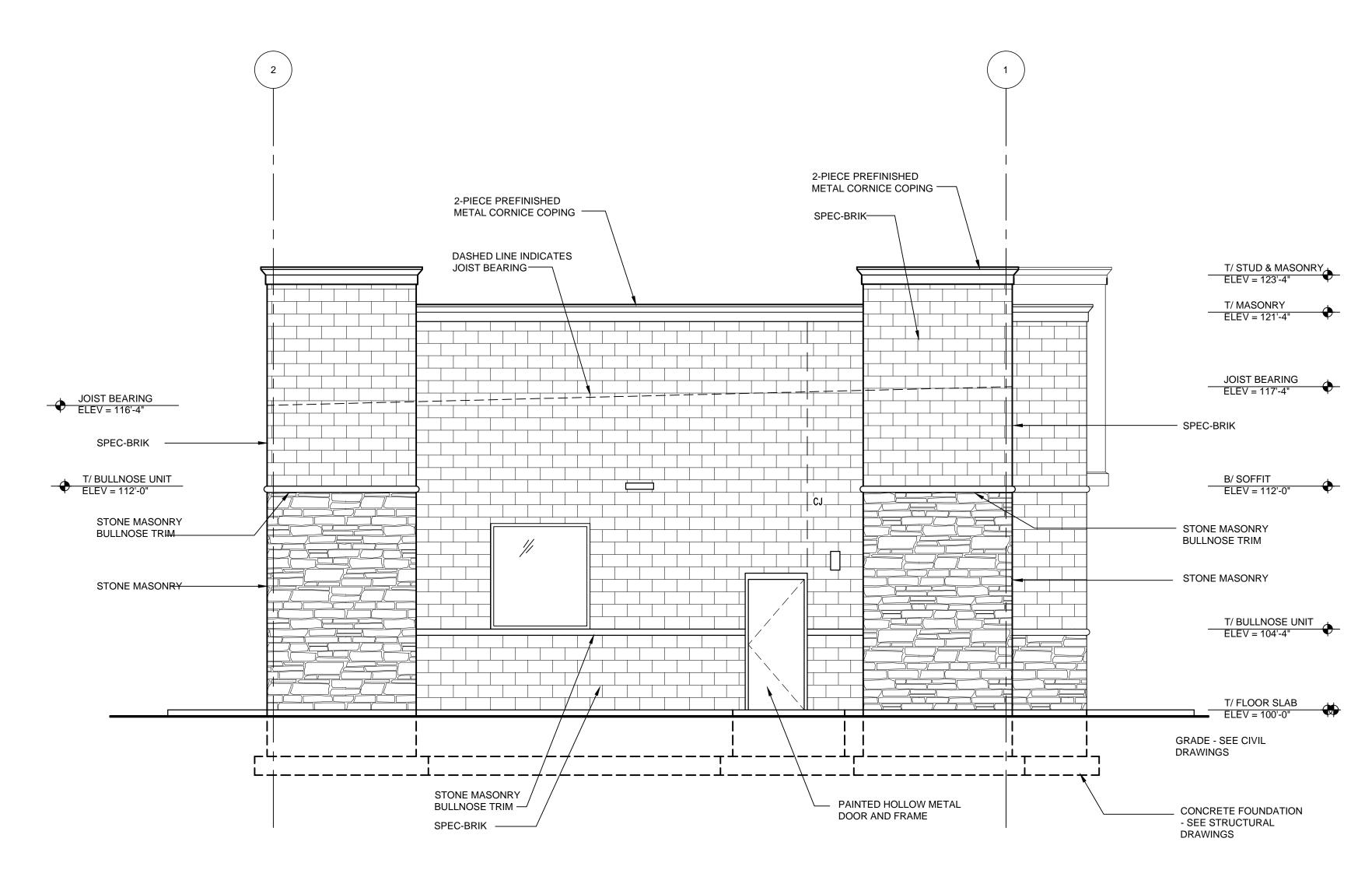
2% 3%

16%

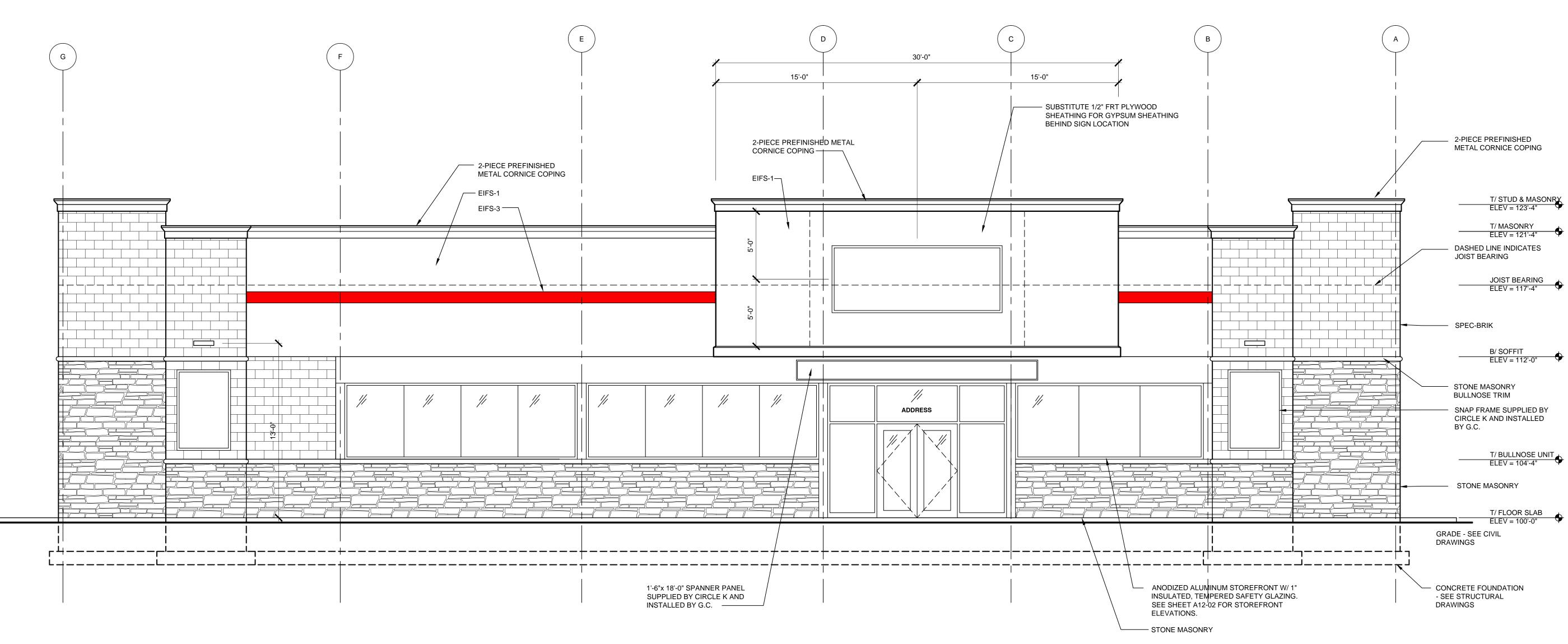
79%

32% 21% 27%

DRA	S scal 1, issu -	DRAWING TITLE	NUMBER	DESCRIPTION	DATE	NUMBER	DESCRIPTION	DATE	1 SEAL		PROJECT
	WN BY DM LE /4" :: E DATI	STORE #6301 Ann Arbor	ISSUED FOR	FOR PLANNING	04-27-2016				5 ⁴		Circle K 6301 Ann Arbor
	= 1 E		ISSUED FOR	FOR PLANNING	05-03-2016				8°		1420 East Stadium Blvd
=R 4 .	'-0"	EXIERIOR ELEVATIONS							-0 ⁻² 0 ⁻¹	CUPKOVIC architecture llc	Ann Arbor, MI 48104
-(3TP		CLIENT
)2	CKED								نكو		Circle K Great Lakes
2									04	Cleveland, Ohio 441131 216.524.8401 fax	935 East Tallmadge Ave
											AKIUII, OTI 44310



NOTE: ALL WINDOWS NOT ON FRONT (WEST ELEVATION) ARE SPANDREL OR EQUAL



B NORTH ELEVATION A4-01 1/4" = 1'-0"

 \land WEST ELEVATION A4-01 / 1/4" = 1'-0"

EXTERIOR FINISHES:

- 1. METAL COPING MANUFACTURER: METAL ERA PRODUCT: CREATIVE DESIGN CORNICE COLOR: DARK BRONZE
- 2. MASONRY & MORTAR MANUFACTURER: OBERFEILDS PRODUCT: SPEC-BRIK COLOR: CONCORD BLEND

MORTAR: CEMEX RICH COLOR BASF RHEOPEL MORTAR ADMIXTURE W/ INTEGRAL WATER REPELLANT. COLOR: AS SELECTED BY ARCHITECT

3. STONE MASONRY MANUFACTURER: NORTHFIELD BLOCK (OLDCASTLE) PRODUCT: WATERFORD STONE COLOR: SUNSET BEIGE PATTERN: ASHLAR PROVIDE CORNER RETURNS, STONE MASONRY BULLNOSE TRIM AND SILLS

MORTAR: CEMEX RICH COLOR BASF RHEOPEL MORTAR ADMIXTURE W/ INTEGRAL WATER REPELLANT. COLOR: AS SELECTED BY ARCHITECT

- 4. <u>EIFS</u> MANUFACTURER: DRIVIT PRODUCT: 2" THICK OUTSULATION PLUS MD SYSTEM COLORS: E-1 SW 6115 TOTALLY TAN E-2 SW6090 JAVA E-3 SW4081 SAFETY RED
- 5. PAINTED HOLLOW METAL DOORS AND FRAMES MANUFACTURER: SHERWIN WILLIAMS PAINT: (1) COAT SHERWIN-WILLIAMS PROCRYL UNIVERSAL ACRYLIC PRIMER AND TWO (2) COATS SHERWIN-WILLIAMS A-100 EXTERIOR ACRYLIC LATEX-SATIN COLOR: SW6095 TOASTY
- 6. <u>GLAZING</u> MANUFACTURER: OLDCASTLE BUILDING ENVELOPE PRODUCT: 1" INSULATING GLASS: EXTERIOR LITE: 1/4" PPG SOLARGRAY INTERIOR LITE: 1/4" PPG SOLARBAN 60 ON CLEAR LOW-E #3 CAVITY: 1/2" AIR FILL
- 7. <u>STOREFRONT</u> MANUFACTURER: KAWNEER OR APPROVED EQUAL PRODUCT: VG 451T/CENTER GLASS, THERMALLY BROKEN FRAMING SYSTEMS WITH 1" INSULATED, TEMPERED SAFETY GLASS. COLOR: DARK BRONZE ANNODIZED.

BUILDING MATERIAL CALCULA

SOUTH ELEVATION TOTAL = 1297 S.F. STOREFRONT WINDOWS = 68 S.F. STONE MASONRY = 209 S.F. BRICK MASONRY = 1020 S.F.

EAST ELEVATION

TOTAL = 2066 S.F. STOREFRONT WINDOWS = 136 S.F 7%. STONE MASONRY = 261 S.F. BRICK MASONRY = 1669 S.F.

NORTH ELEVATION

TOTAL = 1297 S.F. DOOR = 25 S.F. STOREFRONT WINDOW = 34 S.F. STONE MASONRY = 209 S.F. BRICK MASONRY = 1029 S.F.

WEST ELEVATION TOTAL = 2064 S.F. STOREFRONT WINDOWS/ DOORS = 425 S.F. 20% EIFS = 648 S.F. STONE MASONRY = 435 S.F. BRICK MASONRY = 556 S.F.

ATIONS:	


5% 16% 79%

13%

80%

2% 3% 16% 79%

> 32% 21% 27%



PLANNING AND DEVELOPMENT SERVICES STAFF REPORT

For Planning Commission Meeting of March 15, 2016

SUBJECT: Circle K Site Plan for City Council Approval (1420 East Stadium Boulevard) File No. SP11-037

PROPOSED CITY PLANNING COMMISSION MOTION

The Ann Arbor City Planning Commission hereby recommends that the Mayor and City Council approve the Circle K Site Plan, subject to approval of two variances (driveway width and rear setback) from the Zoning Board of Appeals and approval of sanitary calculations.

STAFF RECOMMENDATION

Staff recommends that this petition be **approved**, because, with the requested variances, the development would limit the disturbance of natural features to the minimum necessary to allow a reasonable use of the land; comply with local, state and federal laws and regulations; would not cause a public or private nuisance; and would not have a detrimental effect on public health, safety or welfare.

LOCATION

The site is located on the southwest corner of East Stadium Boulevard and Packard Road (South Area, Mallets Creek Watershed).

DESCRIPTION OF PETITION

The petitioner seeks to demolish the existing 2,360 square foot gas station/convenience store building and construct a new 3,394 square foot, single-story gas station and convenience store with four gasoline dispensing pumps capable of servicing 8 cars. The gasoline pumps will be covered by a 53 foot by 43 foot building canopy. There will be 17 vehicle parking spaces provided for the convenience store, plus an additional 8 spaces for vehicles at the gas pumps. A total of 2 Class C bicycle spaces (1 bicycle hoop) will be located along the northeast side of the building and adjacent to the sidewalk leading to Packard. There are currently 4 curb cuts leading to the site, two curb cuts will be removed as a result of this project.

Based on the total of impervious surface on the site, the petitioner is required to provide first flush, bankfull and 100 year storm detention capacity. The storm water treatment system will be designed for infiltration and will be located under the parking lot along the East Stadium Boulevard frontage, in between the gas pumps and the front property line. There currently is no storm water management system for the site.

The underground storage tanks were replaced approximately 4 years ago and the petitioner was required to remediate any environmental contamination consistent with the standards of the Michigan Department of Environmental Quality.

Circle K Site Plan for City Council Approval Page 2

There are eight landmark trees located on the site; three will be removed for construction. All trees removed will be mitigated as required. The petitioner is required to bring the site up to current landscaping standards. This will result in right-of-way buffer vegetation, a 30 inch high screening wall along the front property line, and additional landscape islands and site landscaping, including 42 new trees and numerous shrubs being added to the site.

The petitioner will construct a new 8-foot high wood fence along the south and western property lines for additional screening to the adjacent neighborhoods. There is some fencing of various heights along the property line currently, There are numerous existing trees along the property boundary, while they are mostly invasive and volunteer species, they do help screen the property. Most of these trees will remain after construction.

The site currently has two zoning designations P (Parking) and C3 (Fringe Commercial). The western approximately one third of the site is zoned P. Due to a deed restrictions filed when the existing gas station was constructed, this area can not contain a structure of any type and must remain parking until said deed restriction is released. As a result, the building and gas canopy must be constructed on the remaining eastern two thirds of the site which is zoned C3; no rezoning is required.

The site plan as proposed requires that two variances be granted from the Zoning Board of Appeals (ZBA). The first variance is for the driveway width to East Stadium. This drive is designed wider than the maximum required width in order to allow for solid waste and gasoline tanker trucks to enter the site safely and most efficiently. A variance for the rear setback is also required. Due to the unique constraints of the deed restriction for the western third of the site, vehicle circulation and the requirement for employees to have direct eye contact with the gas pumps, the petitioner feels the proposed location is the best to minimize impacts to the neighborhood and light pollution from the gas pump canopy.

	LAND USE	ZONING
NORTH	Commercial	C3 (Fringe Commercial District)
EAST	Commercial	C3 (Fringe Commercial District)
SOUTH	Residential	R1C (Single-Family Residential District)
WEST	Residential	R1C (Single-Family Residential District)

SURROUNDING LAND USES AND ZONING

COMPARISON CHART

	EXISTING	PROPOSED	REQUIRED
Zoning	C3 (Fringe Commercial District) and P (Parking)	C3 (Fringe Commercial District) and P (Parking)	С3
Gross Lot Area	37,589 sq ft	37,589 sq ft	6,000 sq ft MIN

		EXISTING	PROPOSED	REQUIRED
Floor Area in % of Lot Area		6.3% (2,360 sf)	9% (3,394 sf)	200% MAX
Setbacks	Front (East Stadium)	45.85 ft	74.50 ft	10 ft MIN 25ft MAX
	Front (Packard)	44.90 ft	10 ft	10 ft MIN 25ft MAX
	Side(s)	119.95 ft	173 ft	0 ft MIN
	Rear	62.40 ft	15 ft	30 ft MIN (adjacent to res.)
Height		15 ft/1 story	19 ft/1 story	55 ft/4 stories MAX
Parking - Automobiles		13 spaces	17 spaces 8 spaces (gas pumps)	17 spaces MIN
Parking – Bicycles		None	2 spaces – Class C	2 spaces MIN total - Class C

HISTORY

The existing building was constructed in the mid-1950's and no site plan exists on file.

PLANNING BACKGROUND

The <u>City of Ann Arbor Master Plan: Land Use Element</u> identifies this parcel as part of the South Area and recommends continued commercial uses. The plan contains design recommendations for commercial development, including the use of masonry, extensive landscaping, reduced setbacks along the street and public access linkage.

The Non-motorized Transportation Plan recommends eliminating unnecessary curb cuts and ensuring adequate non-motorized access to the site. Packard Road was recently resurfaced, as a result, there is a street cut moratorium in effect until 2018.

STAFF COMMENTS

<u>Systems Planning (Engineering)</u> – Sanitary mitigation calculations require revisions. The final mitigation amount required(if any) is pending, additional information is required.

<u>Systems Planning (Landscaping)</u> – Several plants within the bioretention areas shall be replaced with salt tolerant species.

<u>Systems Planning (Soil Erosion and Stormwater)</u> – Minor revisions are needed to the grading plan in order to ensure proposer drainage to the bioretention areas as well as proper overflow to the storm catch basins on the site.

<u>Planning</u> –Over the last couple years, the petitioner has worked through many different versions of the plan in order to address concerns of the neighborhood and city staff, while working with

Circle K Site Plan for City Council Approval Page 4

unique constraints of the proposed use and existing deed restriction. The building will be constructed with brick and masonry elements with a hipped roof for a more residential style. The placement of the building to the rear helps to screen the neighborhood from headlights as well as some site lighting. Additional neighborhood buffer elements include the construction of an eight foot high fence that will be constructed along the west and south property line. A total of 26 new trees, including 13 evergreens, will be planted between the parking area, gas pumps and building. Many existing mature trees will remain along the property line as well.

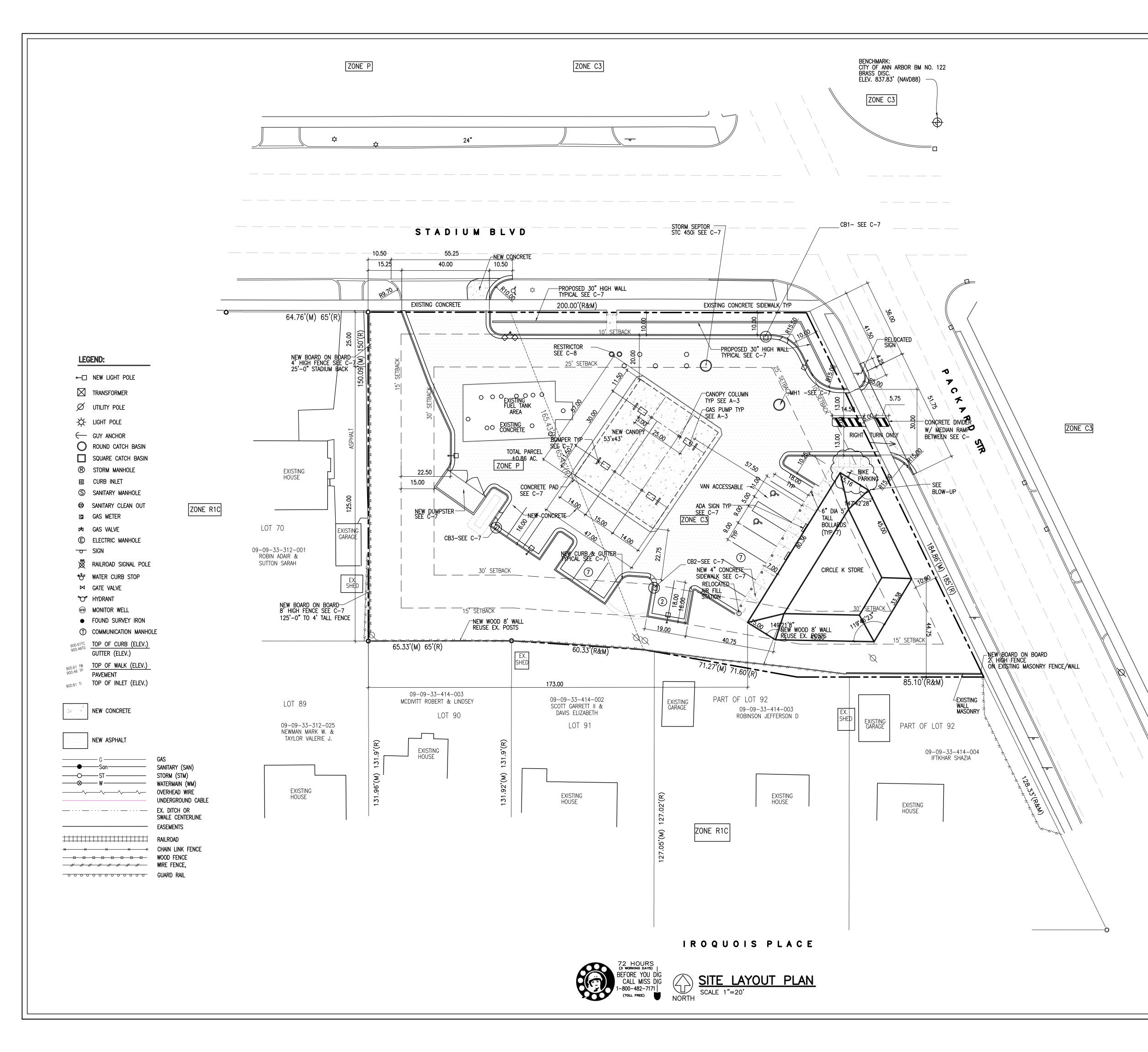
Site lighting, in particular canopy lighting, was a major concern for the adjacent neighbors. In order to address this concern, the petitioner has constructed the canopy as far away from the adjacent residential as possible. They have also submitted an extensive photometric plan conducted by an outside consultant. The plan details lighting levels and fixtures that reduce light pollution well beyond the code requirement. The lighting plan uses fixtures and screening to reduce off site light trespass, these elements are part of the submitted site plan and must be constructed as shown on the plan.

The proposed site design and redevelopment is consistent with the <u>Master Plan: Land Use</u> <u>Element</u> retail design recommendations, including the use of masonry, pedestrian access, extensive landscaping, and reduced setbacks along the street. The site provides public access linkages from the public sidewalks to the proposed building.

Prepared by Matt Kowalski Reviewed by Ben Carlisle

- Attachments: Parcel/Zoning Map Aerial Photo Site Plan Landscape Plan Elevations
- c: Petitioner: Todd Quatro Quatro Construction LLC 201 North Park Street Ypsilanti, MI 48198
 - Owner: Richard Lawrence Circle K 1420 East Stadium Ann Arbor, MI 48104

City Attorney Systems Planning File No. SP15-014



STADIUM PROVINCE SITE

1. THE CONSTRUCTION COVERED BY THESE PLANS SHALL CONFORM TO THE CITY OF ANN ARBOR PUBLIC SERVICES DEPARTMENT STANDARD SPECIFICATIONS, WHICH ARE INCLUDED BY REFERENCE. 2. THE OMISSION OF ANY STANDARD DETAIL DOES NOT RELIEVE THE CONTRACTOR OF THEIR OBLIGATION TO CONSTRUCT ITEMS IN COMPLETE ACCORDANCE WITH THE PUBLIC SERVICE STANDARD SPECIFICATIONS.

> NO EXTERIOR MUSIC OR AUDIO USE EXCEPT NECESSARY COMMUNICATION BETWEEN CUSTOMER AND ATTENDANT.

NOTE

NOTES:

THE SIDEWALK AT THE DRIVE APPROACH SHALL "CARRY-THROUGH" THE APPROACH, AND NOT RAMP DOWN.

NOTE: PER CHAPTER 49, SECTION 4:58 OF THE CITY CODE, ALL SIDEWALKS ARE TO BE KEPT AND MAINTAINED IN GOOD REPAIR BY THE OWNER OF THE LAND ADJACENT TO AND ABUTTING THE SAME. PRIOR TO THE ISSUANCE OF THE FINAL C OF O FOR THIS SITE, ALL EXISTING SIDEWALKS IN NEED OF REPAIR MUST BE REPAIRED IN ACCORDANCE WITH CITY STANDARDS.

DESCRIPTION	REQUIRED	EXISTING	PROPOSED	NOTE
				11012
ZONING	C3	P/C3	P/C3	
FRONT YARD-BLDG	10.00/25.00	45.85/44.90	74.5/10.0	
SIDE YARD	30.00	119.95	173.0	
REAR YARD	30.00/30.00	119.95/62.40	173.0/15.0	VARIANCE REQUEST
PARKING	17	13	16 pk 8 pump	
PARKING SPACE	9x18	9x18	9x18	
HC PARKING	1	1	2	
PARKING AISLE	22.0	22.0	35.55	
BICYCLE PARKING	0	0	1C	
MAXIMUM HEIGHT	55	15.4	19.2	
STORIES	4 MAX	1	1	
MIN SITE AREA	6000	37,589 SQFT	37,589 SQFT	
MAX FLOOR RATIO	200%	6.3%	9.0%	
MIN WIDTH	60	150	150	
BLD AREA		2360	3394	

PARKING CALCULATIONS: 1 SPACE PER 200 SQ.FT. OF FLOOR AREA: 3394/200 = 16.97 = 17 SPACES REQUIRED

HOURS OF OPERATION: 24 HR

PARCEL ID#09-09-33-414-006

LEGAL DESCRIPTION: LOTS 71 & 72 FRISINGER LAND CO SECOND SUBD

