#### PLANNING AND DEVELOPMENT SERVICES STAFF REPORT

For Planning Commission Meeting of March 1, 2016

SUBJECT: Sun Baths (319 N. Main Street) Site Plan for City Council Approval File No. SP15-048

#### PROPOSED CITY PLANNING COMMISSION MOTION

The Ann Arbor City Planning Commission hereby recommends that the Mayor and City Council approve the 319 N. Main Street Site Plan, subject to combining both lots before the issuance of building permits, and subject to the Michigan Department of Transportation (MDOT) permit approval for improvements in the N Main Street Right of Way.

#### STAFF RECOMMENDATION

Staff recommends that the site plan be **approved** because it would comply with all local, state and federal laws and regulations; the development would limit the disturbance of natural features to the minimum necessary to allow a reasonable use of the land; and the development would not cause a public or private nuisance and would not have a detrimental effect on public health, safety or welfare.

#### **LOCATION**

The site is located on the west side of North Main Street, south of Kingsley Street (Central Area). This site is located in the Allen Creek watershed.

#### **DESCRIPTION OF PETITION**

The petitioner seeks to construct a 12,398 square foot two-story community bath house building located in the D2(Downtown Interface) zoning district. The building will contain a mixture of common bath and sauna areas and smaller private bath spaces. There will be a larger 'pool' area that is the "Main Waters" area for bathers to rest and relax in between other bath areas. There will be three private spas that fit 1 to 8 people along with supportive function area such as restrooms, offices, staff break room and storage. The estimated cost of construction is \$3,500,000.

Pedestrian access to the site from North Main Street will be provided by a sidewalk to the main entry facing North Main, there will be no curb cut to the street. There is also access from a rear alley for employees and deliveries. There is a loading zone designated on the plan directly off the alley. No onsite parking will be provided and none is required because the site is located within the D2 (parking exempt) District. Public bicycle parking is proposed in front of the building adjacent to the sidewalk along North Main, covered parking for bicycles is also provided in the rear adjacent to the loading zone.

The proposed development provides for the required first flush storm water event as the total amount of impervious surface on site is less than 10,000 square feet. The storm system is a vegetated swale located within the front yard and designed for infiltration. The building will also be designed to harvest most of the rain water that falls on the roof for re-use within the building. The

building will be designed so that the all of the energy needs on an annual basis will be supplied by on-site renewable energy. There will be solar panels on the roof designed to provide the building with its yearly energy requirements. The building is being designed to be net zero energy certified and is targeting LEED Platinum certification.

There was one landmark tree located on site. This tree has been already removed and mitigation is not required due to the poor health of the tree. There will be one landmark tree (20 inch Sycamore) that will be impacted by construction, but not removed. This tree will be mitigated as required by code and two new Maple trees and 11 multi-stem Serviceberry trees are proposed to be planted on the site.

The petitioner mailed postcards to owners and occupants within 500 feet of the site. At the time this staff report was written, no comments about the project have been received from the public.

#### **COMPARISON CHART**

		EXISTING	PROPOSED	PERMITTED/REQUIRED
Zoning		D2 (Downtown Interface District)	D2 (Downtown Interface District)	D2 (Downtown Interface District)
Gross Lot Area		4,094 sq ft & 4,094 sq ft (8,188 sq ft combined)	8,188 sq ft	None
Minimum Lot Width		33 ft & 33 ft per lot	66 ft	None
	num Usable Floor Area in entage of Lot Area	NA	151%	200% MIN
	Front	None	15ft *	15 ft MIN
Setbacks	Side(s)	None	7 ft 2 in – north 5 ft 8 in - south	0 ft MIN
S	Rear	None	10 ft	0 ft MIN
Char	acter Overlay District	Kerrytown	Kerrytown	Kerrytown
Stree	twall Height	None	2 stories	2 stories MIN 3 stories MAX
Offse	et at Top of Streetwall	None	N/A	5 ft
Building Height		None	43 ft 6 in– building 52 ft – top of solar	60 ft MAX
Parki	ng - Automobiles	None	None – 1 loading zone space	0 spaces
Parking – Bicycles		None	4 spaces – Class C 3 spaces – Class B	2spaces MIN - Class C

\* Front Yard Street Building Frontage requirement

#### SURROUNDING LAND USES AND ZONING

	LAND USE	ZONING
NORTH	Residential	D2 (Downtown Interface District)
EAST	Office	D2 (Downtown Interface District)
SOUTH	Office	D2 (Downtown Interface District)
WEST	Parking lot	D2 (Downtown Interface District)

#### **HISTORY**

The parcels have historically been used for residential. The houses on the two parcels were deconstructed and removed in 2015.

#### **PLANNING BACKGROUND**

The Master Plan: Land Use Element (MP:LUE) future land use denotes these parcels as Downtown Interface, which is a mixed use zone with less intensity than the Downtown Core. The Plan recommends that special attention is paid to the interface zones between downtown and Central Area residential neighborhoods; and to insure that projects in these areas contribute to downtown liveliness and help buffer established neighborhoods from further erosion. Other urban design goals of the Plan include: relocating parking out of the front open space areas; minimizing off-street parking lots and encouraging design so that the parking lot is not the dominant feature from the road.

<u>The Plan</u> contains specific recommendations for redevelopment of sites in the Central Area. In particular, to ensure that new infill development is consistent with the scale and character of existing neighborhoods.

The proposed development is consistent with objectives of the Master Plan. The scale and massing are consistent with adjacent structures along North Main.

#### COMMENTS PENDING, DISMISSED OR UNRESOLVED

<u>Design Review Board</u> – The project was reviewed by the Design Review Board in October 2015. The Board recommended increasing transparency at the entry, incorporating more active and inviting pedestrian spaces along Main Street and modifying deign to decrease massing of northern façade. The petitioner has revised the plan to maximize transparency at the entrance on Main, and integrate additional landscape with rain garden at the front. The architecture has been redesigned to gain a vertical entry element as well as break up the northern façade.

<u>Systems Planning</u> – The proposed sanitary flows are being modeled by the City. Sanitary mitigation calculations for the increase in sanitary sewer flow are currently being reviewed, at this time it appears that a footing drain of one home, or flow equivalent, will need to be removed from

Sun Baths (319 N. Main Street) Page 4

the sanitary sewer system in order to mitigate new flow from this proposed development. This number will be confirmed before proceeding to City Council.

<u>Planning</u> – Planning staff supports the project as proposed. The building is a use not currently provided in the City, increasing the diversity of businesses, and is of a scale that will serve as a good transition from the downtown core. The extensive use of environmental features (solar, rain water re-use) to gain Net Zero impact on the environment is notable and not required according to code. As part of the approval for this proposal, the 2 lots are required to be combined before issuance of permits.

<u>MDOT</u> - An MDOT permit will be required for this project. The applicant is proposing a canopy that extends over the N. Main street ROW. Any permanent building structure (signs, balconies) that hang over into MDOT ROW will need a license agreement with MDOT.

Prepared by Matt Kowalski Reviewed by Ben Carlisle mg/6/11/15

Attachments: Zoning Map

Aerial Map Site Plan

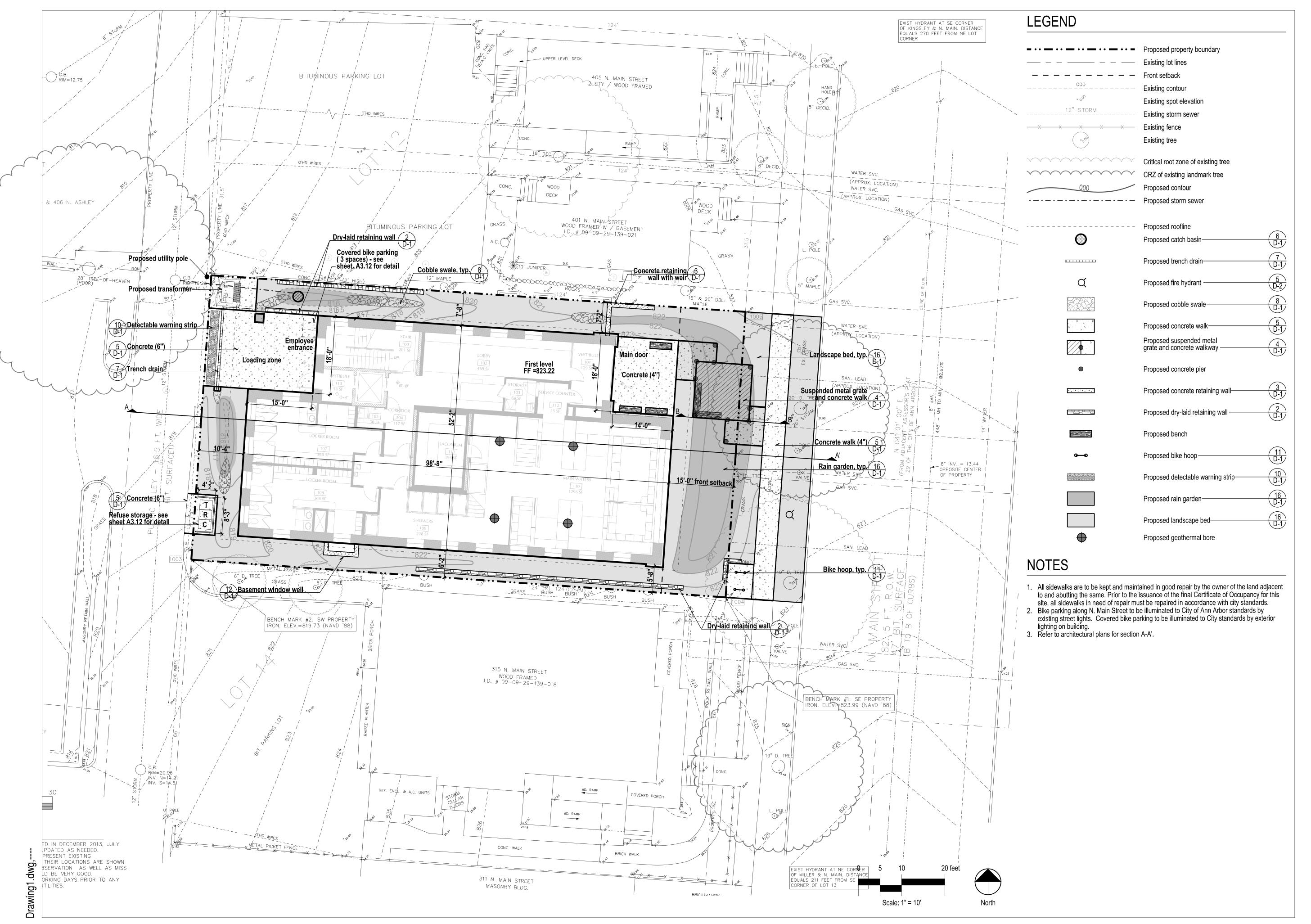
Landscape Plan Elevations

c: Owner: Moving on Main, LLC


1108 Mixtwood

Ann Arbor, MI 48103

Systems Planning File Nos. SP15-048







210 East Huron St. Ann Arbor, MI 48104 734.663.1910 T 734.663.8427 F www.a3c.com

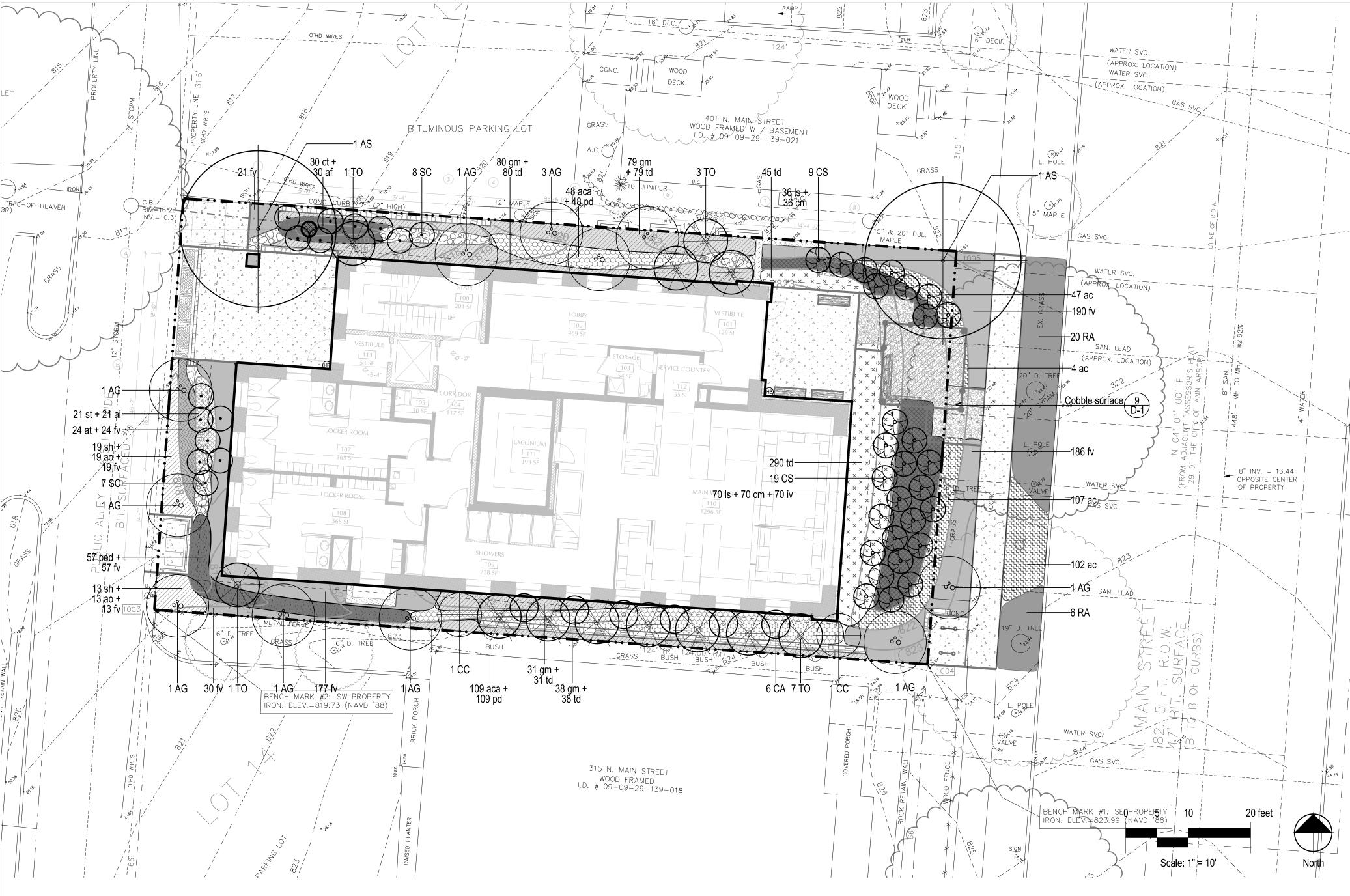
## NOT FOR CONSTRUCTION

Site Plan Revisions 01.25.10 Site Plan Submission 11.30.15		OJECT MBER 1305	2	
Site Plan Submission 11.30.15	ISSUE	Site Plan Revisions	02.24.16	
DBN: LAN + SGR CHK'D: SGR			01.25.16 11.30.15	
Britis Britis Cont. Crist British	DRN: LAN + SGR CHK'D: SGR			

321 NORTH MAIN ANN ARBOR, MI Site Plan

SHEET

L-1



## LANDSCAPE REQUIREMENTS

- 1. The street tree escrow rate is \$1.30 per linear foot of street frontage, which can be reduced by 45 feet for each acceptable street tree. Based on the street frontatge of 67 feet, less the 90 feet for the existing street trees, the total street tree frontage is adequate and there is no street tree escrow requirement for this site. 2. The project does not include a vehicular use area, negating the need for right-of-way screening and
- 3. The project abuts other properties that are zoned D2 and a public alley. Therefore, a conflicting land use buffer is not required.

## MITIGATION REQUIREMENTS

Mitigation is required for disturbance to the critical root zone of one landmark tree - a 20-inch DBH sycamore. Refer to the Natural Features Statement of Impact on sheet G.02 for additional information. According to Chapter 57 (5:127) of Ann Arbor City Code, a replacement tree or combination of trees of a species native to Michigan shall be provided to equal a minimum of 50% of the original DBH for each landmark tree. Therefore, ten (10) inches of DBH is required for mitigation. Mitigation trees include:

Tree	Quantity	Min. Caliper	Total Caliper
Serviceberry	11	1.5"	16.5"
Sugar Maple	2	2"	4"
		TOTAL	20.5"

## PLANT SCHEDULE

Qtv.	B ( ) 111			
a.y.	Botanical Name	Common Name	Size	Spacing
11	Amelanchier x grandiflora	Serviceberry	5-6' B&B*	see plar
2	Acer saccharum	Sugar Maple	2-2.5" B&B	see plan
	11 2	2 Acer saccharum	2 Acer saccharum Sugar Maple	,

ID	Qty.	Botanical Name	Common Name	Size	Spacing
CA	6	Clethra alnifolia 'Pink Spire'	Pink Spire Hummingbird Summersweet	#3 container	as shown
CS	28	Cornus sericea	Red-twig Dogwood	#5 container	48" o.c.
CC	2	Corylus cornuta	Beaked Hazelnut	5 gallon	as shown
RA	26	Rhus aromatica 'Gro-Low'	Gro-Low Fragrant Sumac	#2 container	42" o.c.
SC	15	Sambucus canadensis	Elderberry	1 gallon	48" o.c.
TO	12	Thuja occidentalis 'North Pole'	Eastern Arborvitae	#3 container	42" o.c.


Perennials						
ID	Qty.	Botanical Name	Common Name	Size	Spacing	
ac	260	Allium cernuum	Nodding Wild Onion	native plug	12" o.c.	
aca	157	Asarum candadense	Canada Ginger	native plug	12" o.c.	
ai	21	Asclepias incarnata	Swamp Milkweed	native plug	12" o.c.	
at	24	Asclepias tuberosa	Butterflyweed	native plug	12" o.c.	
ao	32	Aster oblongifolilus 'October Skies'	October Skies Aster	native plug	12" o.c.	
af	30	Athyrium filix-femina	Lady Fern	native plug	12" o.c.	
cm	106	Carex muskingumensis	Umbrella Sedge	native plug	12" o.c.	
ct	30	Caulophyllum thalictroides	Blue Cohosh	native plug	12" o.c.	
fv	717	Fragaria virginiana	Wild Strawberry	native plug	12" o.c.	
gm	228	Geranium maculatum	Wild Geranium	native plug	12" o.c.	
iv	70	Iris virginica	Blue Flag Iris	native plug	12" o.c.	
ls	106	Lobelia siphilitica	Great Blue Lobelia	native plug	12" o.c.	
ped	57	Penstemon digitalis	Beardtongue	native plug	12" o.c.	
pd	157	Phlox divaricata	Woodland Phlox	native plug	12" o.c.	
st	21	Silphium terebinthaceum	Prairie Dock	native plug	12" o.c.	
sh	32	Sporobolus heterolepis	Prairie Dropseed	native plug	12" o.c.	
td	563	Thalictrum dioicum	Early Meadow-Rue	native plug	12" o.c.	

### NOTES

- 1. All diseased, damaged, or dead material shown on the landscape plan shall be replaced by the end of the

- All diseased, damaged, or dead material shown on the landscape plan shall be replaced by the end of the following growing season.
   Snow to be stored in rain gardens and shall not be piled on woody species. Walks will not be salted, eliminating damage to plant material from salt.
   Refer to Grading Plan (sheet L-2) for treatment of compacted soils.
   Contractor shall weed and maintain landscape for one (1) year following completion. Responsibility of maintenance shall be transfered to owner following the one (1) year maintenance and guarantee period.
   Vehicle access to the site shall be from the alley. Vehicles are not permitted to drive across the right-of-way within the limits of the critical root zones of the street trees.
   Refer to sheet D-1 for mulching requirements. Ensure depth of two (2) inches of mulch is placed in
- Refer to sheet D-1 for mulching requirements. Ensure depth of two (2) inches of mulch is placed in landscape and rain garden areas and under dripline of existing trees.

InSite Design Studio,Inc. 412 Longshore Drive Ann Arbor, Michigan 48105 734.995.4194 Phone 734.668.2525 Fax



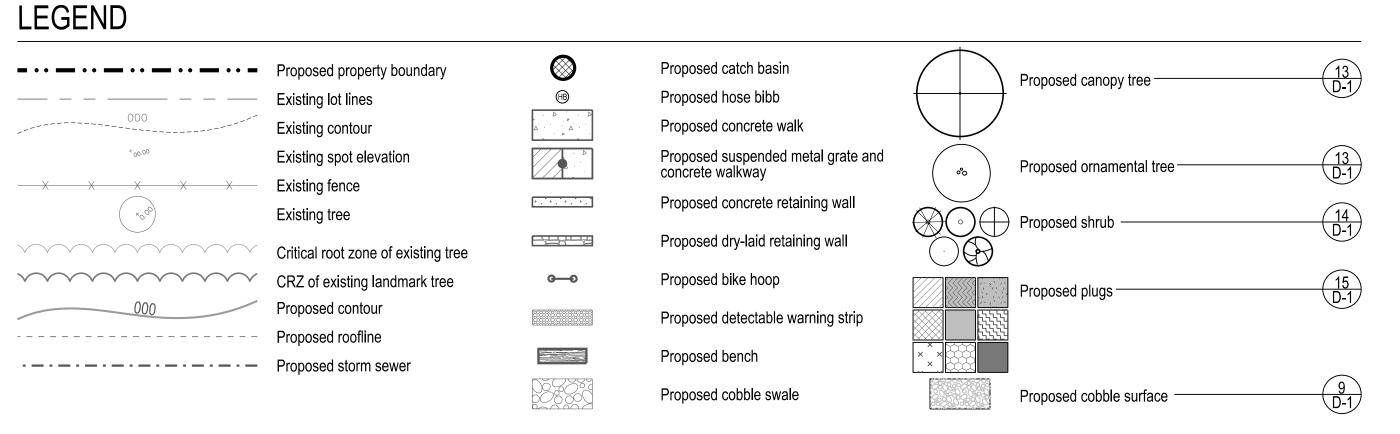
210 East Huron St. Ann Arbor, MI 48104 734.663.1910 734.663.8427

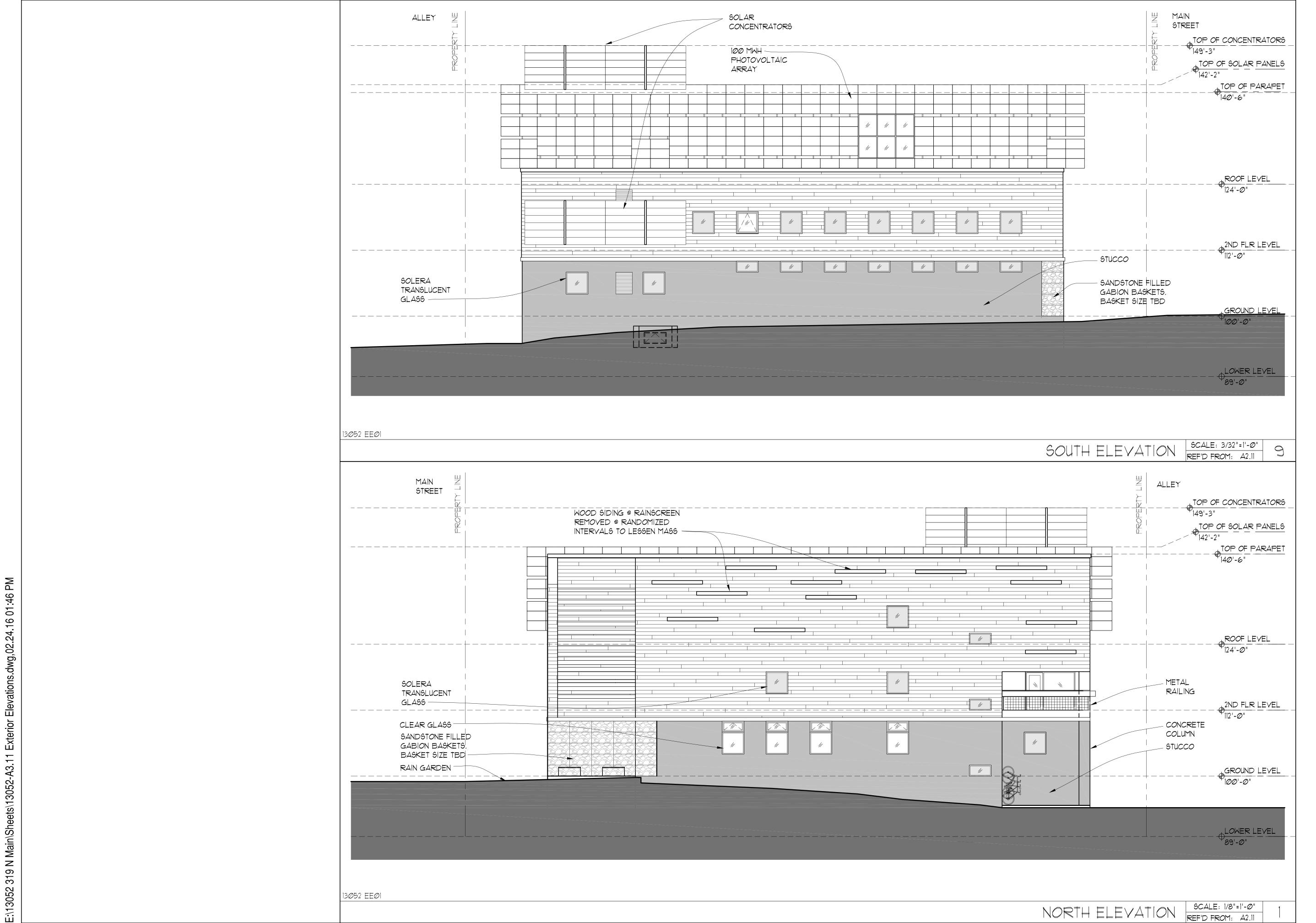
www.a3c.com

# NOT FOR CONSTRUCTION

	OJECT MBER 1305	2		
ш				
ISSNE	O'' DI D	00.04.40		
	Site Plan Revisions	02.24.16		
	Site Plan Revisions	01.25.16		
	Site Plan Submission	11.30.15		
DR	DRN: LAN + SGR CHK'D: SGR			

321 NORTH MAIN ANN ARBOR, MI Plan Landscape







	OJECT MBER 1305	52
SSUE		
<u>88</u>	Site Plan Sub. Rev. 2	02.24.16
	50% CD Review	02.24.16
	Site Plan Sub. Rev. 1	01.25.16
	Site Plan Submission	11.30.15
DR	N: CHK'	'D:

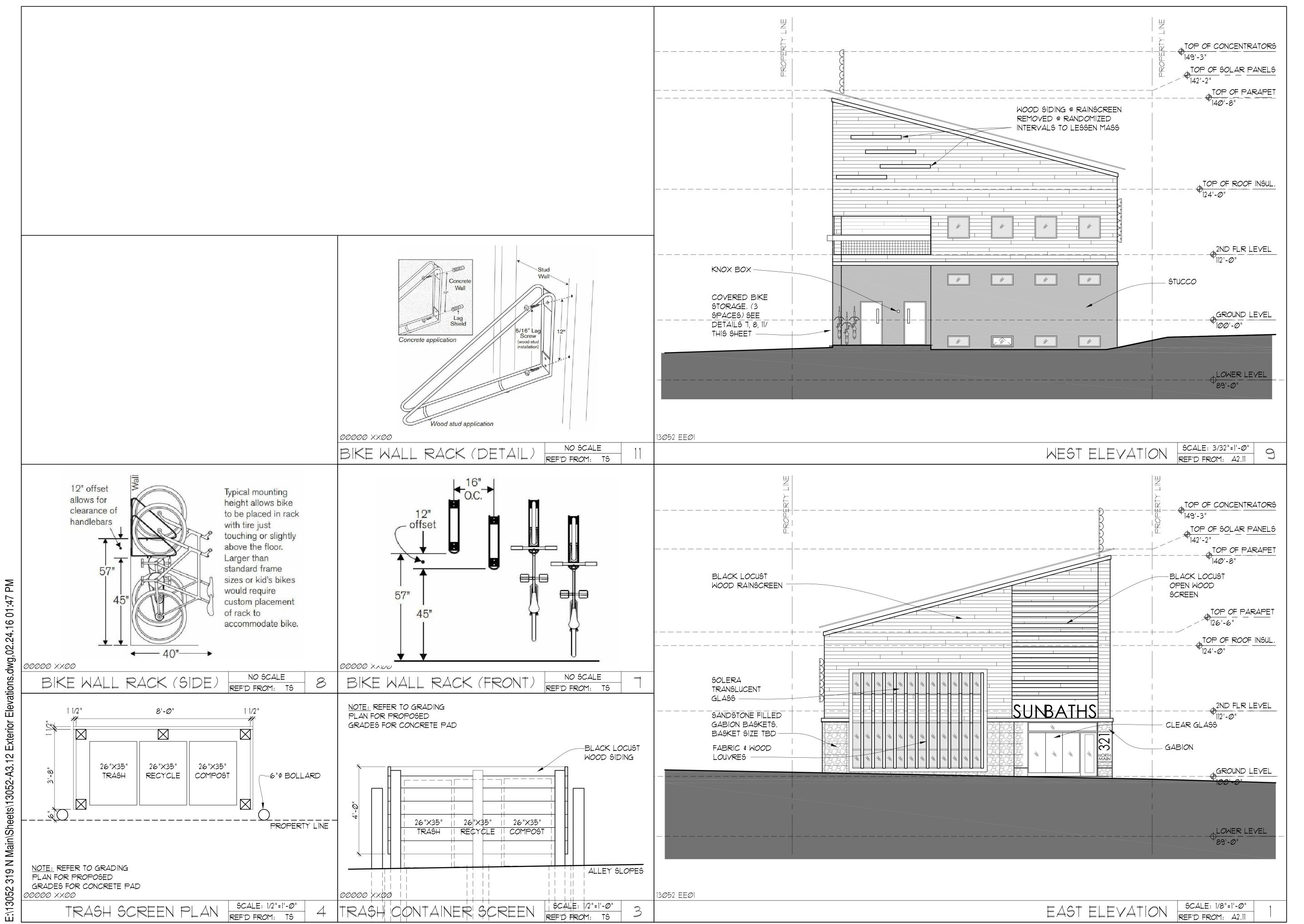
SUN BATHS 321 NORTH MAIN ANN ARBOR, MI



WWW.a3c.com

SHEET


A3.11





	OJECT 1305	52
병		
ISSUE	Site Plan Sub. Rev. 2	02.24.16
	50% CD Review	02.24.16
	Site Plan Sub. Rev. 1	01.25.16
	Site Plan Submission	11.30.15
DR	N: CHK'	D:

SUN BATHS
321 NORTH MAIN
ANN ARBOR, MI



A3.12

www.a3c.com





	OJECT MBER 1305	2
SSUE		
<u> SS</u>	Site Plan Sub. Rev. 2	02.24.16
	50% CD Review	02.24.16
	Site Plan Sub. Rev. 1	01.25.16
	Site Plan Submission	11.30.15
DR	N: CHK'D	):

SUN BATHS 321 NORTH MAIN ANN ARBOR, MI



A3.22