PLANNING AND DEVELOPMENT SERVICES STAFF REPORT

For Planning Commission Meeting of August 5, 2015

SUBJECT: Racquet Club of Ann Arbor Public Sidewalk Waiver

(3010 Hickory Lane)

PROPOSED CITY PLANNING COMMISSION MOTION

The Ann Arbor City Planning Commission hereby recommends that the Mayor and City Council approve the Racquet Club of Ann Arbor's request for a waiver from the requirement to install public sidewalks along the Geddes Avenue and Hickory Lane frontages.

STAFF RECOMMENDATION

Staff recommends the Ann Arbor Racquet Club public sidewalk waiver request be **postponed** to allow the petitioner and staff additional time to address staff comments. If these issues are able to be addressed prior to the meeting, staff will provide an updated staff report and recommendation.

STAFF REPORT

The Planning Commission recommended approval of the Racquet Club Ann Arbor site plan on March 17, 2015 and recommended denial of the Club's request to waive the public sidewalk requirement along Hickory Lane and Geddes Avenue. Subsequent to the Planning Commission meeting, the petitioner revised the site plan to respond to Commission concerns by including the sidewalk segment along Hickory Lane from the main entrance drive north to Geddes Avenue. At its July 20, 2015 meeting, City Council approved the site plan but postponed action on the sidewalk waiver request and referred the revised sidewalk proposal back to the Planning Commission for its review and recommendation of the remaining two sidewalk segments.

The proposed Hickory Lane sidewalk runs along the west side of the Racquet Club Ann Arbor site and includes a new crosswalk across Geddes Avenue to enable pedestrians the right-of-way to access a proposed sidewalk on the opposite side of the street. The Geddes Avenue sidewalk, which will be constructed on the north side of road, is currently under design as part of a road reconstruction project and will extend westward towards the Gallup Park entrance. This sidewalk is expected to be built in 2016 as part of the Geddes Avenue Improvement Project, which is recommended in the Capital Improvements Plan.

Staff has been meeting with the petitioner since the postponement by City Council to explore cost effective sidewalk options along the property's frontage on the south side of Geddes Avenue. This segment would link the proposed Hickory Lane sidewalk to the Huron Parkway entrance ramp, which is no longer used by vehicles and has been converted into a shared use path.

At the time this staff report was written, the petitioner was preparing a cost analysis for constructing a segment of sidewalk in the Geddes Avenue right-of-way. This proposed sidewalk would likely require retaining walls, utility and light pole relocations, and a fire hydrant relocation. The petitioner is also exploring whether a reduced 4-foot wide sidewalk between the existing utility poles and the property line could be accomplished. It is anticipated additional cost analysis and an alternative sidewalk location layout will be available for the August 5th meeting.

Connecting the site along Geddes and providing sidewalk from Geddes Avenue southerly along Hickory Lane as far as the main entrance of the facility is a requirement that will assure safe and direct means of pedestrian access to and from this development. The City Standards and Specifications requires sidewalks to be provided along the site's entire frontage, a sidewalk extended southerly along Hickory Lane beyond the site entrance would have very limited utility. Currently, Hickory Lane south of this site and the entire residential sector of the city has been developed without sidewalks. Creating this short length of sidewalk extending along Hickory Lane will provide very limited facilities with no system value in the near and intermediate term. When the surrounding residential area is served with sidewalks, this missing sidewalk link is to be included as a key element of the pedestrian system linking northerly to Geddes Avenue and beyond.

STAFF COMMENTS

<u>Systems Planning</u> - Staff continues to support construction of a sidewalk along Geddes Avenue and Hickory Lane as The Public Services Standards and Specifications requires sidewalks be provided on both sides of all streets in the City. The petitioner has added sidewalk to a portion of the Hickory Lane frontage, an addition that will improve connectivity to the neighborhood from Geddes, however, by not including sidewalk along the Geddes Avenue frontage, pedestrians will have to cross Geddes Avenue in order to travel east bound, then cross Geddes Avenue again to access Huron Parkway.

<u>Planning</u> – The Public Services Standards and Specifications require public sidewalks be provided on both sides of all streets in the City. The petitioner had originally requested the sidewalk requirement for the Geddes Avenue and Hickory Lane frontages be waived by City Council resolution.

The <u>Non-motorized Plan</u> recommends bicycle and pedestrian ways shall be established in new construction and reconstruction projects on both sides of a street in all urbanized areas unless the cost of establishing bikeways or walkways would be excessively disproportionate to the need or probable use. Excessively disproportionate is defined as exceeding twenty five percent of the cost of the larger transportation project.

The City's roadway consultant on the Geddes Avenue Improvement project, HRC, has looked at the petitioner's Geddes sidewalk concept drawings and associated costs and determined that the projected costs are within the range expected for this alignment. The petitioner's engineer is also exploring whether a narrower sidewalk can be placed within the right-of-way. These findings will be presented, if completed, at the August 5th Planning Commission meeting.

Staff also requested the petitioner show a sidewalk concept on their private property, leaving the existing utilites untouched, as an alternative connection to the Huron Parkway walkway. The petitioner has indicated this alternate path impacts 3-4 landmark trees and 10-14 non-

Racquet Club of Ann Arbor Page 3

landmark trees and requires a vote by the Racquet Club membership for a property change, which would delay their project by at least a year.

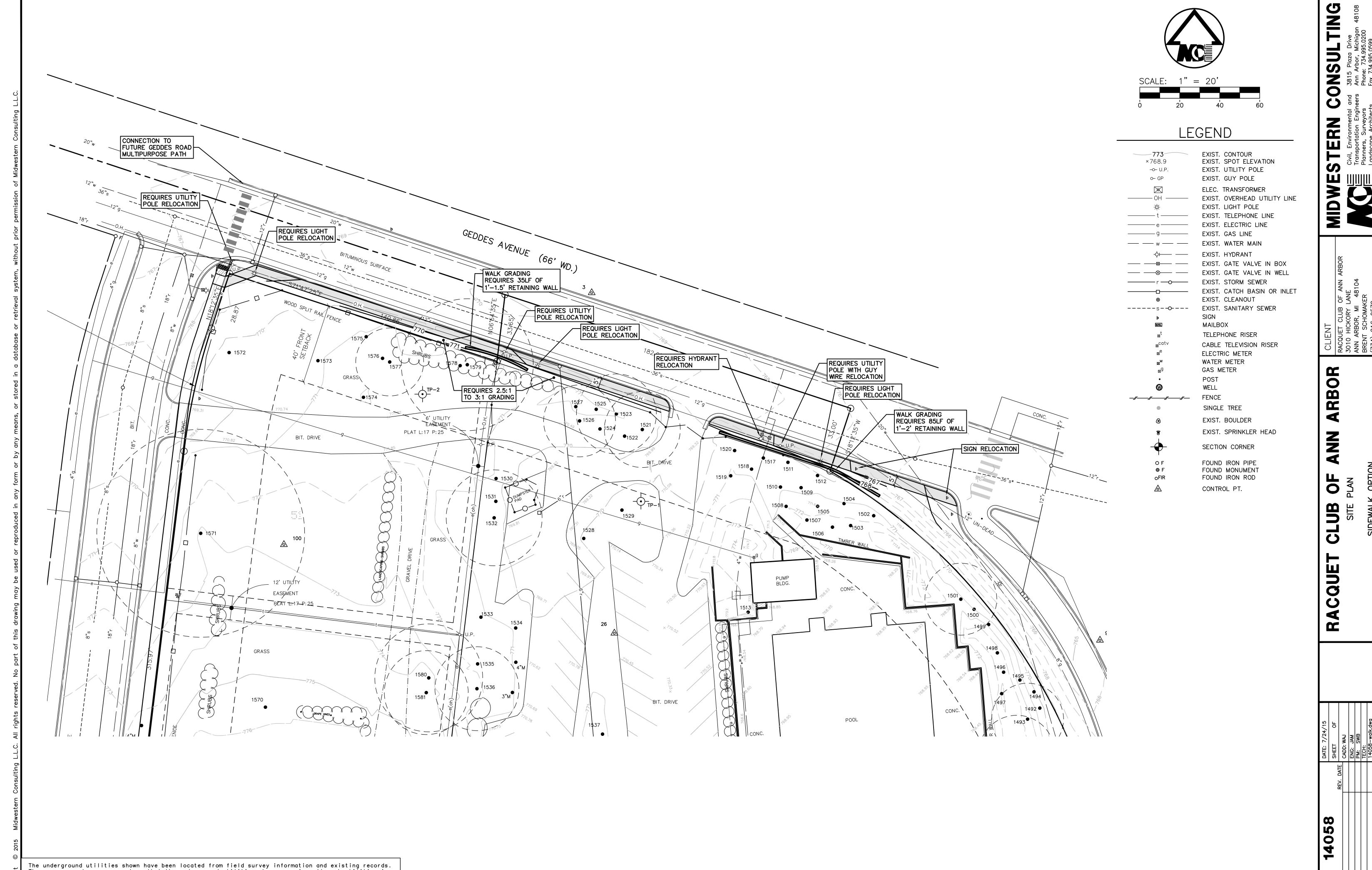
Prepared by Christopher Cheng Reviewed by Wendy Rampson 7/30/15

Attachments: Revised AARC Sidewalk Site Plan


AARC Geddes Road Photo

AARC Geddes Road Sidewalk Challenges

Project Management Systems Planning File No. SP14-065



The underground utilities shown have been located from field survey information and existing records. The surveyor makes no guarantees that the underground utilities shown comprise all such utilities in the area, either in—service or abandoned. The surveyor further does not warrant that the underground utilities shown are in the exact location indicated. Although the surveyor does certify that they are located as accurately as possible from the information available.






Civil, Environmental and Transportation Engineers Planners, Surveyors Landscape Architects 3815 Plaza Drive Ann Arbor, Michigan 48108 Phone: 734.995.0200 Fax 734.995.0599 RACQUET CLUB OF ANN ARBOR PROPOSED SIDEWALK AREA PICTURES

DATE: 7/16/15 JOB

JOB NO.: **14058**

SCALE: 1"= NTS

SHEET 1 OF 4





Civil, Environmental and Transportation Engineers Planners, Surveyors Landscape Architects 3815 Plaza Drive Ann Arbor, Michigan 48108 Phone: 734.995.0200 Fax 734.995.0599 RACQUET CLUB OF ANN ARBOR PROPOSED SIDEWALK AREA PICTURES

DATE: 7/16/15

JOB NO.: **14058**

SCALE: 1"= NTS

SHEET 2 OF 4





Civil, Environmental and Transportation Engineers Planners, Surveyors Landscape Architects 3815 Plaza Drive Ann Arbor, Michigan 48108 Phone: 734.995.0200 Fax 734.995.0599 RACQUET CLUB OF ANN ARBOR PROPOSED SIDEWALK AREA PICTURES

DATE: 7/16/15 JOB NO.: **14058**

SCALE: 1"= NTS

SHEET 3 OF 4






Civil, Environmental and Transportation Engineers Planners, Surveyors Landscape Architects

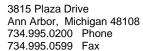
3815 Plaza Drive Ann Arbor, Michigan 48108 Phone: 734.995.0200 Fax 734.995.0599 RACQUET CLUB OF ANN ARBOR PROPOSED SIDEWALK AREA PICTURES

DATE: 7/16/15 JOB N

JOB NO.: **14058**



SHEET 4 OF 4





AARC GEDDES ROAD SIDEWALK CHALLENGES

The Club is supportive of, and has agreed to participate in an area wide assessment district for the provision of sidewalks in the area – currently none exist in the Ann Arbor Hills area.

The Club has proposed to construct a sidewalk along Hickory Lane down to Geddes and a cross walk to get to the new Geddes Road Multi-purpose path. This is entirely consistent with what the City is providing for with the Geddes Road improvement project. The City is NOT proposing any walks along the south side of Geddes due to the presence of steep slopes, underground utilities, natural features and overhead utility lines and the high cost associated with the relocation of such.

SIDEWALK ALONG GEDDES

If a sidewalk is placed along the south side of Geddes Road there will be significant challenges to overcome and unprecedented cost associated with such. We are asking for a waiver to provide the sidewalk along the south side of Geddes, consistent with previous waivers granted, for the following reasons:

- The ROW between the fence/property line to the back of curb is very limited. There
 is 8 feet to work with.
- Would require the re-location of; one hydrant, three street lights, three utility poles along with power, cable and phone lines, reconstruction of three manholes, probable removal of the fence and trees, and construction of a retaining wall.
- In the case that the existing fence is removed it is understood that the County Health Dept. will require a new fence type with no footholds.
- It would be in the most undesirable of all possible sidewalk location design scenarios;
 - 1. Against the back of curb
 - 2. Close to traffic
 - 3. Snow plow tailings and water splashes
- The process of planning and implementing the relocation of the overhead utilities will likely take two years before the walk could be completed. This does not work well with the construction schedule of the current Geddes Road project which is slated for completion next year.
- Prohibitive cost. Approximately \$218,000
 - \$416/If relocate O/H utility lines. A temporary pole line will have to be constructed on AARC property to continue service while the permanent line is being buried.

\$135/If relocate U/G utilities; light poles; retaining wall, grading, fencing and trees.

\$20/If for the sidewalk itself.

\$571/If total. That's \$1713 per step. (City is paying \$380/If across street)

Memorandum July 30, 2015 Page 2

The city has chosen to **not** construct a walk on the south side of the recently approved Geddes Road reconstruction project so the justification is unclear why a seasonal private property owner would be expected to do differently.

Our understanding is that the Geddes sidewalk is being requested by the City based on the policy stated in the Non-Motorized Transportation Plan. The language in 3.1 Accommodating Bicycle and Pedestrian Travel section 1. states:

"Bicycle and Pedestrian ways shall be established in new construction and reconstruction projects on both sides of a street in all urbanized areas unless one or more of two conditions are met.

- a) bicyclists and pedestrian are prohibited by law from using the roadway. In this instance, a greater effort may be necessary to accommodate bicyclist and pedestrians elsewhere within the right of way or within the same transportation corridor.
- b) the cost of establishing bikeways or walkways would be excessively disproportionate to the need or probable use. Excessively disproportionate is defined as exceeding twenty five percent of the cost of the larger transportation project."

This language brings up a few questions as to its applicability to the Racquet Club project. First is that if the City were to follow this policy why was a sidewalk not planned on both sides of Geddes as part of the current City project per the opening sentence above? Is this portion of the City considered an "urbanized area"? Secondly, the language appears to be concerning transportation projects and clearly the Racquet Club proposal is not a transportation project. Thirdly, even if the interpretation is accepted that this language is applicable and the baseline to be used is the City Geddes project, the costs of this project far exceeds the 25% defined in section b. \$571/lf is 50% greater than even the very high priced City project across the street at \$380/lf. A typical sidewalk costs \$20/lf which, if that were to be the baseline, then the \$571/lf represents a 2,800% increase.

A privately funded public improvement needs to be a *reasonable* request for a defensible public benefit. Based on the scope of the Geddes road improvements, the City obviously doesn't feel a south side sidewalk a high priority, and the cost to construct this walk is certainly not *reasonable*. Therefore we feel justified in asking for a waiver of this request to construct a sidewalk along the south side of Geddes Road.