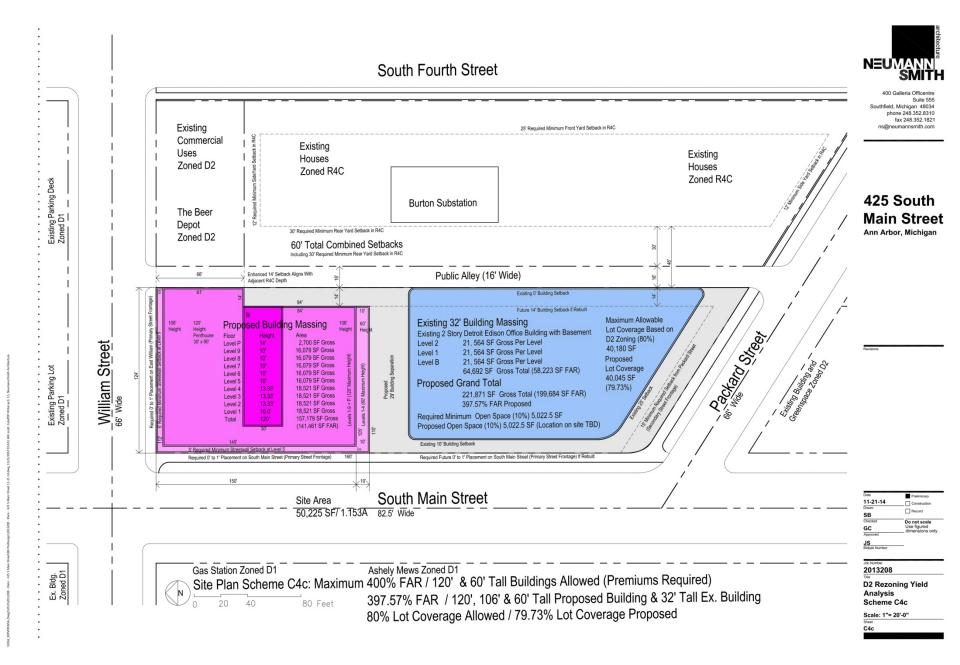
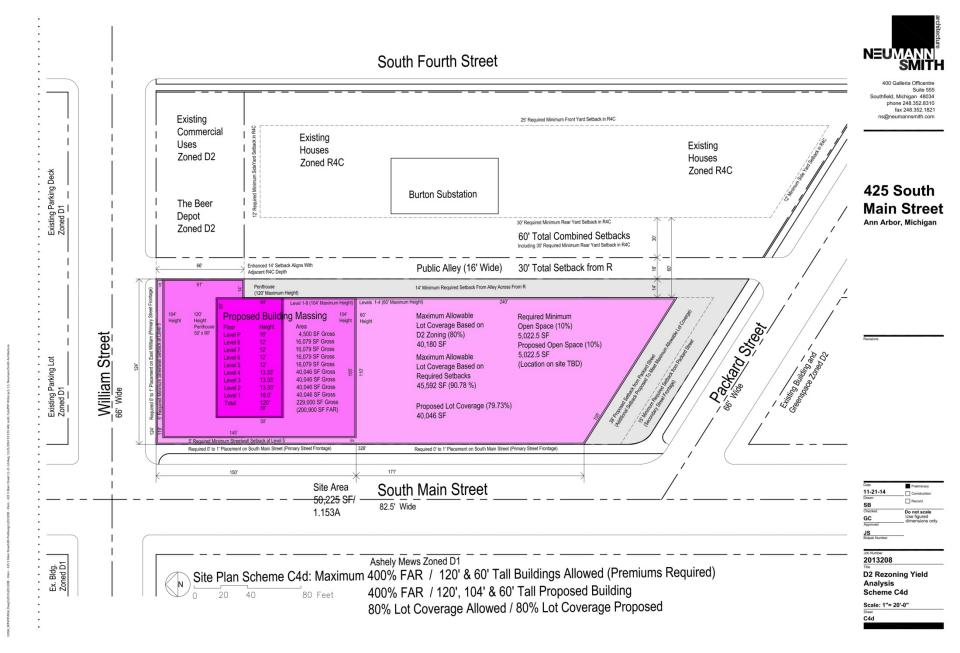


Existing Site Plan



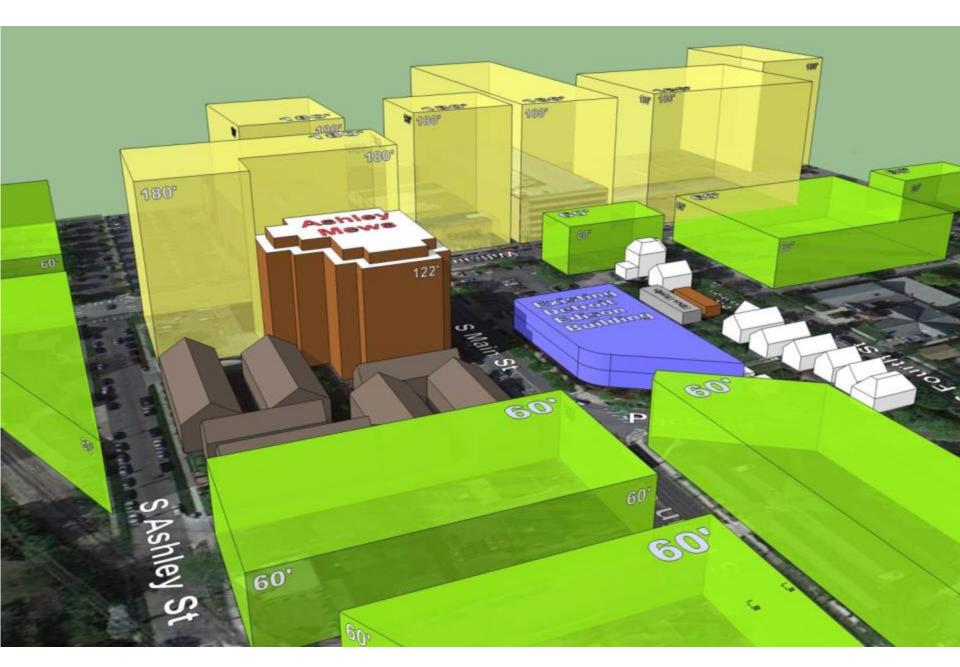
Scheme C4c Site Plan Proposed 397.57% FAR / 9-4-2 Stories + Pent / 120', 106' & 60' Building & 32' Exist. Bldg.



Scheme C4d Site Plan Proposed 400% FAR / 8-4 Stories + Pent / 120', 104' & 60' Building



Existing Aerial View looking Northeast



Existing Aerial View looking Northeast showing Allowable Neighboring D1-180' and D2-60' Heights



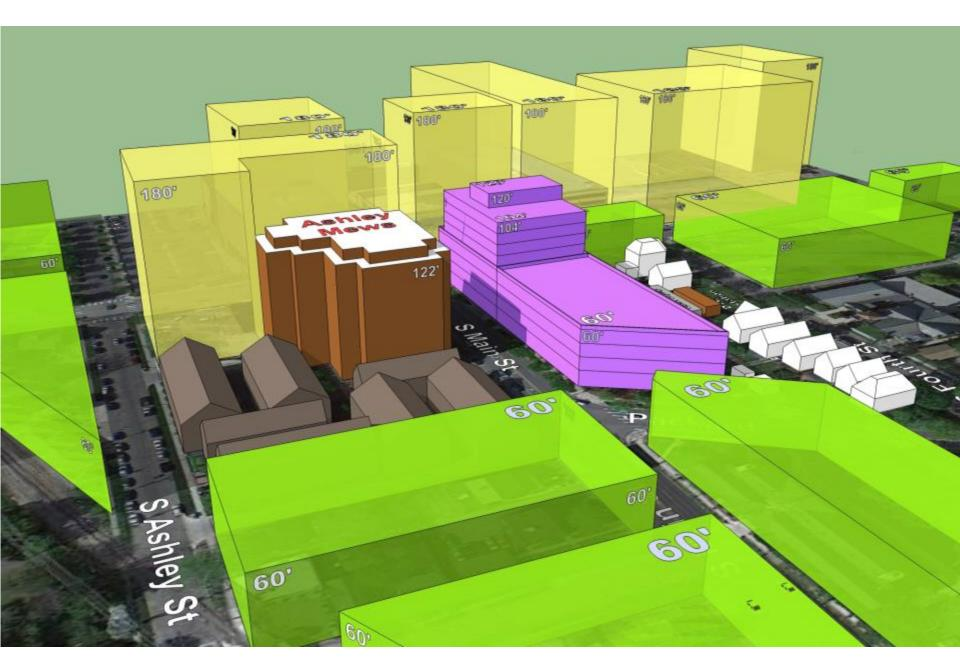
Scheme C4c Aerial View looking Northeast showing Proposed 120', 106' & 60' Building & Exist. 32' Building



Scheme C4c Aerial View looking Northeast showing Shadow Study at 07-24 3PM



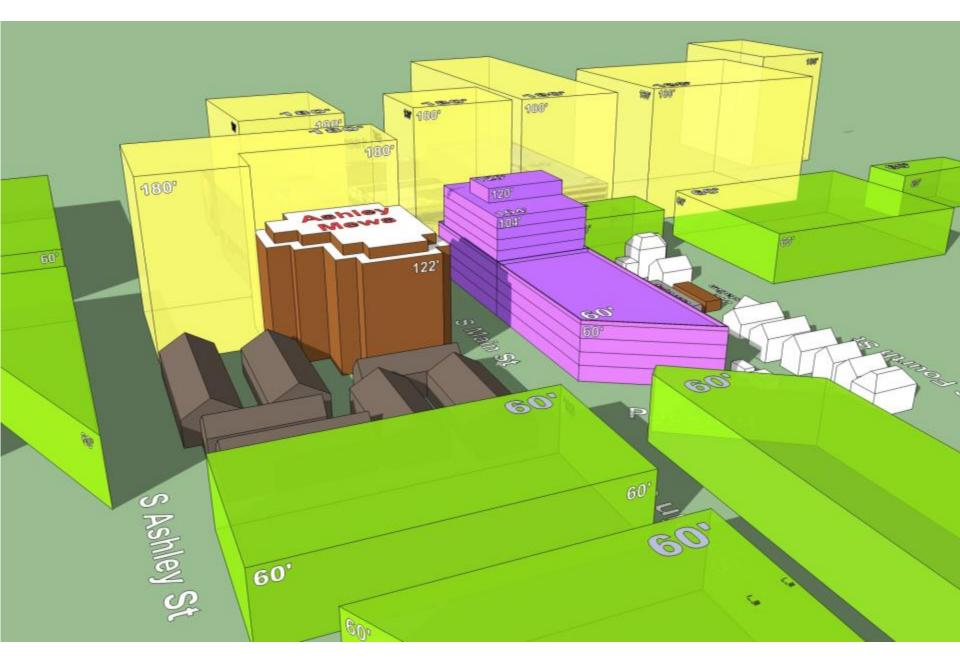
Scheme C4c Aerial View looking Northeast showing Shadow Study at 03-21 3PM and 09-21 3PM



Scheme C4d Aerial View looking Northeast showing Proposed 120', 104' & 60' Building



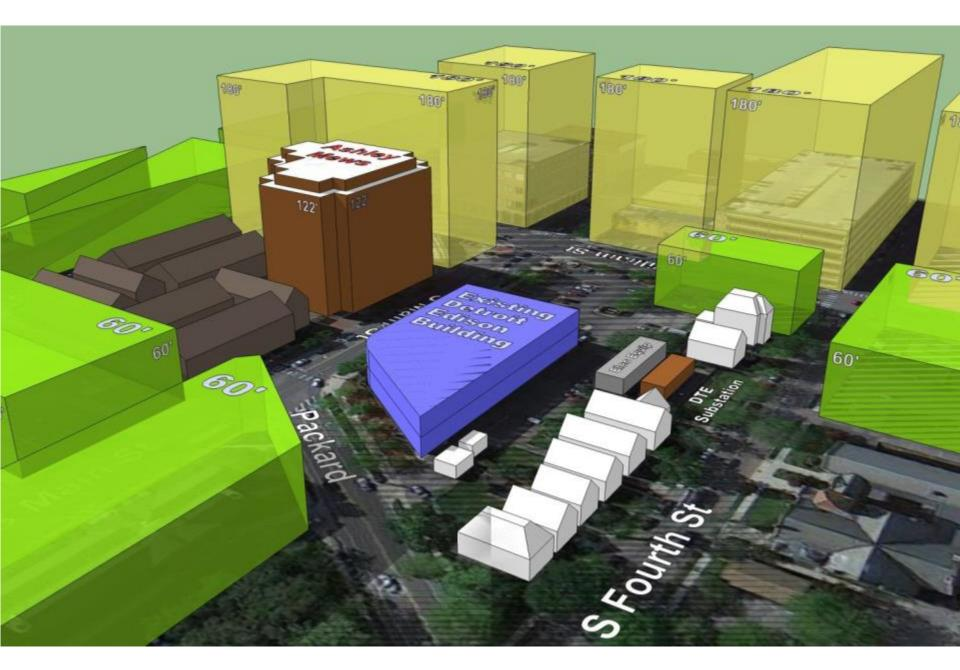
Scheme C4d Aerial View looking Northeast showing Shadow Study at 07-24 3PM



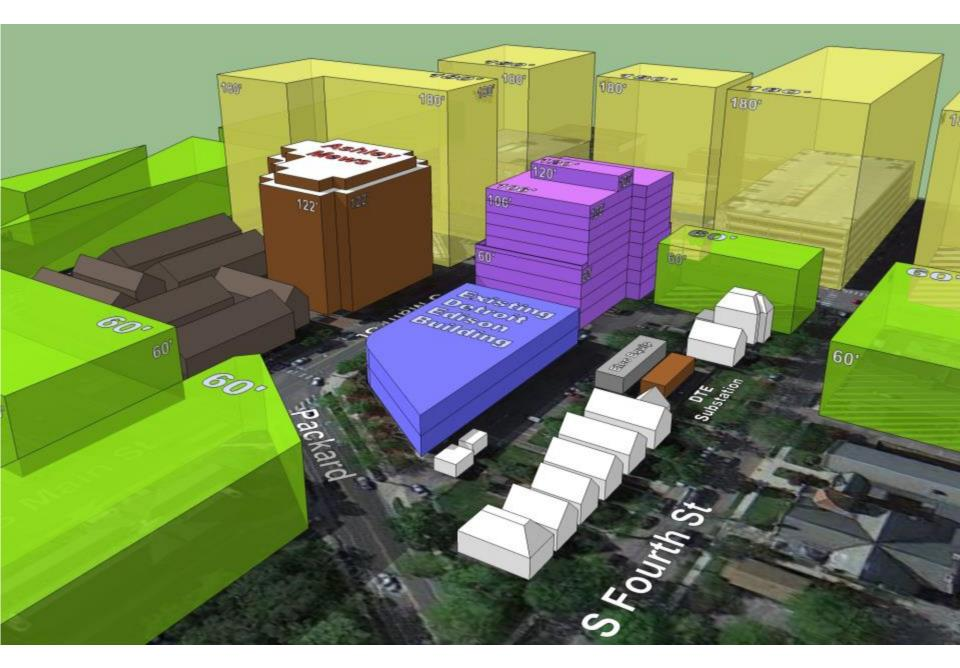
Scheme C4d Aerial View looking Northeast showing Shadow Study 03-21 3PM and 09-21 3PM



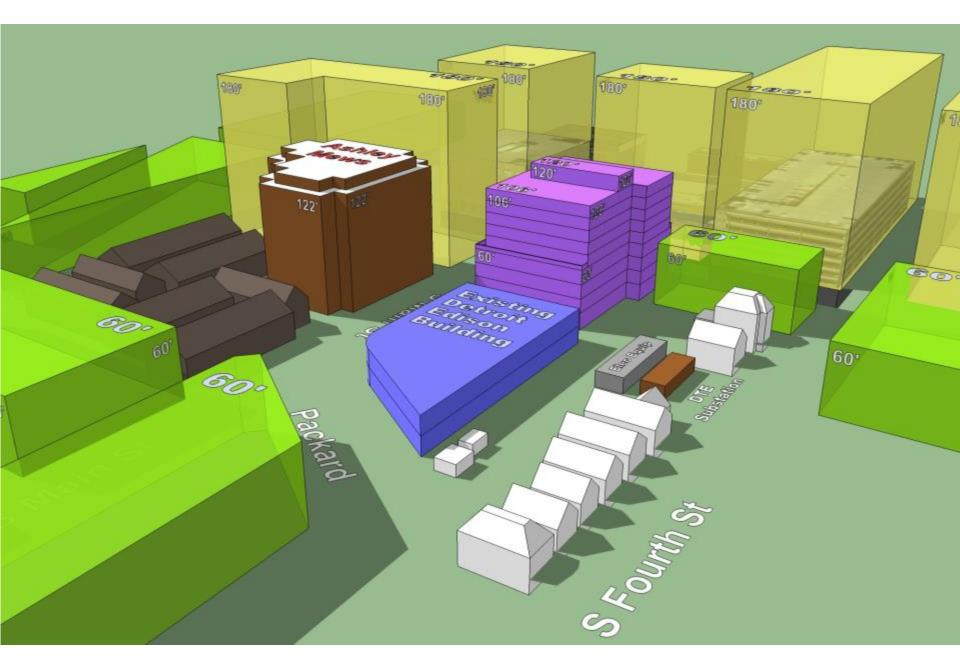
Existing Aerial View looking Northwest



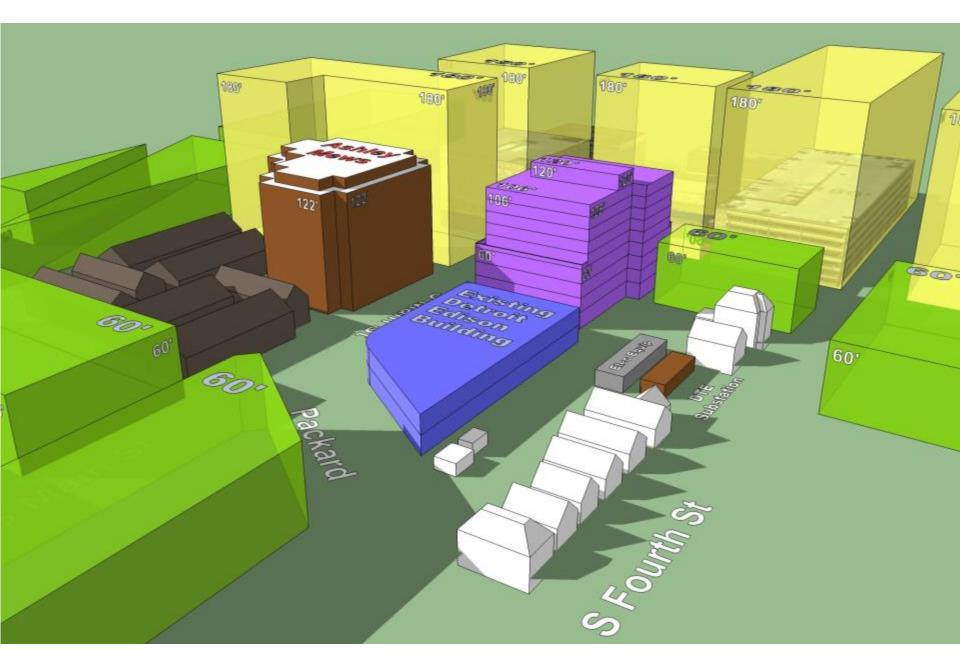
Existing Aerial View looking Northwest showing Allowable Neighboring D1-180' and D2- 60' Heights



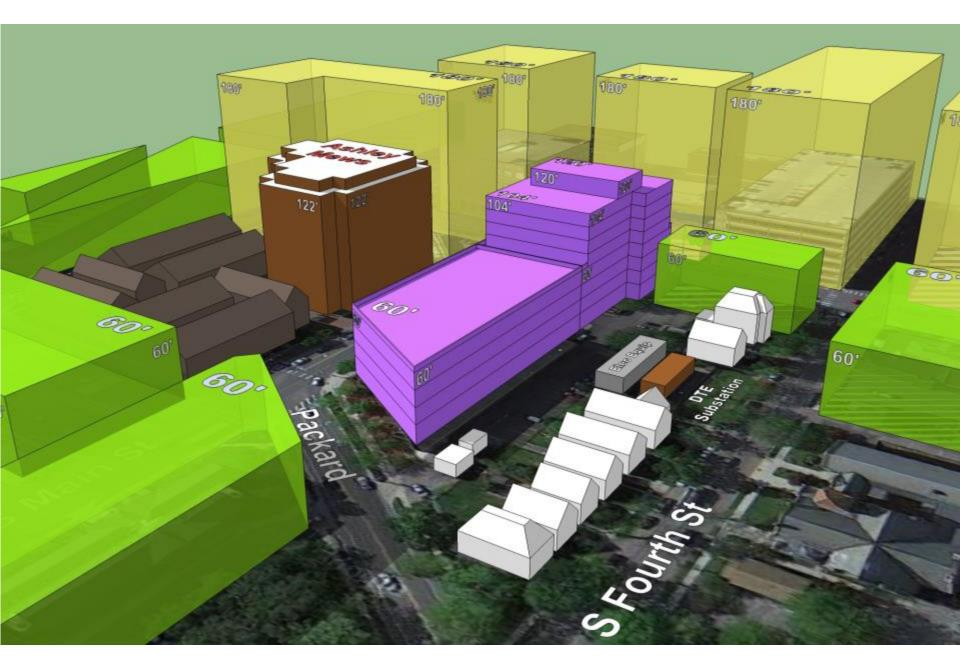
Scheme C4c Aerial View looking Northwest showing 120', 106' & 60' Building & Exist. 32' Bldg.



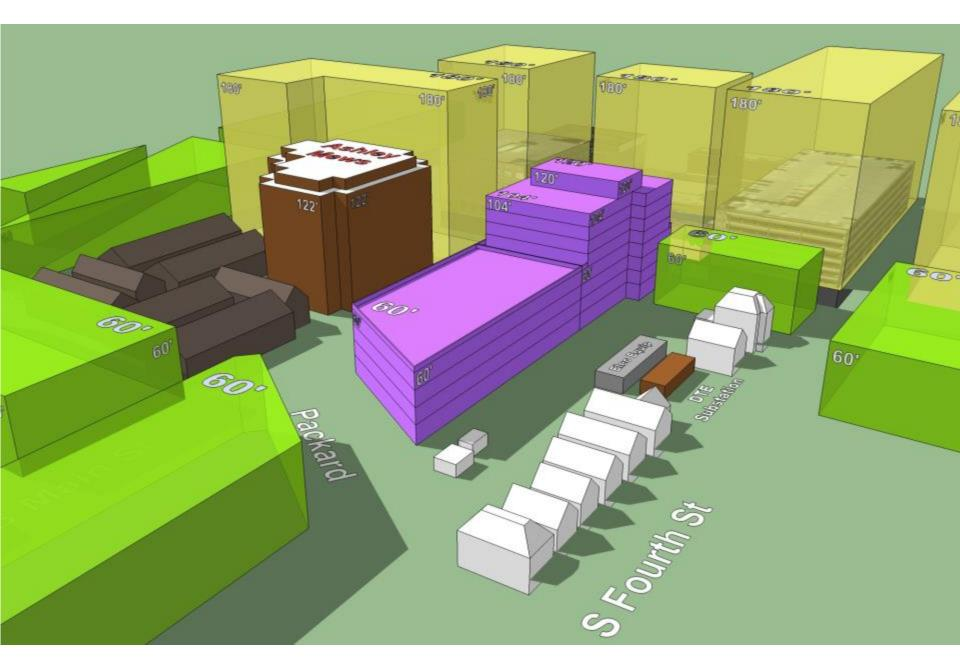
Scheme C4c Aerial View looking Northwest showing Shadow Study 07-24 3PM



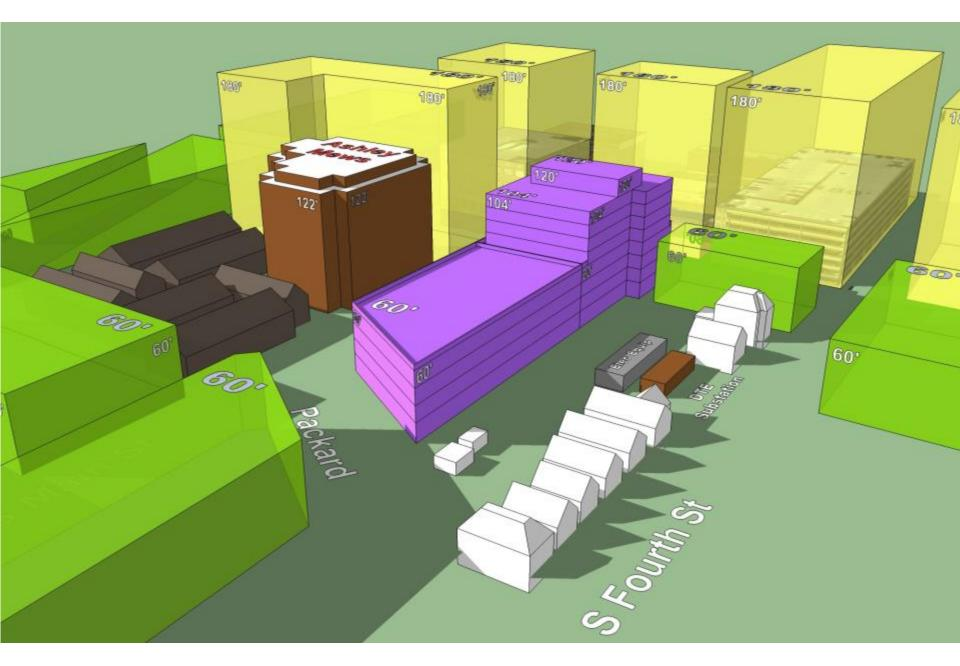
Scheme C4c Aerial View looking Northwest showing Shadow Study at 03-21 3PM and 09-21 3PM



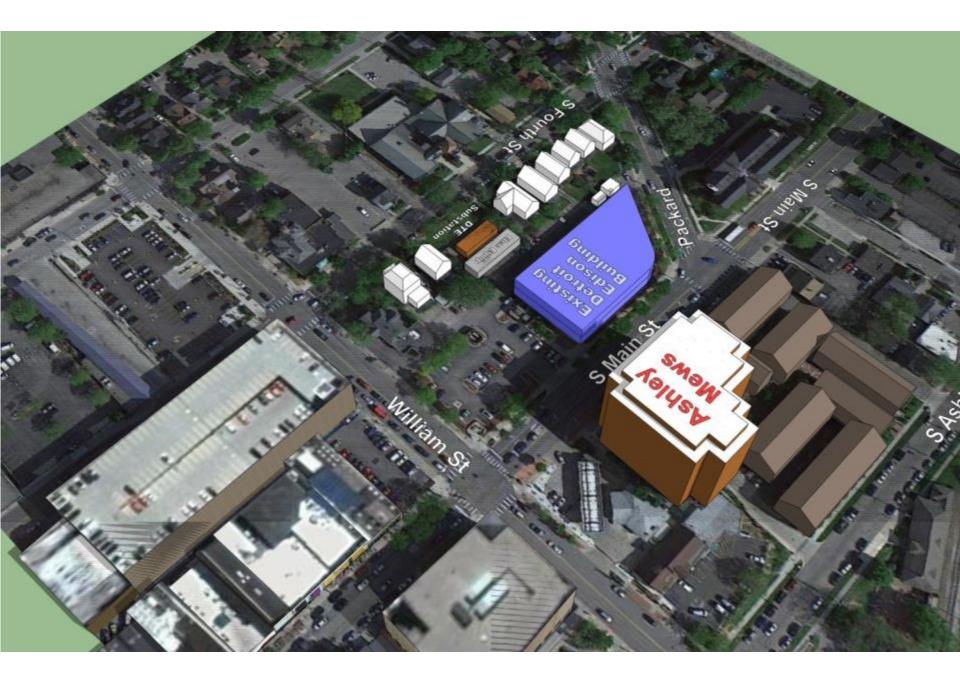
Scheme C4c Aerial View looking Northwest showing Proposed 120', 104' & 60' Building



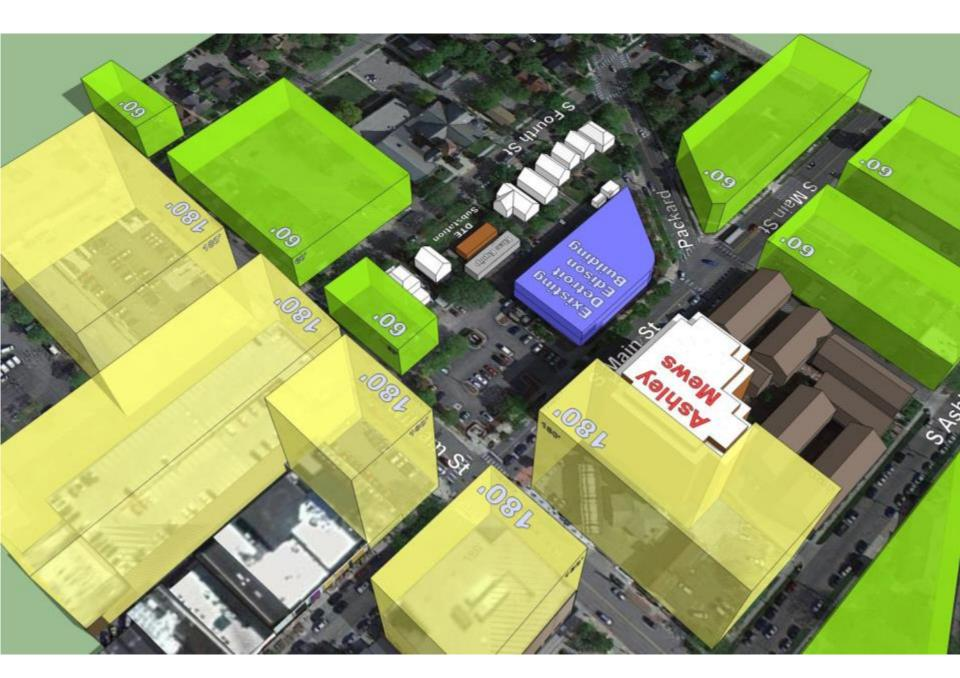
Scheme C4d Aerial View looking Northwest showing Shadow Study 07-24 3PM



Scheme C4d Aerial View looking Northwest showing Shadow Study at 03-21 3PM and 09-21 3PM



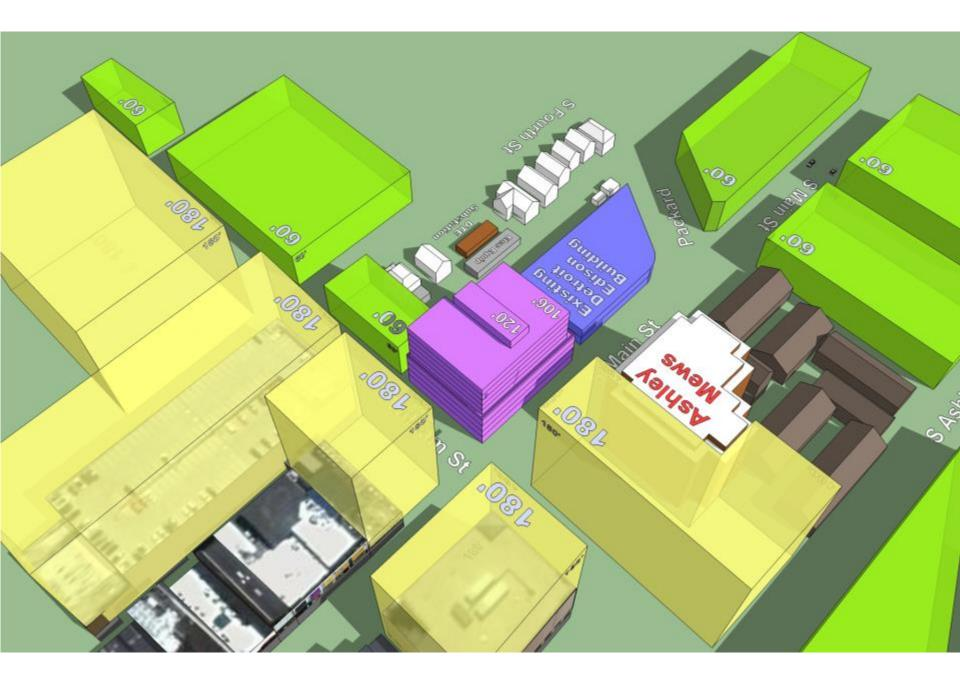
Existing Aerial View looking Southeast



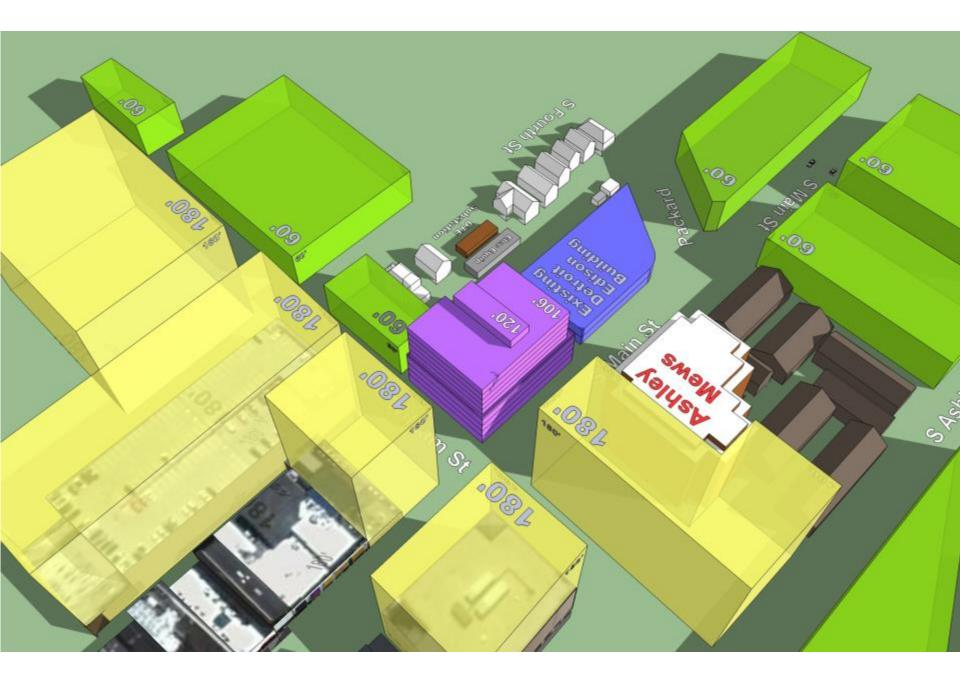
Existing Aerial View looking Southeast showing Allowable Neighboring D1-180' and D2- 60' Heights



Scheme C4c Aerial View looking Southeast showing Proposed 120', 106' & 60' Building and Exist. 32' Bldg.



Scheme C4a Aerial View looking Southeast showing Shadow Study 07-24 3PM



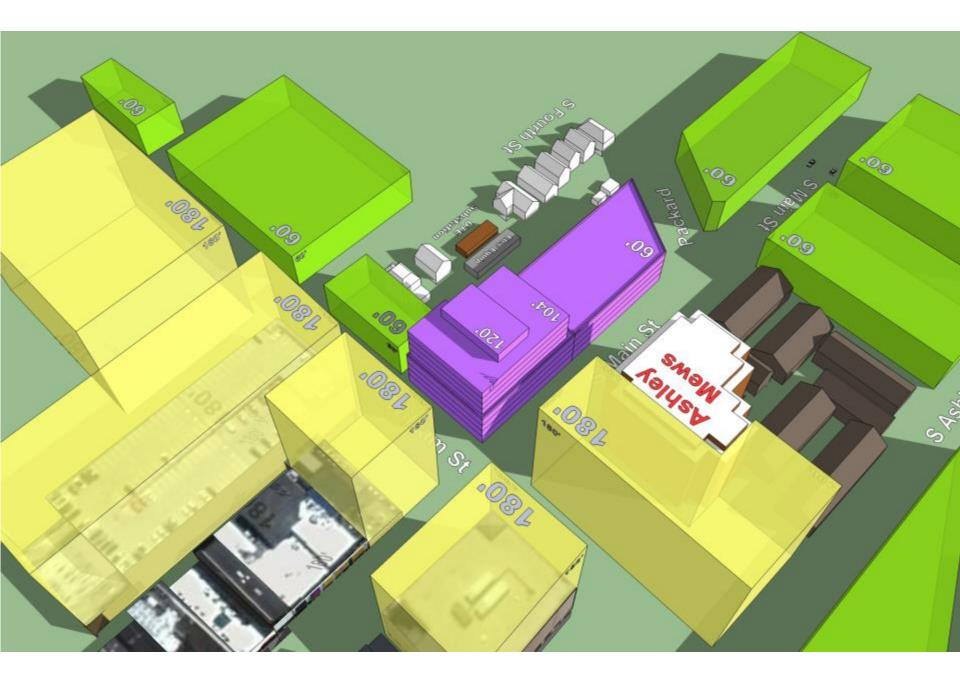
Scheme C4a Aerial View looking Southeast showing Shadow Study at 03-21 3PM and 09-21 3PM



Scheme C4d Aerial View looking Southeast showing Proposed 120', 104' & 60' Height



Scheme C4d Aerial View looking Southeast showing Shadow Study 07-24 3PM



Scheme C4d Aerial View looking Southeast showing Shadow Study at 03-21 3PM and 09-21 3PM



Existing Aerial View looking West



Existing Aerial View looking West showing Allowable Neighboring D1-180' and D2- 60' Heights



Scheme C4c Aerial View looking West showing Proposed 120', 106' & 60' Building and Exist. 32' Bldg.



Scheme C4c Aerial View looking West showing Shadow Study 07-24 3PM



Scheme C4c Aerial View looking West showing Shadow Study at 03-21 3PM and 09-21 3PM



Scheme C4d Aerial View looking West showing Proposed 120', 104' & 60' Height



Scheme C4d Aerial View looking West showing Shadow Study 07-24 3PM



Scheme C4d Aerial View looking West showing Shadow Study at 03-21 3PM and 09-21 3PM