PLANNING AND DEVELOPMENT SERVICES STAFF REPORT

For Planning Commission Meeting of December 02, 2014

SUBJECT: 2250 Ann Arbor-Saline Road Zoning and Site Plan for City Council Approval (2250 Ann Arbor-Saline Road) File Nos. A14-003, Z14-017 & SP14-023

PROPOSED CITY PLANNING COMMISSION MOTION

The Ann Arbor City Planning Commission hereby recommends that the Mayor and City Council approve the 2250 Ann Arbor-Saline Road Annexation, R4B Multiple-Family Dwelling Zoning, Site Plan and Development Agreement, subject to preliminary plan approval by the Washtenaw County Water Resources Commissioner.

PROPOSED CITY PLANNING COMMISSION MOTION

The Ann Arbor City Planning Commission hereby recommends that the Mayor and City Council approve the 2250 Ann Arbor Saline Road Wetland Use Permit, to remove up to 1,728 square feet of wetland area, and mitigation plan, including construction of at least 2,592 square feet of new wetland, restoration and monitoring of the remaining wetland area.

STAFF RECOMMENDATION

Staff recommends that the annexation, zoning and site plan be **approved** because it is within the City's water and sewer service area and the proposed R4B zoning is consistent with the adjacent zoning, surrounding land uses and the Master Plan Future Land Use Element.

Staff recommends that the wetland use permit be **approved** because issuance of the permit is in the public interest, the permit is necessary to realize the benefits from the development, and the activity is otherwise lawful.

LOCATION

The site is located on the west side of Ann Arbor-Saline Road, just south of Scio Church Road (South Area, Malletts Creek Watershed, Ward 4).

DESCRIPTION OF PETITION

The subject site is 5.34 acres and currently in Pittsfield Township's jurisdiction. The petitioner is requesting R4B (Multiple-Family Dwelling District) zoning and site plan approval in order to construct 75 attached residential units in a single building. The site will need to be annexed from

Pittsfield Township. When the annexation is accepted by the State of Michigan, the site plan and zoning will proceed to City Council for final action. Residential units will be a mix of one (20), two (53) and three (2) bedrooms and will range in size from 785 square feet to 2,098 square feet.

The building will be marketed to active adults and will contain a community gathering area, exercise room and outdoor pool. Outdoor amenities will also be provided including a water feature, fire pit, walking paths and outdoor seating areas. There will be a total of 154 parking spaces provided on the site, 79 of these spaces enclosed underneath the building, the remaining 75 spaces provided in an exterior parking lot. The site is proposed to be accessed by two curb cuts, the primary access will be from Ann Arbor-Saline Road with a secondary gated access from Lambeth Road to the west. The security gate on the secondary access will be controlled through a security card permitting only residents and emergency services to use this for vehicular traffic. A new sidewalk will be constructed that will connect the existing neighborhood to the west to the non-motorized path along Ann Arbor-Saline Road. There are two AAATA bus stops near the site on Ann Arbor-Saline Road, one to the north and one south of the proposed driveway. Solid waste and recycling facilities will be provided adjacent to the underground parking entrance.

Storm water management will be provided in a detention basin in the southwest corner of the site. Currently no storm water treatment exists for the site. The location of the basin is at a natural low point for the site and the adjacent neighborhoods. The surrounding neighborhoods have been subject to flooding during extreme weather events. The petitioner and property owner have worked with the City and adjacent property owners from the adjacent Village Oaks neighborhood, in order to engineer a much larger storm water facility than is required for the impervious surface on the site alone. The extra capacity will serve to absorb the additional storm water from off-site and release over time to minimize flooding in downstream neighborhoods. The City and the owner will have an agreement that covers the installation and management of the regional storm water system.

There are 6 landmark trees located on the site. The site plan indicates all 6 will be removed for construction of the building or site elements such as parking or detention. All landmark trees removed will be mitigated onsite as required by City Code. The petitioner will plant 29 trees with a total of 72.5 caliper inches on the site for mitigation.

There are three small wetlands located on the site totaling 1,728 square feet. These wetlands will be removed for construction of the large regional storm water basin. The wetlands will be mitigated on site with the installation of 2,592 square feet of wetland on the site as required by City Code. The new wetland will be located near the northwest corner of the site.

The estimated cost of construction is \$3,500,000.

CITIZEN PARTICIPATION

The petitioner held a meeting for interested citizens on March 12, 2014. Invitations were sent to all residents and property owners within 1,000 feet of the site as well as all subscribers to the GovDelivery planning update service. Thirty people attended the meeting. The attendees asked questions about storm water controls, neighborhood flooding and neighborhood traffic. The full report provided by the petitioner is attached.

SURROUNDING LAND USES AND ZONING

	LAND USE	ZONING
NORTH	Residential	R4B (Multiple-Family Residential District)
EAST	Commercial	C1B (Community Convenience Center)
SOUTH	Residential	R2A (Two-Family Dwelling District)
WEST	Residential	R1C (Single-Family Residential District)

COMPARISON CHART

		EXISTING	PROPOSED	REQUIRED		
Zo	oning	TWP (Township)	R4B	R4B		
G	ross Lot Area	5.34 acre	5.34 acre	.32 acre (14,000 sf MIN)		
မှု Front		N/A	40 ft	15 ft MIN 40 ft MAX		
Setbacks	Side(s)	N/A	31.3 ft (South) ** 60.9 ft (North) **	70.88 ft MIN (South)* 75 ft MIN (North) *		
Š	Rear	N/A	230.9 ft	30 ft MIN		
	inimum Useable pen Space	N/A	83%	55% MIN		
	inimum Active pen Space	N/A	28,000 sf	22,200 sf MIN		
He	eight	N/A	44.75 ft	45 ft MAX (for buildings with parking underneath at least 35% of building)		
	arking - utomobiles	N/A	79 spaces-under structure 75 spaces- surface lot 154 spaces - Total	111 spaces MIN		
Pa	arking – Bicycles	N/A	16 spaces 8 Class A (garage) 8 Class C	15 spaces MIN 50% – Class A 50%– Class C		

*Required side setback shall be increased 1 ½ inches for each foot of building length over 50 feet.

** Per Chapter 55, 5:62(2) As an alternate to providing the additional side setback for a section of the building as required due to the building length exceeding 50 feet, a greater amount of useable open space has been provided between the minimum required setback and the building in another section.

HISTORY

The parcel currently is vacant. Early (pre-1960) aerial photographs indicate the land was used for some limited farming. In recent years, the parcel had contained a single-family house and accessory buildings. The house and detached garages were demolished in 2005.

PLANNING BACKGROUND

The <u>City of Ann Arbor Master Plan: Land Use Element</u> identifies this parcel as part of Site 1 in the South Area. Single-family detached uses are recommended adjacent to the Lansdowne Subdivision and south of The Meadows Condominiums. Future residential uses will need to have linkages to Ascot Street for access to Lawton School and Lansdowne Park. This recommendation is based on the 1990 South Area Plan.

Chapter Five of the <u>City of Ann Arbor Master Plan: Land Use Element</u> recommends providing pedestrian, bicycle and transit connections and amenities to encourage alternatives to vehicular access by increasing travel choices. They include but are not limited to: a) providing safe, well lighted and convenient pedestrian and bicycle paths between development projects, along major and minor streets and to transit stops, b) providing secure bicycle storage facilities such as covered parking or lockers, c) providing conveniently located bus shelters that are close to stores and street crossings, and d) designing sites with an emphasis on pedestrians, bicyclists and transit riders.

Chapter Five of the <u>City of Ann Arbor Master Plan: Land Use Element</u> states an objective of locating high residential densities near mass transit routes and in proximity to commercial, employment and activity centers. Another objective is improving transportation integration between neighborhoods.

STAFF COMMENTS

<u>Systems Planning</u> – Adequate utilities exist to serve the site. Twenty-one footing drain disconnects or equivalents will be required.

The City's FY2014-2019 Capital Improvement Plan has identified the need for a regional storm water detention basin to be constructed within the area of this proposed development site. The Systems Planning Unit has been working with the petitioner's project team for implementation of the regional storm water detention basin in conjunction with the proposed development. An agreement is being drafted and will be forwarded to the petitioner when completed for their review.

<u>Traffic</u>- The City's Traffic Engineer has reviewed the project and determined that a traffic impact study was not required. The threshold for the requirement of a traffic impact study is a peak hour trip generation of 50 trips; the proposed development is estimated to generate around 25 peak hour trips, well below the threshold to require the study.

The site plan as submitted does not have general purpose connection to Lambeth, only a gated emergency and resident access point. Traffic Engineering staff supports a general purpose connection as it would benefit the public providing for improved neighborhood connectivity, a

reduction in vehicle-miles travelled, improved emergency response times, and improved routing for snow plowing and trash pickup.

<u>Fire</u> – Fire hydrant coverage is being met, an additional hydrant will be installed on the site. The Fire Marshall supports the gated connection to Lambeth Drive for secondary access to the site. While the connection is not required because the project is less than 100 units, it is preferred to have multiple access routes available when it is possible to install them.

<u>Planning</u> – Planning staff supports the project as proposed. The project will help provide a diversity of housing product in the area appealing primarily to an active adult market. The amenities provided on site will be targeted for older residents, and the majority of units will be one and two bedrooms. While not consistent with the 1990 Master Plan site specific recommendation, the proposed use is consistent with the adjacent land uses to the north and many of the <u>City of Ann Arbor Master Plan: Land Use Element</u> objectives including locating high residential densities near mass transit routes and in proximity to commercial, employment and activity centers.

Staff encouraged the petitioner to consult the City's Land Use Element for design guidelines for the design of the building as well the overall site layout. The design of the building places the majority of the massing away from the adjacent single and two-family developments to the south and west. Providing parking underneath permits the petitioner to build up to 45 feet in height, this allows the massing to be consolidated into one building. As a result, the majority of the site (83%) is considered useable open space, which is significantly above the minimum requirement of 55% useable open space in the R4B District. The proposed multiple-family use and R4B Zoning is consistent with the adjacent zoning to the north of the site. The density proposed would result in 13.9 units per acre; the maximum density permitted in the R4B Zone is 15 units per acre.

The petitioner has also worked extensively with the City to provide a solution to the regional flooding problem in the area. The detention basin will be significantly oversized in order to detain water flowing onto the site from the adjacent area. There is currently no storm water detention provided on the parcel, as result water now flows directly off of the property to adjacent neighborhoods to the south.

A Development Agreement has been written to address utility, storm water basin maintenance and on-site improvements.

<u>Parks</u> – Petitioner has provided some outdoor amenities, however the location of the volleyball court is not supported by Parks staff. Staff has suggested providing outdoor exercise equipment (instead of the volleyball court) to compliment the interior gym. If this provided, Parks staff may be able to reduce or waive the requested parks contribution. If there are no exterior amenities provided for residents, the requested donation will be \$46,500.

Prepared by Matt Kowalski Reviewed by Alexis DiLeo

Attachments: Parcel/Zoning Map Aerial Photo Site Plan Landscape Plan

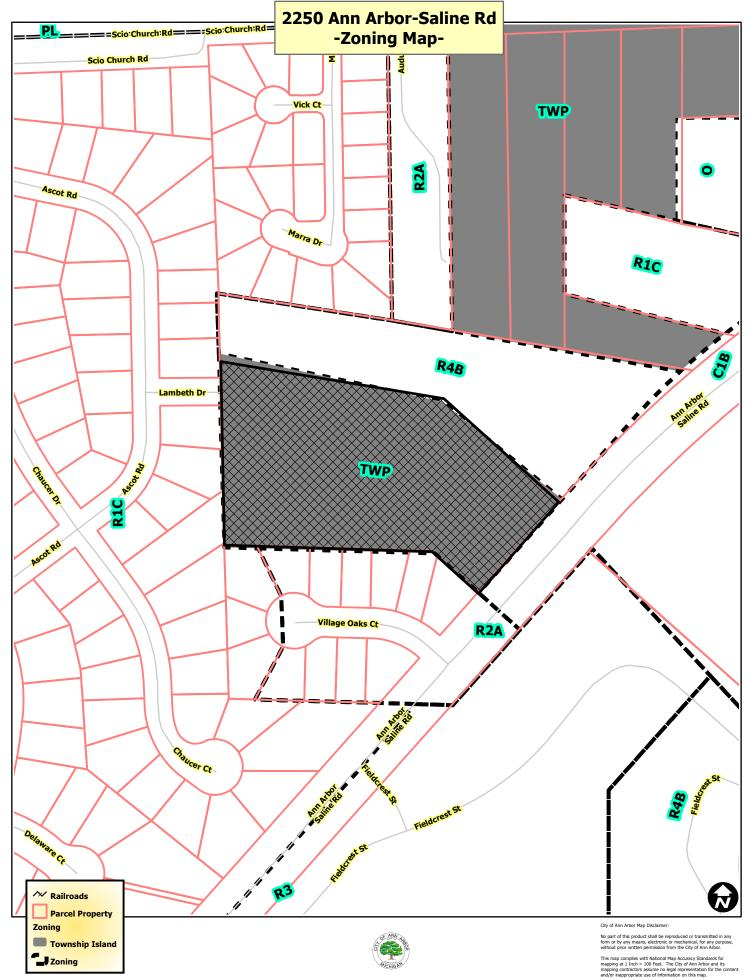
> Zoning Application Draft Development Agreement Citizen Participation Report

c: Petitioner: Mirafzali Family LLC 1125 Country Club Drive Ann Arbor, MI 48105

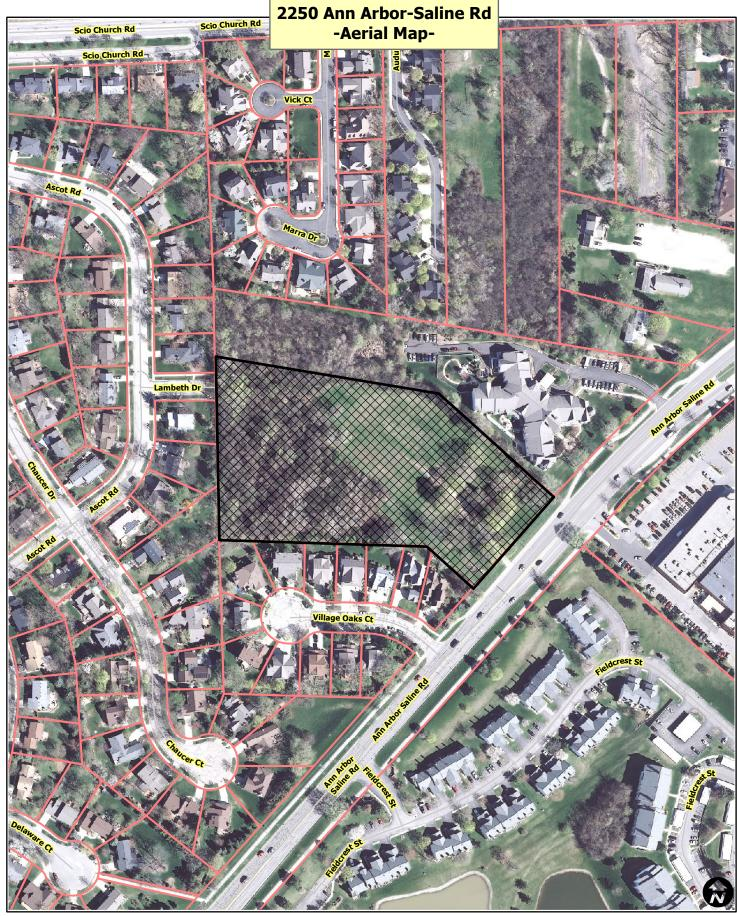
Petitioner's Representative:

Brad Moore J. Bradley Moore & Associates 4844 Jackson Road Suite 150 Ann Arbor, MI 48103

City Attorney Systems Planning File Nos. SP14-023, A14-003, Z14-017



Map Created: 4/1/2013



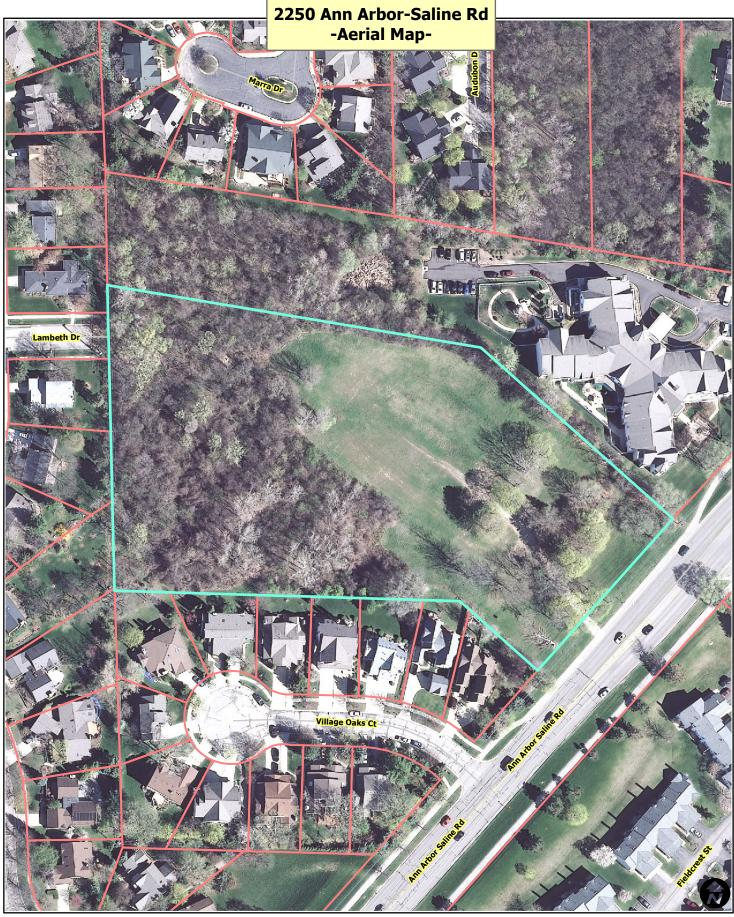




City of Ann Arbor Map Disclai

No part of this product shall be reproduced or transmitted in any form or by any means, electronic or mechanical, for any purpose, without prior written permission from the City of Ann Arbor.

This map complies with National Map Accuracy Standards for mapping at 1 Inch = 100 Feet. The City of Ann Arbor and its mapping contractors assume no legal representation for the content and/or mappropriate use of information on this map. Map Created: 4/1/2013





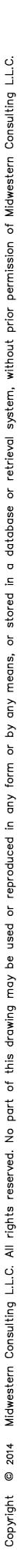


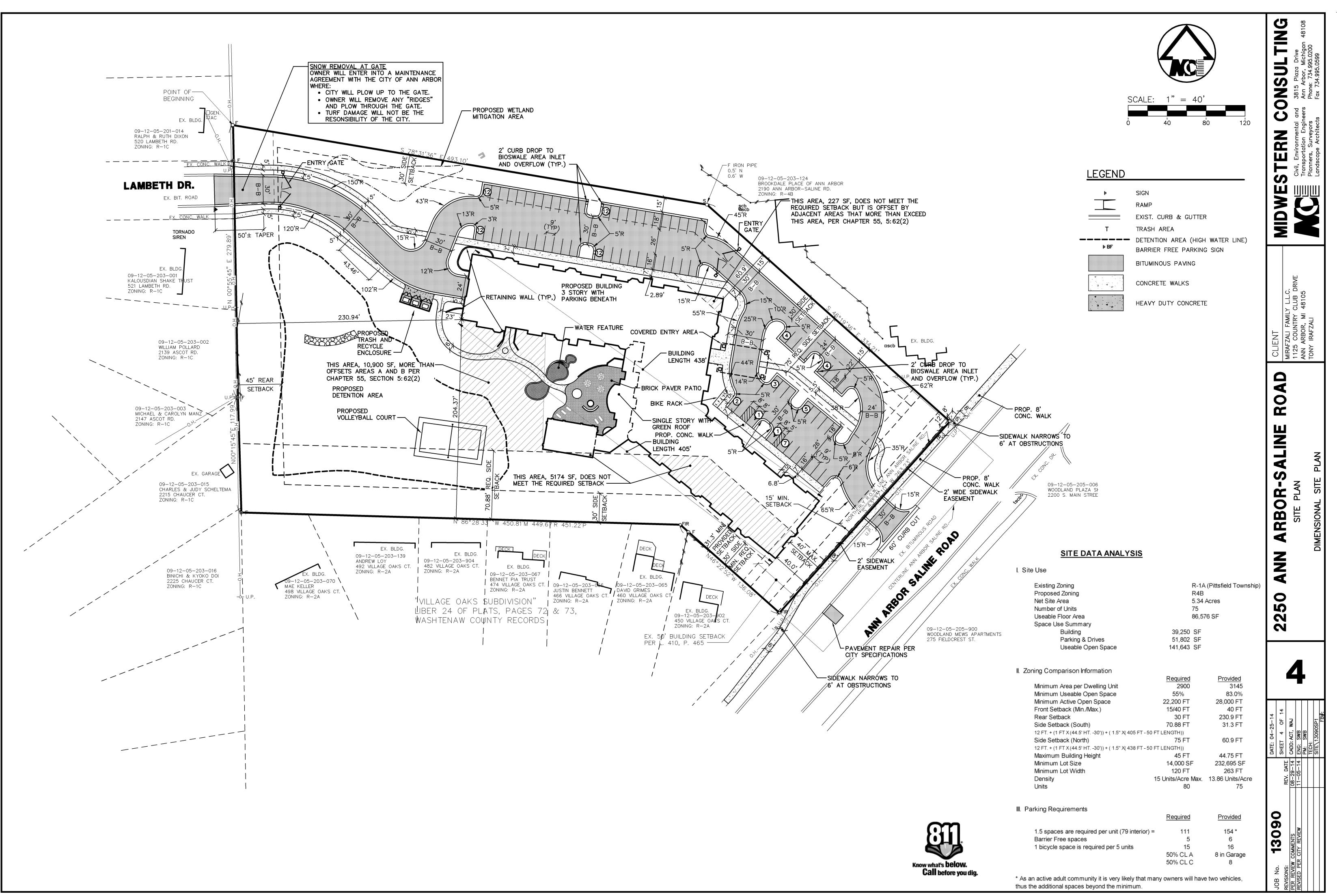
City of Ann Arbor Map Disclaim

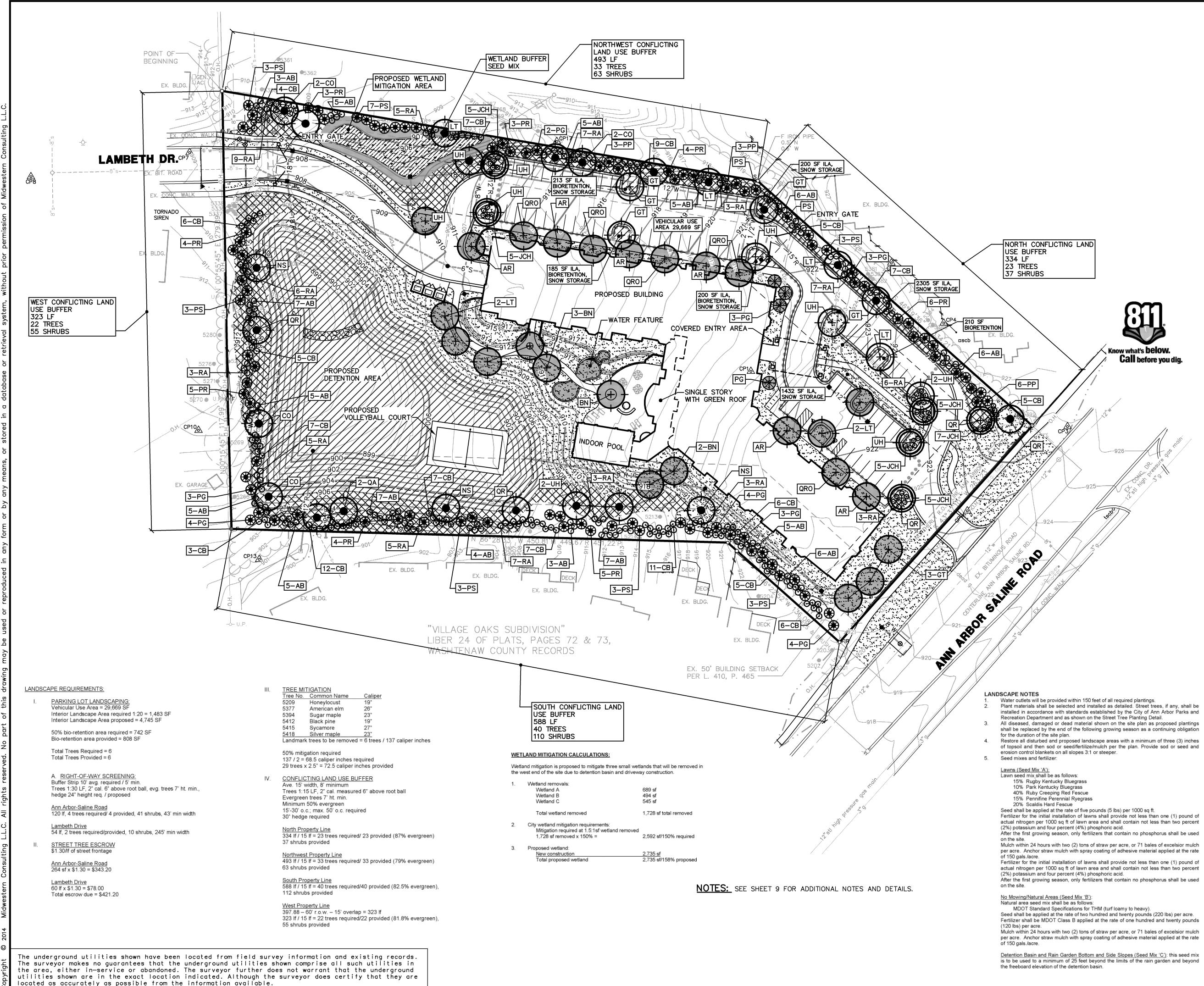
No part of this product shall be reproduced or transmitted in any form or by any means, electronic or mechanical, for any purpose, without prior written permission from the City of Ann Arbor.

This map complies with National Map Accuracy Standards for mapping at 1 Inch = 100 Feet. The City of Ann Arbor and its mapping contractors assume no legal representation for the content and/or mappropriate use of information on this map. Map Created: 4/1/2013

R:\13090\ACAD\SITE\13090SP1.dwg, 04, 11/7/2014 12:12:28 PM

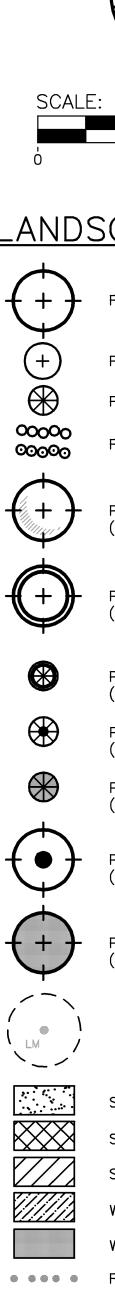






Fertilizer shall be MDOT Class B applied at the rate of one hundred and twenty pounds Mulch within 24 hours with two (2) tons of straw per acre, or 71 bales of excelsior mulch per acre. Anchor straw mulch with spray coating of adhesive material applied at the rate

Detention Basin and Rain Garden Bottom and Side Slopes (Seed Mix 'C'): this seed mix is to be used to a minimum of 25 feet beyond the limits of the rain garden and beyond



_ANDSCAPE LEGEND PROPOSED CANOPY TREE PROPOSED FLOWERING TREE PROPOSED EVERGREEN TREE PROPOSED SHRUBS

1″ = 40

PROPOSED CANOPY TREE (INTERIOR VUA)

PROPOSED CANOPY TREE (R.O.W. SCREEN)

PROPOSED EVERGREEN TREE (R.O.W. SCREEN)

PROPOSED EVERGREEN TREE (CLU BUFFER)

PROPOSED EVERGREEN TREE (LANDMARK REPLACEMENT)

PROPOSED CANOPY TREE (CLU BUFFER)

PROPOSED CANOPY TREE (LANDMARK REPLACEMENT)

EXISTING TREE TO REMAIN

SEED MIX "A" SEED MIX "B" SEED MIX 'C' WETLAND SEED MIX WETLAND BUFFER SEED MIX PROPOSED VEHICULAR USE AREA 185 SF ILA INTERIOR LANDSCAPE AREA (TYP.)

Garden/ Bioretention See	d Mix		
Botanical Name	Common Name	Application	
Andropogon gerardii	Big Blue -Stem	8 oz/acre	
Carex vulpinoidea	Fox Sedge	4 oz/acre	
Elymus canadensis	Canada Wild Rice	8 oz/acre	
Koeleria macrantha	June Grass	1 lbs/acre	
Panicum virgatum	Switch Grass	2 lbs/acere	
Schizachyrium scoparium	Little Blue Stem	1.5 lbs/acre	
Lolium multiflorum	Annual Rye	200 lbs/acre	

basin bottom and side slopes.) Mulch with straw mulch at the rate of two (2) bales per 1,000 sq ft.

- Deciduous plants shall be planted between March 1 and May 15 and from October 1 until the prepared soil becomes frozen. Evergreen plants shall be planted between March 1 and June 1 and from August 15 and September 15.
- All plants except ground cover are to receive three (3) inches of shredded bark mulch. Ground cover areas are to receive two (2) inches of Canadian peat mulch. All mulch beds to have landscape fabric between mulch and planting soil. All trees to be located a minimum of ten (10) feet from public utilities.
- All single trunk, deciduous trees shall have a straight and a symmetrical crown with a central leader. One sided trees or those with thin or open crowns shall not be accepted.
- All evergreen trees shall be branched fully to the ground, symmetrical in shape and have not been sheared in the last three (3) growing seasons. Shade trees are to be a minimum of 15 feet on center. Evergreen trees are to be a
- 12 feet on center minimum. Shade trees in the conflicting land use buffer are to be 15 feet on center. 12 All compacted subgrade soils in proposed landscape areas shall be tilled to a minimum
- 12-inch depth prior to placement of topsoil, geotextile fabric, or other planting media as specified 13. Planting Soil: Existing, in-place or stockpiled topsoil. Supplement with imported topsoil
- as needed. Verify suitability of existing surface soil to produce viable planting soil. Remove stones, roots, plants, sod, clods, clay lumps, pockets of coarse sand, concrete slurry, concrete layers or chunks, cement, plaster, building debris, and other extraneous materials harmful to plant growth. Mix surface soil with the following soil amendments to produce planting soil:
- Ratio of Loose Compost to Topsoil by Volume: 1:4. b. Weight of Lime per 1000 sq. ft.: Amend with lime only on recommendation of soil
- test to adjust soil pH. Weight of sulfur or aluminum sulfate per 1,000 sq. ft.: amend with sulfur or
- aluminum sulfate only on recommendation of soil test to adjust soil pH. d. Volume of Sand: amend with sand only on recommendation of the Landscape Architect to adjust soil texture.
- e. Weight of Slow-release Fertilizer per 1,000 sq. ft.: amend with fertilizer only on recommendation of soil test to adjust soil fertility.

14. Snow cannot be pushed onto interior islands unless they are designated on the plan for snow storage. Bio-retention islands are also snow storage islands. 15. Shrubs and trees are to be a minimum of 5 feet from hydrants.



2250 Ann Arbor-Saline Road

Citizen Participation Meeting Report

Date: March 12, 2014 Time: 6:30pm

Location: Briarwood Holliday Inn Express 600 Briarwood Circle, Ann Arbor, MI

Presenters J Bradley Moore & Associates, Architects, Inc - Brad Moore Midwest Consulting, LLC - Scott Betzold

A Mailing list of approximately 200 names was supplied by the City Planning Department. Postcards were mailed to the addressees as require by city ordinance.

Approximately 30 attendees showed up (including Council persons Margie Teal & Jack Eaton) with about 20 singing attendance sheets (see attendance sheets appended hereto)

Presentation Started at about 6:40pm in order to leave additional travel time due to a snow storm earlier in the day.

After Mr.'s Moore & Betzold presented the drawings of the proposed development they fielded the questions below from the attendees and gave corresponding answers.

Q. Will Township codes or City codes govern the proposed development A. City

Q: Where are the proposed driveway access control gates?

A. At the rear entrance to the surface portion of the parking lot east of the building and also at the Ann Arbor - Saline Rd. entrance to the surface parking on the east side of the building.

Q: Could you move the western one closer to Lambert?

A: The Manufacturer suggests closer to building is better to prevent vandalism but we will consider alternate location closer to the public right of way on/of Lambeth. (WE SUBSEQUENTLY HAVE RELOCATED THE GATE AS REQUESTED)

Q: Is the plan to develop the retention basin in excess of what is required just for the new building proposed?

A: Yes, it will be about 3 times what the requirements would be just for the proposed building/development. This to help out with flooding problems in the area.

Q: One attendee Pointed out that there were/are storm water issues up stream and city outflow in storm sewer. Has that been considered?

A: The development team is working closely with the city to address all stormwater issues related to storm water flow both upstream and downstream from the proposed project. The large volume of the proposed detention basin will go a long way to helping remedy the current problems with stormwater.

Q: The property to the north does not work with storm water. Are you doing anything about that? A: We are working with the city to address stormwater issues in the area.

Q: Are they adjusting the pipe size on the Brookdale property to the north?

A: A Pipe restrictor in the Brookdale detention basin to the north was apparently never installed resulting in "gully-washes" and scouring of the drainage swale that cross our property and of course consequent problems downstream. It is our understanding that the outflow restrictor is now in place.

Q: Who screwed up in the first place?

A: We don't know.

Q: Little children are in the area and there is 45ft strip where flash flooding occurs there. If it starts to flash flood while children are playing how are you going to protect them or animals? Anything keeping them from washing away?

A: Now that the restrictor is in place upstream the intensity of storm water flow should decrease.

Q: Really concerned about safety. Lack of trees, asphalt etc. Is the designed basin enough to account for it all?

A. The basin is 3 times what is required for our project alone. City and County need to sign off on the design. The slopes on the sides of the detention basin are relatively shallow as called for in county and city guidelines.

Q: What about safety after the rain In the pond?

A: Only 4-5ft deep at the deepest . The slopes on the sides of the detention basin are relatively low/shallow as called for in county and city guidelines. it is not a permanent "pond" but rather a detention basin that will only fill during very heavy storm events and completely drain within 24 to 48 hours. For most of the time it will be a grassy lawn/meadow.

Q: There will be no safety fencing around the detention basin?

A: No, not as of now

Q: Are there already detention basins that are working?

A: Yes, Some in the area may have deficiencies that the city is addressing.

Q: Are there going to be plantings of trees?

A: Yes, there will be at least a double row of trees, both evergreen and deciduous around the detention basin and as otherwise required by the city ordinances.

Q: Are you going to keep the existing trees?

A: We are trying to preserve as many trees as possible. Over sizing the detention pond will require removal of some trees to aid in flooding control that would otherwise not need to be removed.

Q: How deep is the pond?

A: It will not be a "pond" except that it will detain water during very heavy rain events. it will be about 4-5 ft deep during a 100 year storm event. It will drain completely in 24 to 48 hours.

Q: At the Lambith side of the project it will be a 4 story building?

A: It will become 4 stories of exposed building wall only at the very north-west end of the building as the

grade falls away. This will allow access to the basement garage level. it is only 3 stories for most of the building. It is much the same as a one or two story home that has a walk-out basement except that it will be a 3 story residence with a walk-out basement level.

Q: You said the building height will be 45ft?

A: This is the Average building height as defined by the city ordinance.

Q: What is the city requirement for 2 driveway entrances? Nursing home doesn't have two. A: current life safety codes for a project this size call for two access points for emergency vehicles such as police, fire and EMTs. Brookdale assisted living next door has fewer residents and was built under older codes so we can't say what standards are or were appropriate for that project. We are complying with best practices in terms of access to the city roads for the safety of our residents.

Q: There's a stream that flows across the back of your property and you are going to put a road across it? A: it is not a stream it is a drainage swale. We are only proposing a private driveway over it and will comply with County & City ordinances with respect to storm water and such.

Q: Lambith was never meant to go through.

A: We are not extending Lambeth to Ann Arbor -Saline Rd. There ill be a private drive connecting our project to the public ROW on/of Lambeth. Traffic access control gates will be installed to restrict use of the private drive on-site to our residents. Not ne but two will be installed. There will not be cut-through traffic.

Q: Time line for construction?

A: Planning is 6-8 months in best case. Construction 15-18 months For the total project. Detention basin is constructed early in the process.

Q: When can they start working each day?

A: They can only work during the hours prescribe in the city ordinance.

Q: There Needs to be a barrier or something to prevent traffic right at the entrance to the private drive from Lambeth

A: We will consider moving the access control point to Lambeth as well as installing a sign that says something along the lines of "Private Drive - no access or through traffic".

Q: What about going through the other way?

A: There will be another Access control gate closer to Ann Arbor-Saline Rd. as well.

Q: You are also going to have to not let the residents allow non residents to use the private drive. A: We can put language into the condominium bylaws. Nobody who is a resident in our project wants unauthorized or unrestricted use of the private drive either.

Q: Will the tagged trees be saved?

A: Those tags are installed for recording purposes. Any trees removed will be available to be moved.

Q: How tall are the proposed new trees?

A: Conifer 5-7ft. Deciduous various calipers depending on species.

Q: Are all the Tagged trees are being cut?

A: Not all of them. The tags are just inventorying aids.

Q: We Planted some trees are that not tagged and we planted them past our property line with permission of the former owner. Can we have them tagged? A: Not tagged now and they are not included in the inventory so far.

Q: What are the setbacks?

A: As the project evolves the required setback under the city ordinance will be followed but the building will be at least 30 plus feet away from the property lines at closest approach.

Q: What about views into existing residences?

A: New building will be at least 30ft away from property with about 1:1 ratio to proposed building height. There will be trees planted along the property lines common to existing residences.

Q: Will traffic Getting out to Ann arbor saline road cause problems?

A: We have placed the entrance drive on Ann Arbor-Saline Rd. in the best possible location. It is unlikely that the project will generate enough traffic to require a full blown traffic study. City traffic personnel will review the proposal.

Q: People are going to cut through to avoid traffic especially on football days. It will become a short cut for everyone. Need to manage gate correctly.

A: There will not be 'cut-through' traffic due to access control gates.

Q: How often will water fill pond?

A: Graphic shows 100 year event. Depends on storm size and melt. Typically less than half the shown size would fill.

Q: Will it stay wet?

A: No. It will be planted with grass as a lawn.

Q: Who is going to maintain it and what about mosquitoes?

A: Dry basin most times not a 'pond' so as to prevent mosquitoes. City is going to take responsibility for long term maintenance since it will be a regional detention basin.

Q: Who will be Fixing the sidewalk along Ann arbor-Saline Rd.?A: It is in/on city property so we can't do anything about it.

Q: Projected sales value?

A: We are told Comparable Condominium Sale prices elsewhere in town are running at \$250-\$350 per sq.ft. Specific marketing prices have not been determined yet.

Q: Whose the builder?

A: Hasn't been selected yet.

Q: When will ground breaking happen?

A: Depends on timing of approvals.

Q: Who are the funders?

A: We are retained by the property owner. An individual owns the property.

Q: Any possibility the detention could be implemented sooner?

A: Depends on how quickly studies go, etc. but it is a possibility. The earliest would be fall of this year, we think.

Q: Retention pond costing village oaks residents money?

A: No idea at this point.

Q: How do we know that management company/developer is legit and that project is going to succeed? A: There aren't any specifics determined yet as to the management company. Market is improving so we expect a successful project. Site plan approval process is good for three years. They want to get moving soon with current housing momentum being what it is. It is in developer's best interest to sell units as fast as possible given current economic circumstances.

Q: How long will it take to complete?

A: Public utilities are already on-site so the Entire process should be about 15months for the exterior with unit interiors to be finished for some months afterward.

Q: What's air quality going to be?

A: There will be some dust as with all construction projects.

Q: Are utilities underground? A: yes.

Q: Where are gutters going to take water to?

A: They will be piped to the detention basin.

Q: How can we keep track of process?

A: City Planning Department website has email notification system you can sign up for. And Please feel free to contact us.

Formal Presentation Concluded @ 7:45pm

A subsequent meeting for three residents who were unable to make the CPM meeting was held at the offices of J Bradley Moore & Associates to explain the project. Additional people who could not attend either the CPM or the second meeting at the offices of J Bradley Moore & Associates submitted questions (via e-mail) of the same nature as those expressed at the CPM (chronicled herein) and were answered via e-mail along the same lines.

Name	Mailing Address 3180 BRASSON RD SALINE
NELL LINDEMANN	E-mail address
	2215 CHAUCER CT
CHARLES SCHELTEMA Judy Spang Scheltema	jsscheltegmail.com
+ Mary O	mung Q Kps. com
	495 Village Oaks Ct
John & Nancy Unlonen	487 VLUAGE OAKS OF, Ann Arbor MI 4
Contract of the second s	Nancy, Uklone NO Gmail, Com
$\Gamma \Gamma \Gamma \Gamma$	1606 Decken Dr 48103
Leok Letter	paton Razgoviola
Janifor Rannett	
DRT HEROLD & MAR VELLER	498 Village Oaks CT.
	is in the second second
Taula Uche	Ann Amber MIT 4810
	2013 MARCA UN
JOHN MICAROC	A ANN AREOY 48103
-1 -1 -1 -1 -1 -1	2011 MANYA DU
July baycer alum	Ann Arba MI 48103
NUTH KALPH VIYON	5 018h AV
	468 Uillaye Oaks Ct
Andres K. Calvachi	A2 42/03

					5018				
734-330-724a	734-662-6948	7346620742			734223-3709	734 369-2628	134) 662-7782	Phone # 734-429 7685	-

PROJECT 2850 ANN ARBOR SALINE

	Mailing Address
Name	E-mail address
to Acrof	476 Village Oaks Ct bennething a mail (am
Laura Scallion	466 Village Oaks Gt
Marzie (call	mfealle azgaviorg

							734-686-1559	734 - 604 - 1761	Phone #



