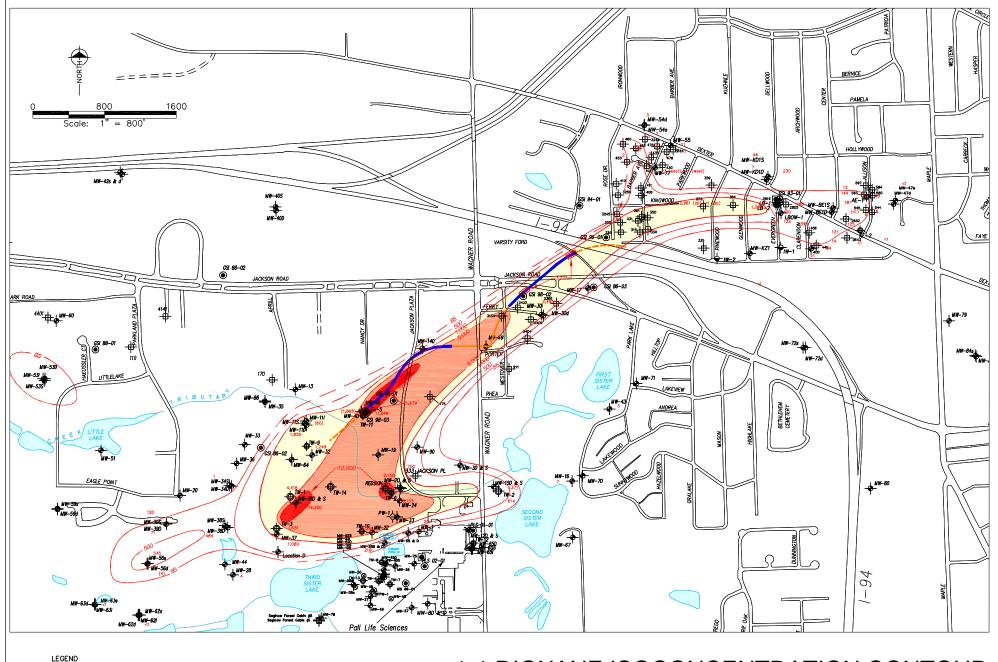


1,4-DIOXANE ISOCONCENTRATION CONTOUR TIME SERIES MAPS FOR FIVE YEAR PLAN

FEBRUARY - DECEMBER 2000

BASE MAP ADAPTED FROM MAPS PROIDED BY THE CITY OF ANN ARBOR AND SCIO TOWNSHIP GIS



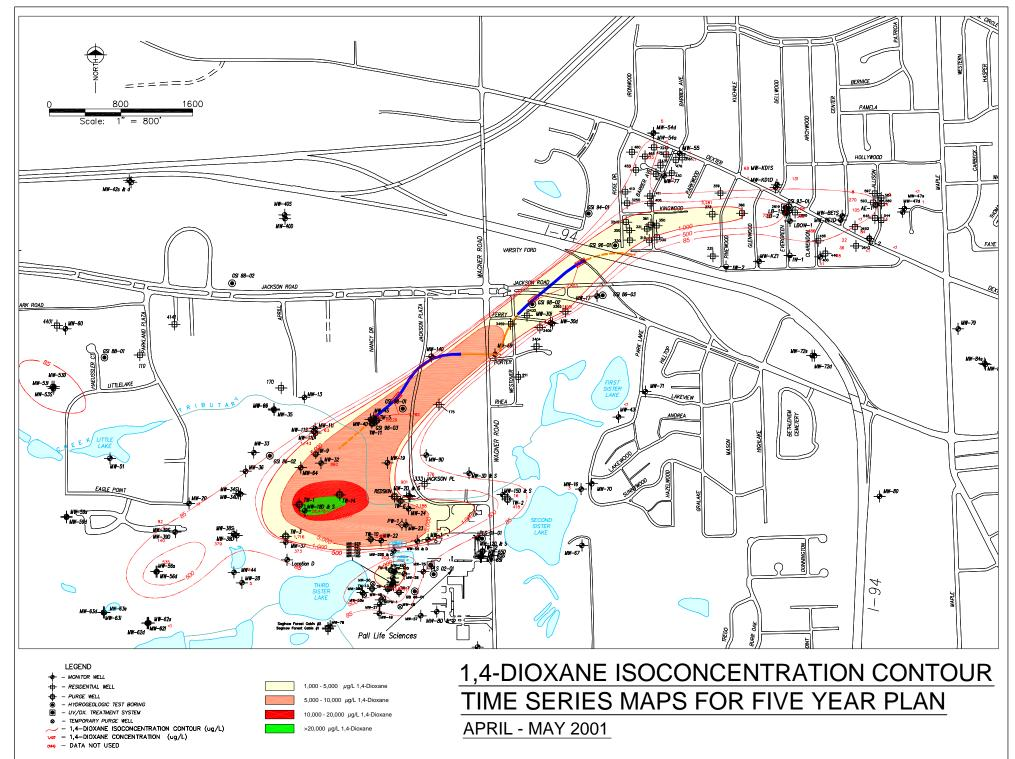


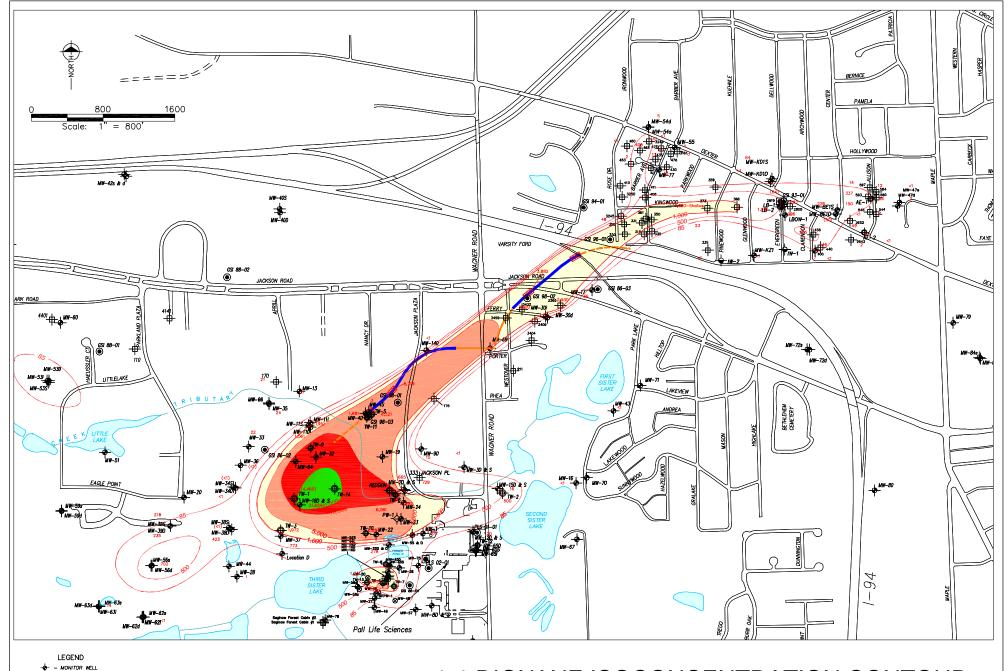
1,4-DIOXANE ISOCONCENTRATION CONTOUR TIME SERIES MAPS FOR FIVE YEAR PLAN

JANUARY - MARCH 2001

BASE MAP ADAPTED FROM MAPS PROIDED BY THE CITY OF ANN ARBOR AND SCIO TOWNSHIP GIS

(144) - DATA NOT USED







JULY - AUGUST 2001

1,000 - 5,000 µg/L 1,4-Dioxane

5,000 - 10,000 µg/L 1,4-Dioxane

10,000 - 20,000 µg/L 1,4-Dioxane

>20.000 µg/L 1.4-Dioxane

BASE MAP ADAPTED FROM MAPS PROIDED BY THE CITY OF ANN ARBOR AND SCIO TOWNSHIP GIS

1,4-DIOXANE ISOCONCENTRATION CONTOUR (ug/L)

RESIDENTIAL WELL

- DATA NOT USED

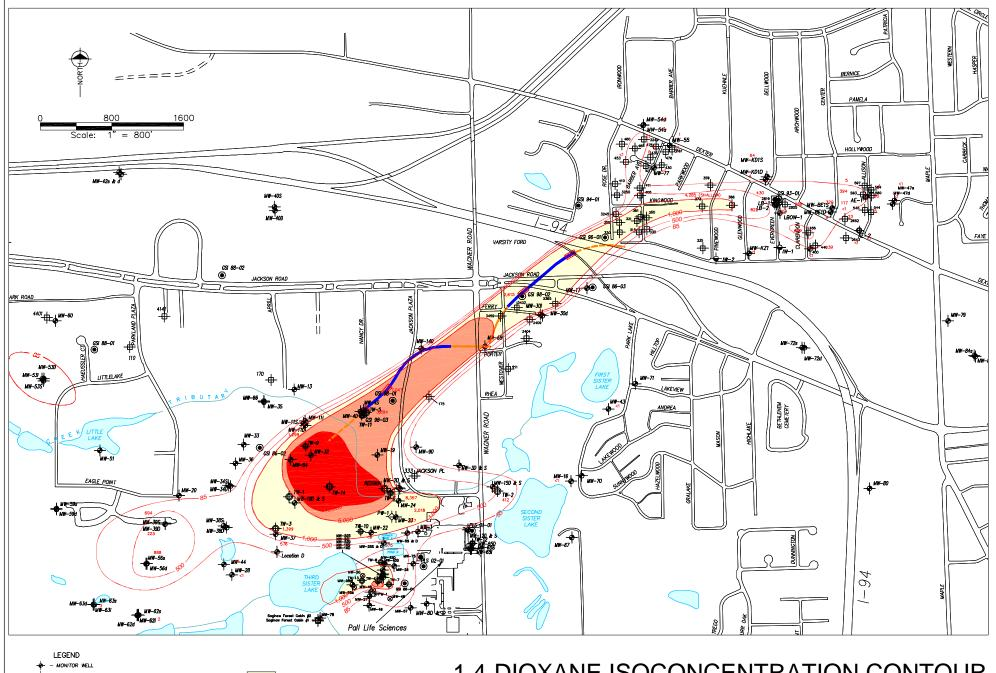
(184)


UV/OX. TREATMENT SYSTEM

1437 - 1,4-DIOXANE CONCENTRATION (ug/L)

TEMPORARY PURGE WELL

PURGE WELL HYDROGEOLOGIC TEST BORING





1,4-DIOXANE ISOCONCENTRATION CONTOUR TIME SERIES MAPS FOR FIVE YEAR PLAN

OCTOBER - NOVEMBER 2001

BASE MAP ADAPTED FROM MAPS PROIDED BY THE CITY OF ANN ARBOR AND SCIO TOWNSHIP GIS