INDEX OF SHEETS									
SHEET NO.	DESCRIPTION								
1	COVER								
2	SITE SHEET								
3	BOARDWALK PLAN								
4	BOARDWALK DETAILS								

# ANN ARBOR WASHTENAW COUNTY, MICHIGAN GEDDES LAKE BOARDWALK REPLACEMENT GEDDES LAKE CONDOMINIUM ASSOCIATION



 $\frac{\text{LOCATION MAP}}{\text{N.T.S.}}$ 

GENERAL PROVISIONS

THE IMPROVEMENTS COVERED BY THESE PLANS SHALL BE DONE IN ACCORDANCE WITH THE PROPOSAL AND ACCOMPANYING SPECIFICATIONS FOR THIS PROJECT INCLUDING THE 2020 MICHIGAN DEPARTMENT OF TRANSPORTATION STANDARD SPECIFICATIONS FOR CONSTRUCTION, 2011 MICHIGAN MANUAL OF UNIFORM TRAFFIC CONTROL DEVICES, AND THE MICHIGAN DEPARTMENT OF TRANSPORTATION LOCAL AGENCY PROGRAMS GUIDELINES FOR GEOMETRICS 2017 EDITION.

THE LOCATION OF ALL PUBLIC UTILITIES SHOWN ON THESE PLANS IS TAKEN FROM THE BEST AVAILABLE DATA. GEDDES LAKE CONDOMINIUM ASSOCIATION WILL NOT BE RESPONSIBLE FOR ANY OMISSION OR VARIATION FROM THE LOCATIONS SHOWN, PURSUANT TO ACTS 173 & 174 OF THE P.A. OF 2013, AS A CONDITION OF THIS CONTRACT, NOTICE SHALL BE GIVEN TO MISS DIG PRIOR TO UNDERGROUND WORK TO BE PERFORMED IN ACCORDANCE WITH THIS CONTRACT, PHONE (800) 482–7171 (OR 811). UTILITY SERVICE CONNECTIONS ARE NOT SHOWN ON THE PLANS AND ARE NOT THE RESPONSIBILITY OF GEDDES LAKE.

THE ELEVATIONS SHOWN ON THESE PLANS ARE BASED ON NAVD 1988 VERTICAL DATUM.


APPLICATION DATE	PERMITS	APPROVAL DATE			
	EGLE PERMIT				

PROJECT AREA

## <u>GEDDES LAKE</u> <u>CONDOMINIUM</u> <u>ASSOCIATION</u> 3000 LAKEHAVEN DRIVE ANN ARBOR, MI 48105 (734) 966-1234

STEVEN LESSENS PRESIDENT OF THE BOARD

### DAVID THRASHER PROPERTY AND PROJECT MANAGER



#### **GENERAL**

LIMITATIONS ON PRIVATE WORK: DURING CONSTRUCTION OPERATIONS, THE CONTRACTOR SHALL NOT PERFORM WORK BY PRIVATE AGREEMENT WITH PROPERTY OWNERS ADJACENT TO THE PROJECT, UNLESS GIVEN WRITTEN CONSENT OF THE PROPERTY MANAGER.

THE CONTRACTOR SHALL CONDUCT THEIR OPERATIONS IN SUCH A MANNER TO COMPLY WITH ALL FEDERAL, STATE, AND CITY CODES FOR NOISE LEVELS, VIBRATIONS, OR ANY OTHER RESTRICTIONS WHILE REMOVING PAVEMENT OR FOR ANY OTHER CONSTRUCTION OPERATIONS WITHIN THIS CONTRACT TO BE INCLUDED IN THE RESPECTIVE ITEM OF WORK.

WHEN THE CONTRACTOR FAILS TO PERFORM THE DUTIES AS CALLED FOR ON THESE PLANS AND IN THE CONTRACT, THE OWNER RESERVES THE RIGHT TO HIRE A NEW CONTRACTOR TO COMPLETE THE WORK IDENTIFIED IN THE CONTRACTOR ZOUMENTS WITH OR WITHOUT NOTIFICATION TO THE CONTRACTOR OR THE SUPERITY. THE CONTRACTOR WILL BE CHARGED ALL COSTS ASSOCIATED WITH COMPLETING THE CONTRACTED WORK.

THE CONTRACTOR AND/OR HIS SUBCONTRACTORS SHALL NOTIFY "MISS DIG" A MINIMUM OF 3 WORKING DAYS PRIOR TO THE BEGINNING OF CONSTRUCTION.

#### EXISTING UNDERGROUND PUBLIC UTILITIES

THE CONTRACTOR WILL BE RESPONSIBLE FOR ANY DAMAGE TO EXISTING UNITS AND UTILITIES DURING THE CONSTRUCTION OF THIS PROJECT.

#### <u>UTILITIES</u>

THE FOLLOWING UTILITY COMPANIES HAVE FACILITIES WITHIN THE PROJECT LIMITS AND MAY BE RELOCATING OR REPLACING FACILITIES, WHICH MAY OR MAY NOT BE SHOWN ON THE PLANS IN CONJUNCTION WITH THE PROPOSED ROADWORK. THE CONTRACTOR MAY BE REQUIRED TO COORDINATE HIS OPERATIONS WITH THESE AND/OR OTHER UTILITES AS DIRECTED BY THE PROPERTY MANAGER.

THE CONTRACTOR SHALL TAKE NECESSARY PRECAUTIONS TO PROTECT UTILITIES BY THE USE OF SHEETING OR OTHER METHODS AS APPROVED BY THE PROPERTY MANAGER.

ANY WORK TO THE EXISTING WATER OR SANITARY SYSTEM SHALL BE DONE ACCORDING TO CITY STANDARDS. THESE STANDARDS ARE AVAILABLE FOR REVIEW AT CITY OFFICES DURING NORMAL BUSINESS HOURS.

CITY OF ANN ARBOR — WATER & SEWER 2000 SOUTH INDUSTRIAL ANN ARBOR, MI 48104 PH: 734—794—6320

CITY OF ANN ARBOR SIGNS, SIGNALS, STREET LIGHTS 415 WEST WASHINGTON ANN ARBOR, MI 48104 PH: 734-794-6320

FOR ELECTRIC: DETROIT EDISON ONE ENERGY PLAZA, 518 SB DETROIT, MI 48226 PH: 313-235-5632 EMAIL: DESIG-MISSDIG@DTEENERGY.COM

FOR GAS: DTE GAS COMPANY 3150 E MICHIGAN AVENUE YPSILANT, MI 48197 ATTN: BARBARA SAUNDERS PH: 313-235-5111 EMAIL: SAUNDERSBODTENERGY.COM FOR TELEPHONE: AT&T 54 N MILL ST, 4th FLOOR PONTIAC, MI 48342 ATTN: LINDA DENNISUK PH: 248-456-8256

FOR CABLE TELEVISION: COMCAST CABLE 27800 FRANKLIN ROAD SOUTHFIELD, MI 48034 ATTN: CRAIG PUDAS PH: 248-359-6544

FOR PUBLIC TRANSPORTATION (BUS) AATA 2700 SOUTH INDUSTRIAL HIGHWAY ANN ARBOR, MI 48104 ATTN: CHRIS WHITE PH: 734-677-3922

#### CONSTRUCTION STAGING

THE CONTRACTOR SHALL PROVIDE AND MAINTAIN ANY ADDITIONAL SIGNS, BARRICADES, SNOW FENCE AND LIGHTS WITHIN THE PROJECT TO PROTECT THE WORK AREA.

THE CONTRACTOR SHALL BE RESPONSIBLE FOR COVERING AND UNCOVERING ALL CONSTRUCTION SIGNS AS NEEDED FOR THE PROPER MAINTENANCE OF TRAFFIC IN THE CONSTRUCTION AREA.

#### EARTHWORK & GRADING

THE CONTRACTOR SHALL DISPOSE OF ALL UNSUITABLE MATERIAL AT A SITE OUTSIDE OF THE PROJECT LIMITS, AS APPROVED BY THE PROPERTY MANAGER. NO SEPARATE PAYMENT WILL BE MADE FOR LOADING, HAULING, OR DISPOSING OF THE EXCAVATED UNSUITABLE MATERIALS, BUT SHALL BE INCLUDED IN THE COST OF PROJECT EARTHWORK.

ALL SOIL EROSION AND SEDIMENTATION CONTROLS SHALL BE IN ACCORDANCE WITH THE CITY OF ANN ARBOR STANDARDS AND THE 2020 MICHIGAN DEPARTMENT OF TRANSPORTATION STANDARD SPECIFICATIONS FOR HIGHWAY CONSTRUCTION. THE CONTRACTOR SHALL FOLLOW CITY RULES AND REGULATIONS FOR SOIL EROSION AND SEDIMENTATION CONTROL FOR ALL MATERIALS THAT ARE DISPOSED OF OFF THE PROJECT SITE.

ALL NATURAL SOIL LEFT IN PLACE, IN CUT SECTIONS, SHALL BE COMPACTED TO NOT LESS THAN 95 PERCENT OF MAXIMUM UNIT WEIGHT TO A MINIMUM DEPTH OF 12 INCHES.

THROUGHOUT THE PROJECT, NO UNDERCUTS OR TRENCHES WILL BE LEFT OPEN AND UNBACKFILLED DURING EACH NIGHT OR NON-WORKING HOURS.

SAWING FOR PAVEMENT REMOVAL SHALL BE INCIDENTAL TO PROJECT LIMITS.

ALL SLOPES SHALL BE FINISHED AS CLASS A SLOPES. BACKFILL BEHIND ALL PROPOSED CURB WITH SOUND EARTH FILL AS SPECIFIED ON THE PLANS OR AS DIRECTED BY THE PROPERTY MANAGER.

#### PAVING

ANY CONCRETE SIDEWALK THAT IS DAMAGED DURING CONSTRUCTION SHALL BE REMOVED FROM JOINT TO JOINT AND BE REPLACED WITH 5-FOOT FLACS OF CONCRETE. ALL REPLACED SIDEWALK SHALL BE IN ACCORDANCE WITH MODT AND ADA RAMP STANDARD DETAILS.

ANY RANDOM, IRREGULARLY CRACKED NEW CONCRETE CURB & GUTTER, CONCRETE PAVEMENT OR SIDEWALK THAT OCCURS BEFORE THE PAVEMENT IS OPENED TO PEDESTRIANS SHALL BE REMOVED AND REPLACED AT THE EXPENSE OF THE CONTRACTOR PRIOR TO OPENING THE PAVEMENT TO PEDESTRIANS.

#### PAVEMENT REMOVAL QUANTITIES

Pavement removal shall be at the discretion of the property manager. If in his/Her Judgement, areas of pavement may be left in place, or additional areas added, to provide the proper cross-section and base adjustments can be made in the quantities.

#### SURFACE RESTORATION

ALL AREAS DISTURBED BY THE CONTRACTOR AND/OR HIS SUBCONTRACTOR WITHIN THE PROJECT SHALL BE SODDED OR SEEDED AS SPECIFIED OR DIRECTED BY THE PROPERTY MANAGER. NO ADDITIONAL PAYMENT OR COMPENSATION WILL BE ALLOWED FOR THIS ACTIVITY.

#### REMOVALS

SIDEWALK REMOVAL LIMITS SHALL BE TO THE NEAREST PANEL. PARTIAL PANEL REMOVALS ARE NOT ACCEPTABLE.

CONTRACTOR IS RESPONSIBLE FOR VERIFICATION AND PROTECTION OF ALL FRANCHISE UTILITIES WITHIN THE PROPOSED WORK SITE. EXISTING ELECTRICAL LINES SHALL BE PROTECTED AND REMAIN IN SERVICE THROUGHOUT THE DURATION OF THE PROJECT.

#### MISCELLANEOUS

ALL AREAS DISTURBED BY THE CONTRACTOR AND/OR HIS SUBCONTRACTOR SHALL BE SEEDED AS SPECIFIED OR DIRECTED BY THE PROPERTY MANAGER. NO ADDITIONAL PAYMENT OR COMPENSATION WILL BE ALLOWED FOR THIS ACTIVITY. THE CONTRACTOR SHALL BE RESPONSIBLE FOR ANY DAMAGE TO THE PROPERTY BEYOND THE AREAS OF WORK, INCLUDING EXISTING FENCING, LAWN, TREES, SPRINKLER SYSTEMS AND SHRUBBERY.

THE CONTRACTOR SHALL RELOCATE DISTURBED ORNAMENTAL OBJECTS AS DIRECTED BY THE ENGINEER. NO ADDITIONAL PAYMENT OR COMPENSATION WILL BE ALLOWED FOR THIS ACTIVITY.

SPRINKLER SYSTEMS SHALL BE REPAIRED AS NECESSARY AND NOT COVERED WHEN PLACING TOPSOIL AND SEEDING.

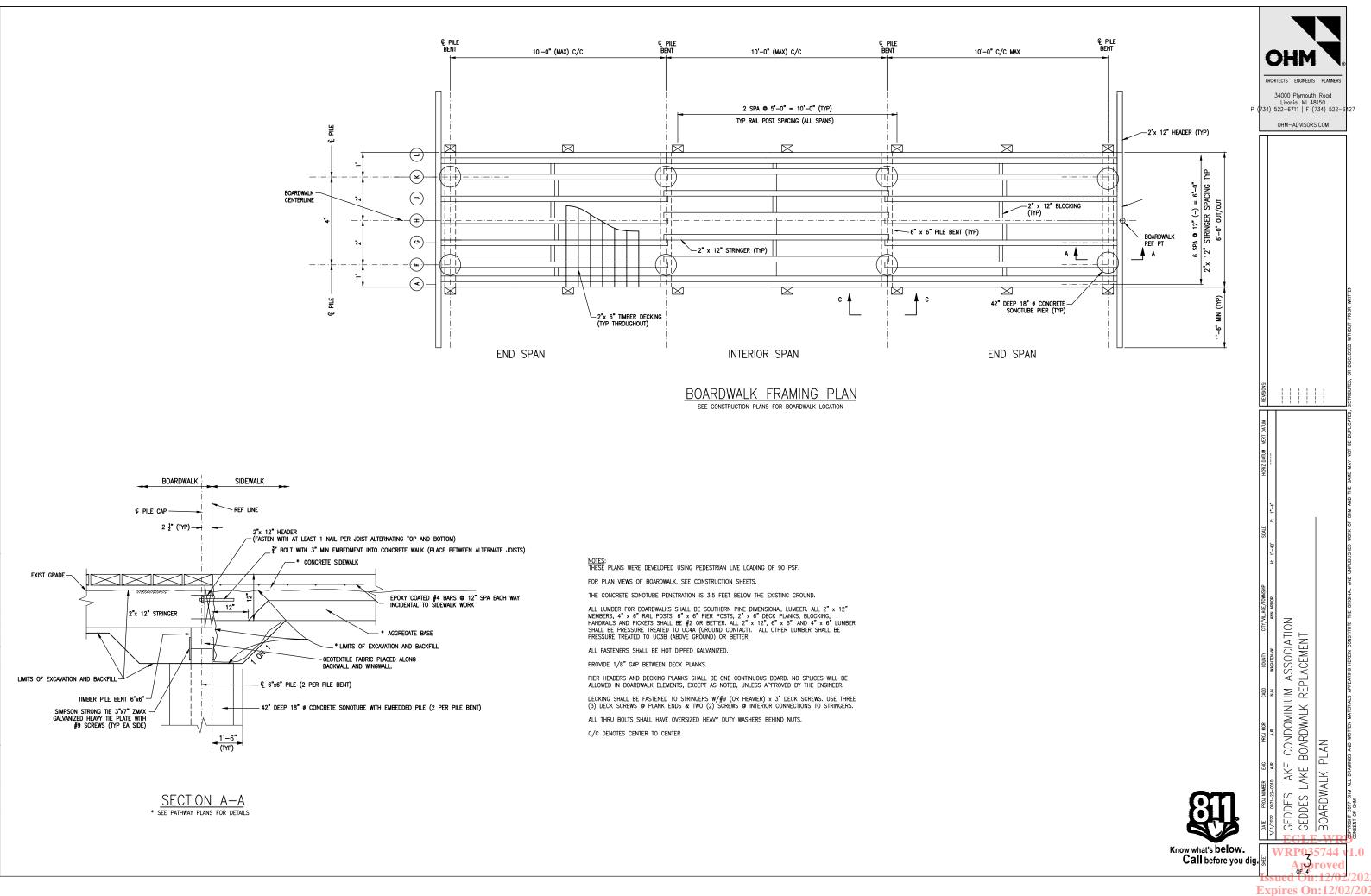


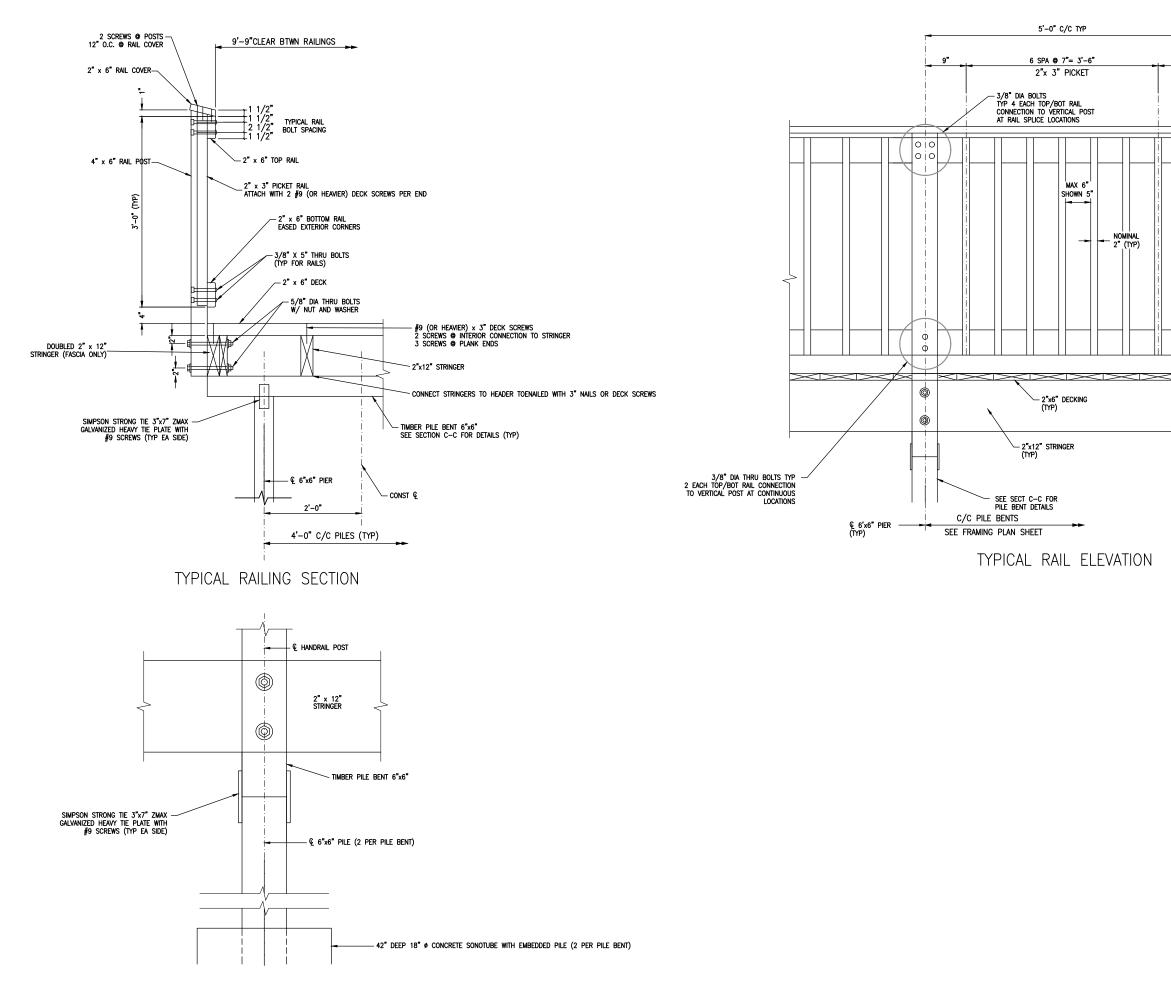


Р(	734	3	DI TECTS 34000 Liv 522– OHM	0 F oni 671	a, N 11	iou ¶ ₄ F	th 181 (7:	Roa 50 34)	522		\$27
	REVISIONS:										COPPRIENT 2017 OHM ALL DRAWINGS AND WRITTEN MATERIALS APPEARING HEREIN CONSTITUTE THE ORIGINAL AND UNPUBLICHED WORK OF OHM AND THE SAME MAY NOT BE DUPLICATED, DISTRBUTED, OR DISCLOSED WITHOUT PRIOR WRITTEN CONSENT OF OHM
	HORIZ DATUM VERT DATUM										E SAME MAY NOT BE DUPLICATED, C
	SCALE	H: 1"=40' V: 1"=4'									NPUBLISHED WORK OF OHM AND THE
	CITY/VILLAGE/TOWNSHIP	ANN ARBOR	TION		T	_					STITUTE THE ORIGINAL AND U
	COUNTY	WASHTENAW		SOUCIA	V CENEN!						ING HEREIN CON:
	CADD	NUN	VIIIV	NUM	וע מנסו						TERIALS APPEAR
	PROJ MGR	AJR			IVMUAV	אווע אער					and written ma
	DATE PROJ NUMBER ENG	3/11/2022 0071-22-0010 AJR		🗶 GEDDES LARE VUNDUMINIUM ASSUUATIUN	CENNES LAKE BOARDWALK REDLACEMENT			SITE SHEET	V	R	COPTRIGHT 2017 OHM ALL DRAWINGS
lig.	SHEET SHEET	V ssi kp	V] ne	R] A d es	P(	2 4	85 pr 1: n	74 0 12 :1	44 ve 2/ 2/	d )2 0	1.0 /2022 2/2027



Know what's below. Call before you dig





9°		3	он тестя 34000 Livor 222-6 ОНМ-	Ply nia, 711	MI -   F	th Ro 48150 (734	LANNERS Dad ) ) 522-	
	REVISIONS:							OHM AND THE SAME MAY NOT BE DUPLICATED, DISTRIBUTED, OR DISOLOSED WITHOUT PROR WRITTEN
	HORIZ DATUM VERT DATUM			1				D THE SAME MAY NOT BE DUPLICATED, DIS
	SCALE SCALE	H: 1"=40' V: 1"=4'						Ъ
	CITY/VILLAGE/TOWNSHIP	V ANN ARBOR	NUTION		ENI			CONSTITUTE THE ORIGINAL
	CADD COUNTY	NJN WASHTENAW	NIUM ASSOC		K KEPLACEM			ERIALS APPEARING HEREIN
	ENG PROJ MGR	AJR AJR	GEDDES LAKE CONDOMINIUM ASSOCIATION		GEDDES LAKE BUARDWALK REPLACEMENI	. DETAIL C		RAWINGS AND WRITTEN MAT
	DATE PROJ NUMBER	3/11/2022 0071-22-0010 AJR	GFDDFS I AK		GEDDES LAK	BOADDWALK DETAILS		CONSENT OF OHM ALL DRAWINGS AND WRITTEN MATERIALS APPEARING HEREIN CONSTITUTE THE ORIGINAL AND UNPUBLISHED WORK
	SHEET	N	E WR ued		Л	E- 357 pro 1:1 n:	ovec 2/0	v1.0 1 2/202 )2/20